**BUS MAINTENANCE & STORAGE FACILITY** 

Appendix F
Physical
Environment

Part 2


January 3, 2020

Prepared for



Prepared by





# Appendix A

**SITE PHOTOGRAPHS** 

# Appendix A - Site Photographs Future HSR Storage and Maintenance Facility, Hamilton, Ontario



Photo 1 – View looking northwest at the salt storage structure and brine tanks located on-site in the fleet yard at 330 Wentworth St N.



Photo 4 – View of the containers stored on-Site in the north portion of the fleet yard at 330 Wentworth St N.



Photo 2 – View looking northwest at the northwest corner of the fleet yard at 330 Wentworth St N.



Photo 5 – View looking east at the bays used for waste storage and transfer in the northeast of the fleet yard at 330 Wentworth St N.



Photo 3 – View looking east across the fleet yard at 330 Wentworth St N. The Hamilton Specialty Bar steel plant is visible in the background (off-Site).



Photo 6 – View looking south at monitoring well BH32, which was installed on the east edge of the Site in 1996 for GSW Heating Products Company. On March 6, 2017, 0.86 m of LNAPL was measured in this well.

#### Appendix A - Site Photographs Future HSR Storage and Maintenance Facility, Hamilton, Ontario



Photo 7 – View looking east across the south edge of the Site. The three manhole covers for the oil-water separator are visible in the grass area.



Photo 10 – View of the fuel storage tanks located off-Site to the southwest on the 330 Wentworth St N property.



Photo 8 – View looking east across the south parking lot at 330 Wentworth St  $\rm N.$ 



Photo 11 - View looking south across the Site from the north end of 80 Brant St.



Photo 9 – View looking northeast at the Hamilton Specialty Bar steel plant, located on the adjacent property to the east.



Photo 12 – View looking southwest along the northwest edge of 80 Brant St. The Hotz Environmental Services paint recycling facility is visible on the adjacent property.

# Appendix A - Site Photographs Future HSR Storage and Maintenance Facility, Hamilton, Ontario



Photo 13 – View looking east across the Site from 80 Brant St. The Hamilton Specialty Bar steel plant and electrical transformer substation are visible on the adjacent property.



Photo 16 – View looking east at debris strewn across the on-Site railway tracks to the north of the 2 Hillyard St property.



Photo 14 – View looking northeast towards the north end of the Site at 80 Brant St.



Photo 17 – View looking east along the on-Site railway tracks towards the bridge cross Birch Ave.



Photo 15 – View looking southwest at the location of the former on-site AST at 80 Brant St.



Photo 18 – View looking west along the south side of the Site on the 2 Hillyard St property.



Photo 19 – View looking north along the east side of the 2 Hillyard St property.



Photo 22 - View of the interior of the 2 Hillyard St building, now used for storage and workshop space by Duke Electric Ltd.



Photo 20 – View looking west across the north side of the 2 Hillyard St property.



Photo 23 – View of two cut-off metal pipes protruding from the concrete on the south side of the 2 Hillyard St building. The pipes are presumed to be from the former Niagara Paint & Chemical Company's solvent dispensing lines, which ran from the USTs in the north yard into the mixing room.



Photo 21 – View of the interior of the warehouse building located on the east side of the 2 Hillyard St property. The transformer stored in the warehouse are reportedly dry.



Photo 24 – View of the former paint mixing room inside the 2 Hillyard St building. Staining was observed on the concrete floor where the former solvent tanks would have been located.

# Appendix B

**ERIS REPORT** 



# DATABASE REPORT

**Project Property:** Future HSR Storage & Maintenance

Facility

2 Hillyard St.

Hamilton ON

**Project No:** 161-17781-00

Report Type: Quote - Custom-Build Your Own Report

Order No: 20161213053

Requested by: WSP Canada Inc.

Date Completed: December 23, 2016

Environmental Risk Information Services

A division of Glacier Media Inc.

P: 1.866.517.5204 E: info@erisinfo.com

www.erisinfo.com

#### **Table of Contents**

Table of Contents	2
Executive Summary	
Executive Summary: Report Summary	
Executive Summary: Site Report Summary - Project Property	6
Executive Summary: Site Report Summary - Surrounding Properties	8
Executive Summary: Summary By Data Source	
Map	60
Aerial	
Topographic Map	62
Detail Report	63
Unplottable Summary	354
Unplottable Report	361
Appendix: Database Descriptions	409
Definitions	417

#### Notice: IMPORTANT LIMITATIONS and YOUR LIABILITY

Reliance on information in Report: This report DOES NOT replace a full Phase I Environmental Site Assessment but is solely intended to be used as a database review of environmental records.

License for use of information in Report: No page of this report can be used without this cover page, this notice and the project property identifier. The information in Report(s) may not be modified or re-sold.

Your Liability for misuse: Using this Service and/or its reports in a manner contrary to this Notice or your agreement will be in breach of copyright and contract and ERIS may obtain damages for such mis-use, including damages caused to third parties, and gives ERIS the right to terminate your account, rescind your license to any previous reports and to bar you from future use of the Service.

No warranty of Accuracy or Liability for ERIS: The information contained in this report has been produced by EcoLog Environmental Risk Information Services Ltd ("ERIS") using various sources of information, including information provided by Federal and Provincial government departments. The report applies only to the address and up to the date specified on the cover of this report, and any alterations or deviation from this description will require a new report. This report and the data contained herein does not purport to be and does not constitute a guarantee of the accuracy of the information contained herein and does not constitute a legal opinion nor medical advice. Although ERIS has endeavored to present you with information that is accurate, ERIS disclaims, any and all liability for any errors, omissions, or inaccuracies in such information and data, whether attributable to inadvertence, negligence or otherwise, and for any consequences arising therefrom. Liability on the part of ERIS is limited to the monetary value paid for this report.

**Trademark and Copyright:** You may not use the ERIS trademarks or attribute any work to ERIS other than as outlined above. This Service and Report(s) are protected by copyright owned by EcoLog ERIS Ltd. Copyright in data used in the Service or Report(s) (the "Data") is owned by ERIS or its licensors. The Service, Report(s) and Data may not be copied or reproduced in whole or in any substantial part without prior written consent of ERIS.

### **Executive Summary**

#### **Property Information:**

Project Property: Future HSR Storage & Maintenance Facility

2 Hillyard St. Hamilton ON

**Project No:** 161-17781-00

Order Information:

Order No: 20161213053

Date Requested: December 13, 2016

Requested by: WSP Canada Inc.

Report Type: Quote - Custom-Build Your Own Report

Additional Products:

City Directory Search Subject Site plus 250m Radius

Insurance ProductsSite Specific PlansInsurance ProductsFire Insurance MapsInsurance ProductsInspection Reports

Insurance Products Fire Insurance Maps/Inspection Reports/Site Specific Plans

Topographic Map ANSI Map & Ontario Base Map (OBM)

# Executive Summary: Report Summary

Database	Name	Searched	Project Property	Boundary to 0.25km	Total
AAGR	Abandoned Aggregate Inventory	Υ	0	0	0
AGR	Aggregate Inventory	Υ	0	0	0
AMIS	Abandoned Mine Information System	Υ	0	0	0
ANDR	Anderson's Waste Disposal Sites	Υ	1	1	2
AUWR	Automobile Wrecking & Supplies	Υ	2	4	6
BORE	Borehole	Υ	3	19	22
CA	Certificates of Approval	Υ	1	23	24
CFOT	Commercial Fuel Oil Tanks	Υ	0	0	0
CHEM	Chemical Register	Υ	0	0	0
CNG	Compressed Natural Gas Stations	Υ	0	0	0
COAL	Inventory of Coal Gasification Plants and Coal Tar Sites	Υ	0	1	1
CONV	Compliance and Convictions	Υ	0	0	0
CPU	Certificates of Property Use	Υ	0	0	0
DRL	Drill Hole Database	Υ	0	0	0
EASR	Environmental Activity and Sector Registry	Υ	0	1	1
EBR	Environmental Registry	Υ	2	21	23
ECA	Environmental Compliance Approval	Υ	0	4	4
EEM	Environmental Effects Monitoring	Υ	0	0	0
EHS	ERIS Historical Searches	Υ	0	16	16
EIIS	Environmental Issues Inventory System	Υ	0	0	0
EMHE	Emergency Management Historical Event	Υ	0	0	0
EXP	List of TSSA Expired Facilities	Υ	0	11	11
FCON	Federal Convictions	Υ	0	0	0
FCS	Contaminated Sites on Federal Land	Υ	0	0	0
FOFT	Fisheries & Oceans Fuel Tanks	Υ	0	0	0
FST	Fuel Storage Tank	Υ	0	4	4
FSTH	Fuel Storage Tank - Historic	Y	0	8	8
GEN	Ontario Regulation 347 Waste Generators Summary	Y	12	183	195
GHG	Greenhouse Gas Emissions from Large Facilities	Y	0	0	0
HINC	TSSA Historic Incidents	Υ	0	0	0
IAFT	Indian & Northern Affairs Fuel Tanks	Υ	0	0	0
INC	TSSA Incidents	Y	1	1	2
LIMO	Landfill Inventory Management Ontario	Y	0	0	0
MINE	Canadian Mine Locations	Y	0	0	0
MNR	Mineral Occurrences	Y	0	0	0
NATE	National Analysis of Trends in Emergencies System (NATES)	Υ	0	0	0

Database	Name	Searched	Project Property	Boundary to 0.25km	Total
NCPL	Non-Compliance Reports	Υ	0	0	0
NDFT	National Defense & Canadian Forces Fuel Tanks	Υ	0	0	0
NDSP	National Defense & Canadian Forces Spills	Υ	0	0	0
NDWD	National Defence & Canadian Forces Waste Disposal	Υ	0	0	0
NEBW	Sites National Energy Board Wells	Υ	0	0	0
NEES	National Environmental Emergencies System (NEES)	Υ	0	0	0
NPCB	National PCB Inventory	Υ	3	16	19
NPRI	National Pollutant Release Inventory	Υ	0	62	62
OGW	Oil and Gas Wells	Υ	0	0	0
OOGW	Ontario Oil and Gas Wells	Υ	0	0	0
OPCB	Inventory of PCB Storage Sites	Υ	0	14	14
ORD	Orders	Υ	0	2	2
PAP	Canadian Pulp and Paper	Υ	0	0	0
PCFT	Parks Canada Fuel Storage Tanks	Υ	0	0	0
PES	Pesticide Register	Υ	0	2	2
PINC	TSSA Pipeline Incidents	Υ	0	1	1
PRT	Private and Retail Fuel Storage Tanks	Υ	0	6	6
PTTW	Permit to Take Water	Υ	0	0	0
REC	Ontario Regulation 347 Waste Receivers Summary	Υ	0	23	23
RSC	Record of Site Condition	Y	0	1	1
RST	Retail Fuel Storage Tanks	Υ	0	1	1
SCT	Scott's Manufacturing Directory	Υ	2	52	54
SPL	Ontario Spills	Υ	0	29	29
SRDS	Wastewater Discharger Registration Database	Y	0	0	0
TANK	Anderson's Storage Tanks	Y	0	0	0
TCFT	Transport Canada Fuel Storage Tanks	Y	0	0	0
VAR	TSSA Variances for Abandonment of Underground Storage Tanks	Υ	0	1	1
WDS	Waste Disposal Sites - MOE CA Inventory	Y	0	13	13
WDSH	Waste Disposal Sites - MOE 1991 Historical Approval Inventory	Y	0	1	1
WWIS	Water Well Information System	Υ	2	20	22
		Total:	29	541	570

# Executive Summary: Site Report Summary - Project Property

Map Key	DB	Company/Site Name	Address	Dir/Dist (m)	Elev diff (m)	Page Number
1	WWIS		lot 9 con 1 HAMILTON ON	-/0.0	0.00	<u>63</u>
<u>2</u>	ANDR	East End Dump	Hamilton ON L8H	-/0.0	0.00	<u>64</u>
<u>3</u>	CA		2 Hillyard Street Hamilton ON L8L 8J9	-/0.0	0.00	<u>66</u>
<u>3</u>	EBR	Welco Castings (1993) Inc	2 Hillyard Street HAMILTON ON L8L 8J9	-/0.0	0.00	<u>66</u>
<u>3</u>	GEN	Duke Electric Ltd	2 Hillyard Street Hamilton ON L8L 7W7	-/0.0	0.00	<u>66</u>
<u>3</u>	GEN	NIAGARA PAINT & CHEMICAL COMPNAY LIMITED	2 HILLYARD STREET HAMILTON ON L8L 8J9	-/0.0	0.00	66
<u>3</u>	GEN	1521020 ONTARIO INC	2 HILLLYARD STREET HAMILTON ON L8L8J9	-/0.0	0.00	<u>67</u>
<u>3</u>	GEN	Duke Electric Ltd	2 Hillyard Street Hamilton ON L8L 7W7	-/0.0	0.00	<u>67</u>
<u>3</u>	GEN	Duke Electric Ltd	2 Hillyard Street Hamilton ON L8L 7W7	-/0.0	0.00	<u>67</u>
<u>3</u>	GEN	NIAGARA PAINT & CHEMICAL CO LTD 28-008	2 HILLYARD ST P.O. BOX 402, STATION "B" HAMILTON ON L8L 8J9	-/0.0	0.00	<u>67</u>
<u>3</u>	GEN	NIAGARA PAINT & CHEMICAL CO LTD	2 HILLYARD ST P.O. BOX 402, STATION "B" HAMILTON ON L8L 8J9	-/0.0	0.00	68
<u>3</u>	GEN	1521020 ONTARIO INC	2 HILLLYARD STREET HAMILTON ON L8L8J9	-/0.0	0.00	<u>68</u>
<u>3</u>	GEN	Duke Electric Ltd	2 Hillyard Street Hamilton ON L8L 7W7	-/0.0	0.00	<u>68</u>
<u>3</u>	GEN	Duke Electric Ltd	2 Hillyard Street Hamilton ON	-/0.0	0.00	<u>69</u>
<u>3</u>	NPCB	NIAGARA PAINT & CHEMICAL	BOX 402, STN. B; 2 HILLYARD STREET HAMILTON ON L8L 8J9	-/0.0	0.00	<u>69</u>
<u>3</u>	NPCB	NIAGARA PAINT & CHEMICAL	2 HILLYARD STREET BOX 402 STN. B Hamilton ON L8L 8J9	-/0.0	0.00	<u>69</u>

Map Key	DB	Company/Site Name	Address	Dir/Dist (m)	Elev diff (m)	Page Number
<u>3</u>	NPCB	NIAGARA PAINT & CHEMICAL	BOX 402. STN. B 2 HILL YARD STREET HAMILTON ON L8L 8J9	-/0.0	0.00	<u>70</u>
<u>3</u>	SCT	WELCO CASTINGS (1993) INC.	2 Hillyard St Hamilton ON L8L 8J9	-/0.0	0.00	<u>70</u>
<u>3</u>	SCT	NIAGARA PAINT INC.	2 HILLYARD ST HAMILTON ON L8L 8J9	-/0.0	0.00	<u>71</u>
4	BORE		ON	-/0.0	0.00	<u>71</u>
<u>5</u>	WWIS		ON	-/0.0	0.00	<u>71</u>
<u>6</u>	AUWR	BRANT HILL RECYCLING	80 BRANT ST HAMILTON ON L8L4C8	-/0.0	0.00	<u>72</u>
<u>6</u>	AUWR	BRANT HILL RECYCLING	80 BRANT ST HAMILTON ON L8L 4C8	-/0.0	0.00	72
<u>6</u>	EBR	ZBX Hamilton Inc. and Dreher Investments (Hamilton I), Inc.	80 Brant St Hamilton ON L8L 4C8	-/0.0	0.00	<u>72</u>
<u>6</u>	GEN	LAX IRON & STEEL LIMITED 24-244	80 BRANT STREET HAMILTON ON L8L 4C8	-/0.0	0.00	<u>72</u>
<u>6</u>	GEN	LAX IRON & STEEL LIMITED	80 BRANT STREET HAMILTON ON L8L 4C8	-/0.0	0.00	<u>73</u>
<u>6</u>	INC		80 BRANT STREET, HAMILTON ON	-/0.0	0.00	<u>73</u>
7	BORE		ON	-/0.0	0.00	74
<u>8</u>	BORE		ON	-/0.0	0.00	<u>74</u>

# Executive Summary: Site Report Summary - Surrounding Properties

Map Key	DB	Company/Site Name	Address	Dir/Dist (m)	Elev Diff (m)	Page Number
<u>9</u>	WWIS		Hamilton ON	NNW/3.1	0.00	<u>75</u>
10	WWIS		Hamilton ON	N/4.0	0.00	<u>77</u>
<u>11</u>	BORE		ON	ENE/4.6	0.00	<u>79</u>
12	BORE		ON	WSW/4.7	0.00	<u>79</u>
<u>13</u>	BORE		ON	NE/5.3	0.00	<u>80</u>
14	EBR	Hotz Environmental Services Inc.	6 Hillyard Street Hamilton ON	WNW/8.4	0.00	<u>80</u>
<u>14</u>	GEN	Hotz Environmental Services Inc.	6 Hillyard Street Hamilton ON	WNW/8.4	0.00	<u>81</u>
14	GEN	Envirosystems Incorporated	6 Hillyard Street Hamilton ON L8L 6D4	WNW/8.4	0.00	<u>81</u>
<u>14</u>	GEN	Hotz Environmental Services Inc.	6 Hillyard Street Hamilton ON	WNW/8.4	0.00	<u>82</u>
14	GEN	Hotz Environmental Services Inc.	6 Hillyard Street Hamilton ON	WNW/8.4	0.00	<u>82</u>
<u>14</u>	REC	HOTZ ENVIRONMENTAL SERVICES INC.	6 HILLYARD STREET HAMILTON ON	WNW/8.4	0.00	<u>83</u>
14	REC	HOTZ ENVIRONMENTAL SERVICES INC.	6 HILLYARD STREET HAMILTON ON	WNW/8.4	0.00	<u>83</u>
<u>14</u>	REC	HOTZ ENVIRONMENTAL SERVICES INC.	6 HILLYARD STREET HAMILTON ON	WNW/8.4	0.00	<u>83</u>
<u>14</u>	SPL	Hotz Environmental Services Inc.	6 Hillyard St Hamilton ON	WNW/8.4	0.00	83
<u>14</u>	WDS	Hotz Environmental Services Inc.	6 Hillyard St Hamilton ON	WNW/8.4	0.00	<u>84</u>
<u>14</u>	WDS	Hotz Environmental Services Inc.	6 Hillyard St Hamilton City ON L8L 4C8	WNW/8.4	0.00	84
<u>15</u>	BORE		ON	NE/11.7	0.00	<u>85</u>
<u>16</u>	EBR	Plaza Integrated Environments Ltd.	3 Hillyard Street Hamilton ON L8L 6A9	W/14.4	0.00	<u>86</u>
<u>16</u>	EBR	Plaza Integrated Environmental Ltd	3 Hillyard St City of Hamilton ON L8L 6A9	W/14.4	0.00	<u>86</u>
<u>16</u>	EHS		3 Hillyard St Hamilton ON L8L6A9	W/14.4	0.00	<u>86</u>
<u>16</u>	FSTH	BOILER & PUMP MARINA WORKS LTD	3 HILLYARD ST HAMILTON ON L8L 6A9	W/14.4	0.00	<u>86</u>
<u>16</u>	FSTH	BOILER & PUMP MARINA WORKS LTD	3 HILLYARD ST HAMILTON ON L8L 6A9	W/14.4	0.00	<u>87</u>
<u>16</u>	GEN	Plaza Integrated Environments Ltd.	3 Hillyard Street Hamilton ON L8L 6A9	W/14.4	0.00	<u>87</u>

Map Key	DB	Company/Site Name	Address	Dir/Dist (m)	Elev Diff (m)	Page Number
16	GEN	Plaza Integrated Indusdtries Ltd.	3 Hillyard Street Hamilton ON L8L 6A9	W/14.4	0.00	<u>87</u>
<u>16</u>	PRT	BOILER & PUMP MARINA WORKS LTD	3 HILLYARD ST HAMILTON ON L8L 6A9	W/14.4	0.00	<u>88</u>
<u>16</u>	SCT	T M Steel Fabrication	3 Hillyard St Hamilton ON L8L 6A9	W/14.4	0.00	<u>88</u>
<u>16</u>	WDS		3 Hillyard Street Hamilton ON L8L 6A9	W/14.4	0.00	88
<u>16</u>	WDS		3 HILLYARD ST., HAMILTON BARTON ON	W/14.4	0.00	<u>89</u>
<u>17</u>	WWIS		HAMILTON ON	W/15.2	0.00	<u>89</u>
<u>18</u>	CA	T M Steel Fabrication & Installations Inc.	3 1/2 Hillyard St Hamilton ON L8L 6A9	WNW/16.5	0.00	<u>92</u>
<u>19</u>	CA	PHILIP ENTERPRISES INC.	77 & 171 BRANT ST., YARD II HAMILTON CITY ON	NE/17.9	-0.55	92
20	EHS		1 Hillyard Street Hamilton ON L8L 6A9	WSW/19.8	0.00	92
<u>21</u>	GEN	GSW HEATING PRODUCTS CO., A DIVISION OF	281 BIRCH AVENUE HAMILTON ON	SE/22.4	0.00	93
21	GEN	GSW HEATING PRODUCTS CO. 17-094	DIVISION OF GSW INC. 281 BIRCH AVENUE	SE/22.4	0.00	93
21	GEN	GSW BUILDING PRODUCTS CO.	HAMILTON ON L8L 7X6 DIVISION OF GSW INC. 281 BIRCH AVENUE	SE/22.4	0.00	<u>94</u>
21	GEN	GSW HEATING PRODUCTS CO.	HAMILTON ON L8L 7X6 281 BIRCH AVENUE HAMILTON ON L8L 7X6	SE/22.4	0.00	<u>94</u>
<u>21</u>	GEN	GSW HEATING PRODUCTS CO.	DIVISION OF GSW INC. 281 BIRCH AVENUE	SE/22.4	0.00	94
<u>21</u>	NPCB	GSW HEATING PRODUCTS DIVISION	HAMILTON ON L8L 7X6 PO BOX 526 STN. B 281 BIRCH AVE. HAMILTON ON L8L 7X6	SE/22.4	0.00	<u>95</u>
21	NPCB	GSW HEATING PRODUCTS DIVISION	281 BIRCH AVE. P. O. BOX 526 STN. B Hamilton ON	SE/22.4	0.00	<u>95</u>
21	NPCB	GSW HEATING PRODUCTS DIVISION	P.O. BOX 526 STN. B; 281 BIRCH AVE. P.O. BOX 526 STATION B; 281 BIRCH AVE.	SE/22.4	0.00	<u>95</u>
21	NPCB	GSW HEATING PRODUCTS DIVISION	HAMILTON ON L8L 7X6 281 BIRCH AVE.; BOX 526, STN. B HAMILTON ON L8L 7X6	SE/22.4	0.00	<u>96</u>
<u>21</u>	SCT	GSW INC GSW HEATING PRODS CO.	281 BIRCH AVE HAMILTON ON L8L 7X6	SE/22.4	0.00	<u>96</u>
21	SPL	GSW HEATING PRODUCTS COMPANY	281 BIRCH AVENUE HAMILTON PLANT 281 BIRCH AVENUE HAMILTON CITY ON	SE/22.4	0.00	96
22	BORE		ON	SW/25.3	0.00	97
23	GEN	GEORGE F. PETTINOS (CANADA) LTD.	70 BRANT STREET HAMILTON ON L8L 4C8	N/25.6	0.00	<u>97</u>
<u>23</u>	SCT	PECAL (AN AFFILIATE OF U.S. SI	70 BRANT ST HAMILTON ON L8L 4C8	N/25.6	0.00	98
23	SCT	BEI/PECAL	70 Brant St Hamilton ON L8L 4C8	N/25.6	0.00	98
<u>23</u>	SCT	GEORGE F. PETTINOS CANADA LTD	70 BRANT ST HAMILTON ON L8L 4C8	N/25.6	0.00	<u>98</u>

Map Key	DB	Company/Site Name	Address	Dir/Dist (m)	Elev Diff (m)	Page Number
23	SCT	BEI Pecal - An Affiliate of U.S. Silica Company	70 Brant St Hamilton ON L8L 4C8	N/25.6	0.00	98
<u>24</u>	BORE		ON	NNE/27.1	0.00	<u>99</u>
<u>25</u>	WWIS		ON	SSE/29.4	0.00	<u>99</u>
<u>26</u>	INC		5 Hillyard Street, Hamilton ON	WNW/31.2	0.00	100
<u>27</u>	SPL	PSC Industrial Services Canada Inc.	CORNER OF BIRCH STREET AND BRANT STREET, HAMILTON <unofficial></unofficial>	ENE/34.7	0.00	100
<u>28</u>	EASR	886482 ONTARIO INC.	Hamilton ON 5 HILLYARD ST HAMILTON ON L8L 6A9	WNW/37.6	0.00	<u>101</u>
28	EHS		5 Hillyard Street Hamilton ON L8L 6A9	WNW/37.6	0.00	101
<u>28</u>	SCT	T M Steel Fabrication	3-5 Hillyard St Hamilton ON L8L 6A9	WNW/37.6	0.00	101
28	SCT	T M Steel Fabrication	3.5 Hillyard St Hamilton ON L8L 6A9	WNW/37.6	0.00	102
<u>29</u>	NPRI	GSW HEATING PRODUCTS COMPANY	281 BIRCH AVE. HAMILTON ON L8L 7X6	NE/41.8	-0.59	102
29	NPRI	GSW HEATING PRODUCTS COMPANY	281 BIRCH AVE. HAMILTON ON L8L 7X6	NE/41.8	-0.59	102
<u>29</u>	NPRI	GSW HEATING PRODUCTS COMPANY	Hamilton ON	NE/41.8	-0.59	102
<u>29</u>	NPRI	GSW HEATING PRODUCTS COMPANY	281 BIRCH AVE. HAMILTON ON L8L 7X6	NE/41.8	-0.59	103
<u>30</u>	NPRI	Niagara Paint	2 Hillyard St. Box 402, L.C.D. #1 Hamilton ON L8L 7W4	W/42.0	0.00	103
<u>30</u>	NPRI	Niagara Paint	Hamilton ON	W/42.0	0.00	104
<u>30</u>	NPRI	Niagara Paint INC.	2 Hillyard St. Box 402, L.C.D. #1 Hamilton ON L8L 7W4	W/42.0	0.00	104
<u>30</u>	NPRI	Niagara Paint	2 Hillyard St. Box 402, L.C.D. #1 Hamilton ON L8L 7W4	W/42.0	0.00	105
<u>31</u>	EBR	Unique Laminated Kitchens Ltd.	3 Hillyard Street Hamilton CITY OF HAMILTON ON	W/44.9	0.00	<u>106</u>
<u>31</u>	ECA	333678 Ontario Inc. operating as Unique Cabinet Concepts	3 Hillyard St Hamilton ON	W/44.9	0.00	106
31	FST	BOILER & PUMP MARINA WORKS LTD	3 HILLYARD ST HAMILTON ON L8L 6A9	W/44.9	0.00	106
31	GEN	333678 Ontario Inc	3 hillyard Strret Hamilton ON L8L 6A9	W/44.9	0.00	<u>107</u>
<u>31</u>	GEN	333678 Ontario Inc	3 hillyard Strret Hamilton ON	W/44.9	0.00	107
31	SPL	Plaza Integrated Environments Ltd.	3 Hilliard St Hamilton ON	W/44.9	0.00	107
<u>32</u>	BORE		ON	S/45.5	0.00	108
33	EHS		6 Mckinstry St Hamilton ON L8L6C1	NNE/46.0	0.00	108

Map Key	DB	Company/Site Name	Address	Dir/Dist (m)	Elev Diff (m)	Page Number
33	EHS		6 Mckinstry Street Hamilton ON	NNE/46.0	0.00	108
<u>33</u>	EHS		6 Mckinstry Street Hamilton ON	NNE/46.0	0.00	109
33	SCT	MORRISON ICE & SPRING WATER	6 MCKINSTRY ST HAMILTON ON L8L 6C1	NNE/46.0	0.00	<u>10</u>
<u>33</u>	SCT	Arctic Glacier Premium Ice	6 McKinstry St Hamilton ON L8L 6C1	NNE/46.0	0.00	109
33	SCT	ICECO	6 MCKINSTRY ST HAMILTON ON L8L 6C1	NNE/46.0	0.00	<u>10</u>
<u>34</u>	SCT	All Racking & Conveyors Sols	1 Hillyard St Hamilton ON L8L 6A9	W/48.0	0.00	109
35	NPRI	SUNOPTA	70 Brant Street Hamilton ON L8L 4C8	N/48.3	0.00	<u>110</u>
<u>35</u>	NPRI	STAKE TECHNOLOGY LTD.	70 Brant Street Hamilton ON L8L 4C8	N/48.3	0.00	110
36	SPL	HAMILTON HYDRO & ENGINEERING D	BRANT ST,3 POLES EAST OF MCKENSTRY ST. TRANSFORMER HAMILTON CITY ON	N/50.5	0.00	<u>11</u>
<u>37</u>	BORE		ON	S/52.6	0.00	<u>111</u>
<u>38</u>	CA	City of Hamilton	330 Wentworth St N Hamilton ON L8L 5W2	SW/56.5	0.19	112
38	CA	City of Hamilton	330 Wentworth Street North Hamilton ON L8L 5W2	SW/56.5	0.19	112
<u>38</u>	FSTH	CITY OF HAMILTON DIRECTOR, FLEET SERVICES	330 WENTWORTH ST N HAMILTON ON L8L 5W2	SW/56.5	0.19	112
38	FSTH	CITY OF HAMILTON DIRECTOR, FLEET SERVICES	330 WENTWORTH ST N HAMILTON ON L8L 5W2	SW/56.5	0.19	113
38	GEN	HAMILTON STREET RAILWAY COMPANY LIMITED	330 WENTWORTH STREET NORTH HAMILTON ON L8L 5W2	SW/56.5	0.19	114
38	GEN	Disabled and Region Trasit System	330 Wentworth St. N. Hamilton ON L8L 5W2	SW/56.5	0.19	115
38	GEN	CITY OF HAMILTON	330 WENTWORTH ST. NORTH HAMILTON ON L8L 5W2	SW/56.5	0.19	115
<u>38</u>	GEN	HAMILTON (SEE&USE ON0093703)	330 WENTWORTH STREET NORTH HAMILTON ON L8L 5W2	SW/56.5	0.19	116
38	GEN	CITY OF HAMILTON	330 WENTWORTH ST. NORTH HAMILTON ON L8L 5W2	SW/56.5	0.19	116
<u>38</u>	GEN	HAMILTON (SEE&USE ON0093703) 19-269	330 WENTWORTH STREET NORTH HAMILTON ON L8L 5W2	SW/56.5	0.19	117
38	GEN	Disabled and Region Trasit System	330 Wentworth St. N. Hamilton ON L8L 5W2	SW/56.5	0.19	117
<u>38</u>	GEN	Disabled and Region Trasit System	330 Wentworth St. N. Hamilton ON L8L 5W2	SW/56.5	0.19	118
38	GEN	CITY OF HAMILTON	330 WENTWORTH ST. NORTH 2ND FLOOR	SW/56.5	0.19	118
38	GEN	HAMILTON STREET RAILWAY COMPANY	HAMILTON ON L8L 5W2 LIMITED 330 WENTHWORTH STREET NORTH	SW/56.5	0.19	119
38	GEN	HAMILTON, CITY OF	HAMILTON ON L8L 5V2 330 WENTWORTH STREET NORTH HAMILTON ON L8L 5W2	SW/56.5	0.19	120

Map Key	DB	Company/Site Name	Address	Dir/Dist (m)	Elev Diff (m)	Page Number
38	GEN	CITY OF HAMILTON	330 WENTWORTH ST. NORTH 2ND FLOOR	SW/56.5	0.19	120
38	GEN	HAMILTON, CORPORATION OF THE CITY OF	HAMILTON ON L8L 5W2 330 WENTWORTH STREET NORTH FLEET SERVICES SECTION HAMILTON ON L8L 5W2	SW/56.5	0.19	<u>121</u>
38	GEN	HAMILTON (SEE & USE ON0062441)Y LIMITED	330 WENTWORTH STREET NORTH HAMILTON ON L8L 5W2	SW/56.5	0.19	122
<u>38</u>	GEN	HAMILTON, CORPORATION OF THE CITY OF	330 WENTWORTH STREET NORTH HAMILTON ON L8L 5W2	SW/56.5	0.19	123
38	GEN	CITY OF HAMILTON	330 WENTWORTH ST. NORTH 2ND FLOOR	SW/56.5	0.19	123
38	GEN	HAMILTON STREET RAILWAY	HAMILTON ON L8L 5W2 330 WENTWORTH ST. N. HAMILTON ON L8L 5W2	SW/56.5	0.19	125
<u>38</u>	NPCB	HAMILTON STREET RAILROAD	330 WENTWORTH ST. N. WENTWORTH ST. N.	SW/56.5	0.19	125
<u>38</u>	NPCB	HAMILTON STREET RAILROAD	HAMILTON ON L8L 5W2 330 WENTWORTH ST. N. HAMILTON ON L8L 5V1	SW/56.5	0.19	<u>12</u>
38	NPCB	HAMILTON STREET RAILROAD	330 WENTWORTH ST. N. HAMILTON ON L8L 5W2	SW/56.5	0.19	125
<u>38</u>	ОРСВ	HAMILTON STREET RAILROAD	330 WENTWORTH ST. N. HAMILTON ON L8L 5W2	SW/56.5	0.19	126
38	OPCB	HAMILTON STREET RAILROAD	330 WENTWORTH ST. N. HAMILTON ON L8L 5W2	SW/56.5	0.19	126
<u>38</u>	OPCB	HAMILTON STREET RAILROAD	330 WENTWORTH ST. N. HAMILTON ON L8L 5W2	SW/56.5	0.19	127
38	OPCB	HAMILTON STREET RAILROAD	330 WENTWORTH ST. N. HAMILTON ON L8L 5W2	SW/56.5	0.19	<u>127</u>
<u>38</u>	PRT	HAMILTON STREET RAILWAY CO	330 WENTWORTH ST N HAMILTON ON L8L 5W2	SW/56.5	0.19	<u>12</u>
38	REC	HAMILTON STREET RAILROAD	330 WENTWORTH ST. NORTH HAMILTON ON L8L 5W2	SW/56.5	0.19	128
<u>38</u>	SPL		330 Wentworth Street North <unofficial></unofficial>	SW/56.5	0.19	128
38	SPL	DINEEN CONSTRUCTION	Hamilton ON L8L 5W2 330 WENTWORTH AVE HAMILTON STREET RAILWAY SITE	SW/56.5	0.19	<u>12</u>
38	SPL		HAMILTON CITY ON 330 Wentworth N. CITY OF HAMITON, (WORKS YARD) <unofficial> Hamilton ON</unofficial>	SW/56.5	0.19	129
39	GEN	CANADIAN WASTE SERVICES INC.	77 BRANT STREET HAMILTON ON	NE/59.4	0.00	129
<u>39</u>	GEN	PHILIP ENTERPRISES INC. 30-537	77 BRANT STREET C/O P.O. BOX 423 DEPOT 1 HAMILTON ON L8L 7W2	NE/59.4	0.00	130
<u>39</u>	GEN	WASTE MANAGEMENT OF CANADA CORPORATION	77 BRANT STREET HAMILTON ON	NE/59.4	0.00	<u>130</u>
<u>39</u>	GEN	PHILIP ENTERPRISES INC.	77 BRANT STREET HAMILTON ON L8L 4C9	NE/59.4	0.00	130
<u>39</u>	GEN	CANADIAN WASTE SERVICES OF ONTARIO INC.	77 BRANT STREET HAMILTON ON	NE/59.4	0.00	<u>131</u>
39	GEN	PHILIP ENTERPRISES INC.(NON-HAZ.SOLID)	77 BRANT ST C/O P.O. BOX 423, STN. B HAMILTON ON L8L 7W2	NE/59.4	0.00	<u>131</u>

Map Key	DB	Company/Site Name	Address	Dir/Dist (m)	Elev Diff (m)	Page Number
<u>39</u>	GEN	PHILIP (SEE & USE ON2160000) 30-537	77 BRANT STREET C/O P.O. BOX 423 DEPOT 1	NE/59.4	0.00	131
39	REC	CANADIAN WASTE SERVICES INC.	HAMILTON ON L8L 7W2 77 BRANT STREET HAMILTON ON L8L 7W2	NE/59.4	0.00	132
<u>39</u>	REC	PHILIP ENTERPRISES INC. (NON-HAZ.)	77 BRANT STREET P.O. BOX 423 STATION B HAMILTON ON L8L 7W2	NE/59.4	0.00	132
<u>39</u>	REC	PHILIP ENTERPRISES (SEE & USE A100144)	77 BRANT STREET HAMILTON ON	NE/59.4	0.00	132
39	REC	PHILIP ENTERPRISES INC.(NON-HAZ.SOLID)	77 BRANT ST C/O P.O. BOX 423, STN. B HAMILTON ON L8L 7W2	NE/59.4	0.00	132
<u>39</u>	SPL	PHILIP ENTERPRISES	77 BRANT STREET TRANSPORT TRUCK (CARGO)	NE/59.4	0.00	<u>13</u>
<u>39</u>	WDS	Waste Management of Canada Corporation	HAMILTON CITY ON 77 Brant Street Hamilton ON	NE/59.4	0.00	133
39	WDS		77 Brant Street Hamilton ON	NE/59.4	0.00	134
<u>39</u>	WDS		77 Brant Street Hamilton ON	NE/59.4	0.00	134
40	GEN	JOHN KENYON LTD.	54 Munroe Street Hamilton ON	WNW/65.7	0.00	135
<u>40</u>	GEN	JOHN KENYON LTD.	54 Munroe Street Hamilton ON L8L 3V7	WNW/65.7	0.00	136
40	GEN	JOHN KENYON LTD.	54 MUNROE AVENUE HAMILTON ON L8L 3V7	WNW/65.7	0.00	<u>136</u>
<u>40</u>	GEN	JOHN KENYON LTD.	54 Munroe Street Hamilton ON L8L 3V7	WNW/65.7	0.00	<u>136</u>
40	GEN	JOHN KENYON LTD.	54 Munroe Street Hamilton ON L8L 3V7	WNW/65.7	0.00	<u>137</u>
<u>40</u>	GEN	JOHN KENYON LTD.	54 Munroe Street Hamilton ON L8L 3V7	WNW/65.7	0.00	137
<u>40</u>	GEN	JOHN KENYON LTD. 22-386	54 MUNROE AVENUE HAMILTON ON L8L 3V7	WNW/65.7	0.00	138
<u>40</u>	GEN	JOHN KENYON LTD.	54 Munroe Street Hamilton ON L8L 3V7	WNW/65.7	0.00	138
<u>40</u>	GEN	JOHN KENYON LTD.	54 Munroe Street Hamilton ON L8L 3V7	WNW/65.7	0.00	138
40	GEN	JOHN KENYON LTD.	54 Munroe Street Hamilton ON L8L 3V7	WNW/65.7	0.00	139
<u>41</u>	AUWR	HOTZ FERROUS INC	171 BRANT ST HAMILTON ON L8L 4C9	NE/67.7	-0.16	139
41	AUWR	HOTZ FERROUS INC	171 BRANT ST HAMILTON ON L8L4C9	NE/67.7	-0.16	<u>139</u>
<u>41</u>	EHS		77-171 Brant St Hamilton ON L8L 4C9	NE/67.7	-0.16	139
41	EXP	PHILIP ENTERPRISES INC	171 BRANT ST HAMILTON ON L8L 4C9	NE/67.7	-0.16	140
<u>41</u>	EXP	PHILIP ENTERPRISES INC	171 BRANT ST HAMILTON ON L8L 4C9	NE/67.7	-0.16	140
41	EXP	PHILIP ENTERPRISES INC	171 BRANT ST HAMILTON ON	NE/67.7	-0.16	140

Map Key	DB	Company/Site Name	Address	Dir/Dist (m)	Elev Diff (m)	Page Number
41	EXP	PHILIP ENTERPRISES INC	171 BRANT ST HAMILTON ON	NE/67.7	-0.16	140
<u>41</u>	EXP	PHILIP ENTERPRISES INC	171 BRANT ST HAMILTON ON L8L 4C9	NE/67.7	-0.16	<u>141</u>
41	EXP	PHILIP ENTERPRISES INC	171 BRANT ST HAMILTON ON	NE/67.7	-0.16	<u>141</u>
<u>41</u>	EXP	PHILIP ENTERPRISES INC	171 BRANT ST HAMILTON ON	NE/67.7	-0.16	141
41	EXP	PHILIP ENTERPRISES INC	171 BRANT ST HAMILTON ON	NE/67.7	-0.16	<u>141</u>
<u>41</u>	FST	PHILIP ENTERPRISES INC	171 BRANT ST HAMILTON ON L8L 4C9	NE/67.7	-0.16	142
41	FSTH	PHILIP ENTERPRISES INC	171 BRANT ST HAMILTON ON L8L 4C9	NE/67.7	-0.16	142
<u>41</u>	FSTH	PHILIP ENTERPRISES INC	171 BRANT ST HAMILTON ON L8L 4C9	NE/67.7	-0.16	142
41	GEN	PHILIP (OUT OF BUS) 30-538	171 BRANT STREET HAMILTON ON L8L 4C9	NE/67.7	-0.16	143
<u>41</u>	GEN	PHILIP ENTERPRISES INC.	171 BRANT STREET HAMILTON ON L8L 4C9	NE/67.7	-0.16	143
41	GEN	WESTGLEN INTERNATIONAL SYSTEMS	WESTGLEN TRUCK SYSTEMS 171 BRANT ST.	NE/67.7	-0.16	143
41	GEN	WESTGLEN (OUT OF BUS)	HAMILTON ON L8L 4C9 WESTGLEN TRUCK SYSTEMS 171 BRANT ST.	NE/67.7	-0.16	<u>144</u>
41	GEN	WESTGLEN INTERNATIONAL SYSTEMS 42-187	HAMILTON ON L8L 4C9 WESTGLEN TRUCK SYSTEMS 171 BRANT ST.	NE/67.7	-0.16	144
41	PRT	PHILIP ENTERPRISES INC	HAMILTON ON L8L 4C9 171 BRANT ST HAMILTON ON L8L 4C9	NE/67.7	-0.16	14
<u>41</u>	PRT	PHILIP ENTERPRISES INC	171 BRANT ST HAMILTON ON L8L 4C9	NE/67.7	-0.16	<u>14</u>
41	PRT	PHILIP ENTERPRISES INC R J HAWORTH	171 BRANT ST HAMILTON ON L8L 4C9	NE/67.7	-0.16	<u>14</u>
41	SPL	PHILIP ENTERPRISES	FUEL YARD STATION 171 BRANT ST. HAMILTON WASTE DISPOSAL SITE.	NE/67.7	-0.16	<u>14</u>
41	SPL	PHILIP ENVIRONMENTAL INC.	HAMILTON CITY ON L8L 4C9 171 BRANT ST. MOTOR VEHICLE (OPERATING FLUID) HAMILTON CITY ON L8L 4C9	NE/67.7	-0.16	<u>14</u>
42	BORE		ON	SW/71.3	1.00	<u>145</u>
<u>43</u>	ECA	City of Hamilton	330 Wentworth Street North City of Hamilton ON L8L 5W2	SW/72.4	1.00	<u>146</u>
44	BORE		ON	NNW/86.6	0.00	146
<u>45</u>	BORE		ON	W/87.3	0.00	<u>147</u>
46	PES	TENNIER ABSORBENT PRODUCTS LTD.	1 MCKINSTRY ST. HAMILTON ON L8L 6C2	N/91.0	0.00	<u>147</u>
<u>46</u>	PES	TENNIER ABSORBENT PRODUCTS LTD.	1 MCKINSTRY ST. HAMILTON ON L8L 6C2	N/91.0	0.00	147
46	SCT	TENNIER ABSORBENT PRODUCTS LTD	1 MCKINSTRY ST HAMILTON ON L8L 6C2	N/91.0	0.00	<u>14</u>

Map Key	DB	Company/Site Name	Address	Dir/Dist (m)	Elev Diff (m)	Page Number
47	WWIS		ON	WSW/91.8	0.55	148
<u>48</u>	CA	1036328 Ontario Inc.	9 Hillyard St Hamilton ON L8L 6B2	NW/95.8	0.00	148
<u>48</u>	CA	1036328 Ontario Inc.	9 Hillyard St Hamilton ON L8L 6B2	NW/95.8	0.00	149
<u>48</u>	EBR	1036328 Ontario Inc.	9 Hillyard Street Hamilton ON L8L 6B2	NW/95.8	0.00	149
48	EBR	Amcan Castings Limited	9 Hillyard Street HAMILTON ON L8L 6B2	NW/95.8	0.00	149
<u>48</u>	GEN	AMCAN CASTINGS, A DIVISION OF	9 HILLYARD STREET HAMILTON ON L8L 6B2	NW/95.8	0.00	150
48	GEN	AMCAN CASTINGS LTD.	9 HILLYARD STREET HAMILTON ON L8L 6B2	NW/95.8	0.00	<u>150</u>
<u>48</u>	GEN	TRITECH (SEE & USE ON2559901)	9 HILLYARD STREET HAMILTON ON L8L 6B2	NW/95.8	0.00	<u>151</u>
48	GEN	AMCAN (SEE & USE ON2450001)	9 HILLYARD STREET HAMILTON ON L8L 6B2	NW/95.8	0.00	<u>151</u>
<u>48</u>	GEN	TRITECH PRECISION INC.	9 HILLYARD STREET HAMILTON ON L8L 6B2	NW/95.8	0.00	152
48	SCT	Baresa Kitchens	9 Hillyard St Hamilton ON L8L 6B2	NW/95.8	0.00	152
<u>48</u>	SCT	AMCAN CASTINGS LIMITED	9 HILLYARD ST HAMILTON ON L8L 6B2	NW/95.8	0.00	<u>15</u>
48	SCT	Amcan Castings Limited - Corporate Office	9 Hillyard St Hamilton ON L8L 6B2	NW/95.8	0.00	153
48	SCT	Amcan Castings	9 Hillyard St Hamilton ON L8L 6B2	NW/95.8	0.00	<u>153</u>
48	SCT	Amcan Castings	9 Hillyard St Hamilton ON L8L 6B2	NW/95.8	0.00	153
48	SPL	Amcan Castings Limited	9 Hillyard St Hamilton ON L8L 6B2	NW/95.8	0.00	<u>154</u>
<u>49</u>	SCT	Pierce Pacific CTEC Inc.	46 Munroe St Hamilton ON L8L 3V7	WNW/97.4	0.00	<u>154</u>
50	WWIS		ON	WSW/99.9	0.00	<u>154</u>
<u>51</u>	EHS		9 Hillyard St Hamilton ON L8L6B2	NW/105.9	0.00	<u>155</u>
<u>52</u>	GEN	400 Wentworth Inc. c/o Marel Real Estate	44 Munroe Hamilton ON L8L 3V7	WNW/109.4	0.00	<u>155</u>
<u>52</u>	GEN	LEC STEEL & WIRE INC. 24-930	44 MUNROE STREET, UNIT 9 HAMILTON ON L8L 3V7	WNW/109.4	0.00	<u>155</u>
52	GEN	LEC STEEL & WIRE INC.	44 MUNROE STREET, UNIT 9 HAMILTON ON L8L 3V7	WNW/109.4	0.00	<u>156</u>
<u>52</u>	SCT	IMCO Industrial & Marine Coatings Ltd.	44 Munroe St Hamilton ON L8L 3V7	WNW/109.4	0.00	<u>156</u>
52	SCT	IMCO INDUSTRIAL & MARINE COATI	44 Munroe St Hamilton ON L8L 3V7	WNW/109.4	0.00	<u>156</u>
<u>52</u>	SCT	RAYBO CUTTING INC.	44 MUNROE ST HAMILTON ON L8L 3V7	WNW/109.4	0.00	156
52	SCT	JMC & B Technologies Inc.	44 Munroe St Hamilton ON L8L 3V7	WNW/109.4	0.00	<u>157</u>

Map Key	DB	Company/Site Name	Address	Dir/Dist (m)	Elev Diff (m)	Page Number
<u>53</u>	EHS		9 and 10 Hillyard St. Hamilton ON	NW/110.9	0.00	<u>157</u>
<u>54</u>	CA	Amcan Castings Limited	10 Hillyard Street Hamilton ON	NW/111.7	0.00	157
<u>54</u>	CA		10 Hillyard Street Hamilton ON	NW/111.7	0.00	157
<u>54</u>	EBR	Amcan Castings Limited	10 Hillyard Street HAMILTON ON L8L 7X3	NW/111.7	0.00	158
54	EBR	Amcan Castings Limited	10 Hillyard Street City of Hamilton ON	NW/111.7	0.00	158
<u>54</u>	EBR	Amcan Castings Limited	10 Hillyard Street Hamilton ON L8L 7X3	NW/111.7	0.00	158
54	GEN	AMCAN CASTINGS, A DIV. OF	10 HILLYARD STREET HAMILTON ON	NW/111.7	0.00	159
<u>54</u>	GEN	AMCAN CASTINGS , A DIV. OF	10 HILLYARD STREET HAMILTON ON L8L 6B1	NW/111.7	0.00	159
54	GEN	AMCAN CA(SEE & USE ON2559905)	10 HILLYARD STREET HAMILTON ON L8L 6B1	NW/111.7	0.00	<u>160</u>
<u>54</u>	GEN	AMCAN CASTINGS LTD.	P.O. BOX 446, STATION "B" 10 HILLYARD STREET	NW/111.7	0.00	<u>161</u>
<u>54</u>	GEN	AMCAN CASTINGS LTD. 03-160	HAMILTON ON L8L 7X3 10 HILLYARD STREET HAMILTON ON L8L 7X3	NW/111.7	0.00	161
54	GEN	AMCAN CASTINGS LTD. 03-160	P.O. BOX 446, STATION "B" 10 HILLYARD STREET	NW/111.7	0.00	<u>162</u>
54	GEN	AMCAN CASTINGS LTD	HAMILTON ON L8L 7X3 10 HILLYARD STREET HAMILTON ON L8L 7X3	NW/111.7	0.00	<u>162</u>
<u>54</u>	GEN	AMCAN CASTINGS LIMITED	10 HILLYARD STREET HAMILTON ON L8L 7X3	NW/111.7	0.00	163
54	GEN	AMCAN CASTINGS LTD	10 HILLYARD STREET HAMILTON ON L8L 6B1	NW/111.7	0.00	163
54	NPCB	AMCAN CASTINGS LIMITED	PO BOX 446. LCD #1 10 HILLYARD SI HAMILTON ON L8L 7X3	NW/111.7	0.00	164
<u>54</u>	NPCB	AMCAN CASTINGS LIMITED	P.O. BOX 446 10 HILLYARDST HAMILTON ON L8L 7X3	NW/111.7	0.00	164
54	NPCB	AMCAN CASTINGS LIMITED	10 HILLYARD ST HAMILTON ON L8L 7X3	NW/111.7	0.00	<u>16</u>
<u>54</u>	ОРСВ	AMCAN CASTINGS LIMITED	10 HILLYARD ST HAMILTON ON L8L 7X3	NW/111.7	0.00	165
54	ОРСВ	AMCAN CASTINGS LIMITED	10 HILLYARD ST P.O. BOX 446 HAMILTON ON L8L 7X3	NW/111.7	0.00	165
<u>54</u>	ОРСВ	AMCAN CASTINGS LIMITED	10 HILLYARD ST HAMILTON ON L8L 7X3	NW/111.7	0.00	165
54	ОРСВ	AMCAN CASTINGS LIMITED	10 HILLYARD ST P.O. BOX 446 HAMILTON ON L8L 7X3	NW/111.7	0.00	166
<u>54</u>	SCT	Scrapmen	10 Hill Yard Hamilton ON L8L 4C8	NW/111.7	0.00	166
<u>54</u>	SCT	AMCAN CASTINGS LIMITED	10 HILLYARD ST HAMILTON ON L8L 6B1	NW/111.7	0.00	<u>16</u>
<u>54</u>	SPL		10 Hillyard st. AMCAN <unofficial> Hamilton ON</unofficial>	NW/111.7	0.00	167

Map Key	DB	Company/Site Name	Address	Dir/Dist (m)	Elev Diff (m)	Page Number
<u>54</u>	SPL	AMCAN CASTINGS	10 HILLARD ST. HAMILTON PLANT. 10 HILLARD ST.	NW/111.7	0.00	<u>16</u>
<u>54</u>	SPL	AMCAN CASTINGS	HAMILTON CITY ON 10 HILLYARD ST HAMILTON PLANT. 10 HILLARD ST.	NW/111.7	0.00	167
55	CA	R.M. OF HAMILTON- WENTWORTH	HAMILTON CITY ON BIRCH AVE/BURLINGTON/BRANT STS HAMILTON CITY ON	ENE/112.2	0.00	<u>16</u>
<u>56</u>	BORE		ON	SW/117.9	1.00	168
<u>57</u>	GEN	F BASS	16 McKINSTRY STREET HAMILTON ON L8L 6C1	NNE/122.7	0.00	168
<u>57</u>	GEN	F BASS	16 McKINSTRY STREET HAMILTON ON L8L 6C1	NNE/122.7	0.00	169
<u>57</u>	GEN	646667 Ontario Limited	16 McKinstry Street Hamilton ON L8L 6C1	NNE/122.7	0.00	169
<u>57</u>	GEN	F BASS	16 McKINSTRY STREET HAMILTON ON	NNE/122.7	0.00	169
<u>57</u>	GEN	F BASS	16 McKINSTRY STREET HAMILTON ON L8L 6C1	NNE/122.7	0.00	<u>170</u>
<u>57</u>	SCT	TUBETRONIX	16 MCKINSTRY ST HAMILTON ON L8L 6C1	NNE/122.7	0.00	<u>170</u>
<u>57</u>	SCT	F. Bass Inc.	16 McKinstry St Hamilton ON L8L 6C1	NNE/122.7	0.00	<u>170</u>
<u>58</u>	GEN	F BASS	16 McKINSTRY STREET HAMILTON ON L8L 6C1	NNE/123.5	0.00	<u>170</u>
<u>58</u>	GEN	F BASS	16 McKINSTRY STREET HAMILTON ON	NNE/123.5	0.00	<u>171</u>
<u>59</u>	WWIS		HAMILTON ON	SSW/124.1	1.00	<u>171</u>
60	WWIS		ON	SSW/127.5	0.83	173
61	GEN	Nicayne Metal Processing Ltd.	404 Wwntworth St. N. Hamilton ON L8L 5W3	W/128.4	0.00	<u>174</u>
<u>61</u>	GEN	Nicayne Metal Processing Ltd.	404 Wentworth St. N. Hamilton ON	W/128.4	0.00	<u>174</u>
61	SCT	Nicayne Metal Processing Ltd.	404 Wentworth St N Hamilton ON L8L 5W3	W/128.4	0.00	<u>174</u>
<u>62</u>	NPRI	AMCAN CASTINGS LIMITED	Hamilton ON	NW/140.9	0.00	<u>175</u>
62	NPRI	AMCAN CASTINGS LIMITED	10 HILLYARD STREET HAMILTON ON L8L 6B1	NW/140.9	0.00	<u>175</u>
<u>62</u>	NPRI	AMCAN CASTINGS LIMITED	10 HILLYARD STREET HAMILTON ON L8L 6B1	NW/140.9	0.00	175
62	NPRI	AMCAN CASTINGS	10 HILLYARD Street HAMILTON ON L8L6B1	NW/140.9	0.00	<u>175</u>
<u>62</u>	NPRI	AMCAN CASTINGS	10 HILLYARD Street HAMILTON ON L8L6B1	NW/140.9	0.00	176
<u>62</u>	NPRI	AMCAN CASTINGS LIMITED	10 HILLYARD Street HAMILTON ON L8L6B1	NW/140.9	0.00	<u>177</u>
<u>62</u>	NPRI	AMCAN CASTINGS LIMITED	10 HILLYARD STREET HAMILTON ON L8L 6B1	NW/140.9	0.00	<u>178</u>

Map Key	DB	Company/Site Name	Address	Dir/Dist (m)	Elev Diff (m)	Page Number
62	NPRI	AMCAN CASTINGS LIMITED	10 HILLYARD STREET HAMILTON ON L8L 6B1	NW/140.9	0.00	179
<u>62</u>	NPRI	AMCAN CASTINGS LIMITED	10 HILLYARD STREET HAMILTON ON L8L 6B1	NW/140.9	0.00	180
<u>62</u>	NPRI	AMCAN CASTINGS LIMITED	10 HILLYARD STREET HAMILTON ON L8L 6B1	NW/140.9	0.00	181
<u>62</u>	NPRI	AMCAN CASTINGS	10 HILLYARD Street HAMILTON ON L8L6B1	NW/140.9	0.00	181
<u>62</u>	NPRI	AMCAN CASTINGS LIMITED	10 HILLYARD STREET HAMILTON ON L8L 6B1	NW/140.9	0.00	183
<u>62</u>	NPRI	AMCAN CASTINGS LIMITED	10 HILLYARD STREET HAMILTON ON L8L 6B1	NW/140.9	0.00	183
<u>63</u>	EHS		680 Burlington St E Hamilton ON L8L4J8	NE/147.0	0.00	184
<u>64</u>	CA	D'Angelo Auto Body and Painting Limited	1A Gerrard Street Hamilton ON L8L 4E4	ENE/148.3	0.00	184
<u>64</u>	EBR	D'Angelo Auto Body and Painting Limited	1A Gerrard Street Hamilton ON L8L 4E4	ENE/148.3	0.00	184
<u>65</u>	WWIS		HAMILTON ON	SSW/157.8	1.00	185
<u>66</u>	RSC	Hamilton Habitat for Humanity	No Municipal address available ON	WNW/159.4	0.12	<u>187</u>
<u>67</u>	BORE		ON	NNW/160.5	0.00	<u>187</u>
68	SPL	UNION GAS LTD.	BIRCH RD AT CNR TRACKS PIPELINE/COMPRESSOR STATION	ENE/160.5	-0.59	18
69	EHS		HAMILTON CITY ON 680 Burlington St E Hamilton ON L8L4J8	NNE/163.1	0.00	188
<u>69</u>	FST	AIR LIQUIDE CANADA INC	680 BURLINGTON ST E HAMILTON ON L8L 4J8	NNE/163.1	0.00	188
69	FST	AIR LIQUIDE CANADA INC	680 BURLINGTON ST E HAMILTON ON L8L 4J8	NNE/163.1	0.00	188
69	FSTH	AIR LIQUIDE CANADA INC	680 BURLINGTON ST E HAMILTON ON L8L 4J8	NNE/163.1	0.00	189
<u>69</u>	FSTH	AIR LIQUIDE CANADA INC	680 BURLINGTON ST E HAMILTON ON L8L 4J8	NNE/163.1	0.00	<u>189</u>
69	GEN	AIR LIQUIDE CANADA INC.	680 BURLINGTON ST. HAMILTON ON L8L4J8	NNE/163.1	0.00	<u>189</u>
<u>69</u>	GEN	AIR LIQUIDE CANADA INC.	680 BURLINGTON ST. HAMILTON ON L8L4J8	NNE/163.1	0.00	190
<u>69</u>	GEN	AIR LIQUIDE CANADA INC.	680 BURLINGTON ST. HAMILTON ON	NNE/163.1	0.00	<u>191</u>
<u>69</u>	GEN	AIR LIQUIDE CANADA INC.	680 BURLINGTON ST. HAMILTON ON L8L4J8	NNE/163.1	0.00	<u>191</u>
69	GEN	CANADIAN LIQUID AIR LTD. 08-656	680 BURLINGTON ST. EAST HAMILTON ON L8L 7X7	NNE/163.1	0.00	<u>192</u>
<u>69</u>	GEN	AIR LIQUIDE CANADA INC.	680 BURLINGTON ST. HAMILTON ON	NNE/163.1	0.00	<u>192</u>
69	GEN	AIR LIQUIDE CANADA INC.	680 BURLINGTON ST. HAMILTON ON	NNE/163.1	0.00	<u>193</u>
<u>69</u>	GEN	AIR LIQUIDE CANADA INC.	680 BURLINGTON ST. HAMILTON ON	NNE/163.1	0.00	193

Map Key	DB	Company/Site Name	Address	Dir/Dist (m)	Elev Diff (m)	Page Number
<u>69</u>	GEN	CANADIAN LIQUID AIR LTD.	680 BURLINGTON ST. EAST HAMILTON ON L8L 7X7	NNE/163.1	0.00	194
<u>69</u>	GEN	AIR LIQUIDE CANADA INC.	680 BURLINGTON ST. HAMILTON ON L8L4J8	NNE/163.1	0.00	<u>194</u>
69	GEN	AIR LIQUIDE CANADA INC.	680 BURLINGTON STREET EAST HAMILTON ON L8L 4J8	NNE/163.1	0.00	<u>195</u>
<u>69</u>	PRT	CANADIAN LIQUID AIR LTD	680 BURLINGTON ST E HAMILTON ON	NNE/163.1	0.00	<u>19</u>
69	SCT	Air Liquide Canada Inc.	680 Burlington St E Hamilton ON L8L 4J8	NNE/163.1	0.00	<u>19</u>
<u>69</u>	SPL	CANADIAN LIQUID AIR	LIQUID AIR 680 BURLINGTON STREET EAST. HAMILTON PLANT 680 BURLINGTON STREET EAST	NNE/163.1	0.00	<u>19</u>
<u>70</u>	EBR	Hamilton Specialty Bar (2007) Inc.	HAMILTON CITY ON 319 Sherman Street North Hamilton L8N 3R5 CITY OF HAMILTON ON	SE/164.0	0.00	196
<u>70</u>	EBR	Hamilton Specialty Bar (2007) Inc.	319 Sherman Street North Hamilton ON	SE/164.0	0.00	196
<u>70</u>	GEN	Hamilton Specialty Bar (2007) Inc	Hamilton Specialty Bar (2007) Inc 319 Sherman Avenue North	SE/164.0	0.00	196
<u>70</u>	GEN	Hamilton Specialty Bar (2007) Inc	Hamilton ON L8N 3R5 Hamilton Specialty Bar (2007) Inc 319 Sherman Avenue North	SE/164.0	0.00	197
<u>71</u>	GEN	MASTER PAINT & VARNISH 25-109	Hamilton ON CO. (HAMILTON) LTD. 33 PRINCESS STREET	S/164.5	0.00	<u>198</u>
<u>71</u>	GEN	MASTER PAINT & VARNISH	HAMILTON ON L8L 3K4 CO. (HAMILTON) LTD. 33 PRINCESS STREET	S/164.5	0.00	<u>198</u>
<u>71</u>	GEN	MASTER PAINT & VARNISH CO. HAMILTON LTD.	HAMILTON ON L8L 3K4 33 PRINCESS STREET HAMILTON ON L8L 3K4	S/164.5	0.00	<u>199</u>
<u>71</u>	GEN	MASTER PAINT & VARNISHCO. HAMILTON LTD.	33 PRINCESS STREET HAMILTON ON L8L 3K4	S/164.5	0.00	199
<u>71</u>	SCT	Master Paint & Varnish Co	33 Princess St Hamilton ON L8L 3K4	S/164.5	0.00	<u>19</u>
<u>71</u>	SCT	Master Paint & Varnish Co. (Hamilton) Ltd.	33 Princess St Hamilton ON L8L 3K4	S/164.5	0.00	200
<u>71</u>	SPL	UNKNOWN	33 PRINCESS ROAD HAMILTON CITY ON L8L 3K4	S/164.5	0.00	20
72	NPRI	Russel Metals	44 Munro Street Hamilton ON L8L 3V7	W/165.5	0.57	200
<u>73</u>	AUWR	HT SCRAP METALS WORLD	350 WENTWORTH ST N UNIT 300 HAMILTON ON L8L5W3	W/168.6	0.53	201
73	AUWR	HT SCRAP METALS WORLD	APT 300 350 WENTWORTH ST N HAMILTON ON L8L 5W3	W/168.6	0.53	201
<u>73</u>	CA	CURRIE PRODUCTS LIMITED	350 WENTWORTH STREET N. HAMILTON CITY ON L8L 5W3	W/168.6	0.53	<u>20</u>
73	CA	Biz Haulage	350 Wentworth North HAMILTON ON	W/168.6	0.53	201
73	CA	Protective Barriers Inc.	350 Wentworth North Hamilton ON	W/168.6	0.53	201
<u>73</u>	COAL	Currie Products Ltd.	350 Wentworth St. N. at Rosemary Avenue Hamilton ON L8L 5W3	W/168.6	0.53	202

Map Key	DB	Company/Site Name	Address	Dir/Dist (m)	Elev Diff (m)	Page Number
73	EBR	Ontario Galvanizing Inc.	350 Wentworth Street North Hamilton ON L8L 5W3	W/168.6	0.53	202
<u>73</u>	EBR	Protective Barriers Inc.	350 Wentworth North Hamilton ON	W/168.6	0.53	203
<u>73</u>	GEN	HEPWORTH REFRACTORIES	350 WENTWORTH STREET NORTH HAMILTON ON L8L 8B6	W/168.6	0.53	203
<u>73</u>	GEN	CURRIE PRODUCTS LIMITED	350 WENTWORTH STREET NORTH HAMILTON ON L8L 5W3	W/168.6	0.53	203
<u>73</u>	GEN	CURRIE PRODUCTS LIMITED 08-408	350 WENTWORTH STREET NORTH HAMILTON ON L8L 5W3	W/168.6	0.53	203
<u>73</u>	GEN	ARAMARK CANADA FACILITY SERVICES LTD.	350 WENTWORTH STREET NORTH HAMILTON ON L8L 8B6	W/168.6	0.53	204
<u>73</u>	GEN	1352473 Ontario Inc.	350 Wentworth Street North Hamilton ON L8L 5W3	W/168.6	0.53	204
<u>73</u>	GEN	BRANDER TRUCKING LTD.	350 WENTWORTH STREET NORTH HAMILTON ON L8L 5W3	W/168.6	0.53	204
<u>73</u>	GEN	HEPWORTH RE(OUT OF BUSINESS)	350 WENTWORTH STREET NORTH HAMILTON ON L8L 8B6	W/168.6	0.53	205
<u>73</u>	GEN	1352473 Ontario Inc.	350 Wentworth Street North Hamilton ON L8L 5W3	W/168.6	0.53	205
73	ORD	1125906 Ontario Inc.	350 Wentworth St N Hamilton ON L8L 5W3	W/168.6	0.53	205
<u>73</u>	ORD	1125906 Ontario Inc.	350 Wentworth Street North Hamilton ON L8L 5W3	W/168.6	0.53	205
73	PINC		350 Wentworth St. North ON	W/168.6	0.53	206
73	SCT	IMCO Technologies Inc.	350 Wentworth St N Hamilton ON L8L 5W3	W/168.6	0.53	206
73	SCT	PROTECTIVE BARRIERS INC.	350 Wentworth St N Hamilton ON L8L 5W3	W/168.6	0.53	207
73	SCT	HEPWORTH REFRACTORIES CDA LTD	350 WENTWORTH ST N HAMILTON ON L8L 5W3	W/168.6	0.53	<u>20</u>
<u>73</u>	SCT	PROTECTIVE BARRIERS INC	350 WENTWORTH ST N HAMILTON ON L8L 5W3	W/168.6	0.53	<u>20</u>
<u>73</u>	SPL	CURRIE PRODUCTS	IN FRONT OF 350 WENTWORTH NORTH HAMILTON PLANT WENTWORTH STREET NORTH	W/168.6	0.53	20
73	SPL	Protective Barriers Inc.	HAMILTON CITY ON 350 Wentworth Street North Hamilton ON L8L 5W3	W/168.6	0.53	208
<u>74</u>	NPRI	Slater Steels	319 Sherman Avenue North P.O. Box 2943 HAMILTON ON L8N 3P9	ESE/171.9	0.00	208
<u>74</u>	NPRI	HAMILTON SPECIALTY BAR (2007) INC.	319 Sherman Avenue North Hamilton ON L8N3R5	ESE/171.9	0.00	209
74	NPRI	Slater Steels	319 Sherman Avenue North P.O. Box 2943 HAMILTON ON L8N 3P9	ESE/171.9	0.00	211
<u>74</u>	NPRI	HAMILTON SPECIALTY BAR CORPORATION	319 Sherman Avenue North Hamilton ON L8N3R5	ESE/171.9	0.00	212
74	NPRI	Hamilton Specialty Bar Corporation	319 Sherman Avenue North Hamilton ON L8N3R5	ESE/171.9	0.00	215
<u>74</u>	NPRI	Slater Steels Inc.	319 Sherman Avenue North HAMILTON ON L8N 3R9	ESE/171.9	0.00	217

Map Key	DB	Company/Site Name	Address	Dir/Dist (m)	Elev Diff (m)	Page Number
74	NPRI	Slater Steels, H.S.B. Division	319 Sherman Avenue North P.O. Box 2943 HAMILTON ON L8N 3R5	ESE/171.9	0.00	218
<u>74</u>	NPRI	Slater Steels, H.S.B. Division	319 Sherman Avenue North P.O. Box 2943 HAMILTON ON L8N 3P9	ESE/171.9	0.00	219
<u>74</u>	NPRI	HAMILTON SPECIALTY BAR (2007) INC.	319 Sherman Avenue North Hamilton ON L8N3R5	ESE/171.9	0.00	220
<u>74</u>	NPRI	HAMILTON SPECIALTY BAR (2007) INC.	319 Sherman Avenue North Hamilton ON L8N3R5	ESE/171.9	0.00	222
74	NPRI	HAMILTON SPECIALTY BAR	319 Sherman Avenue North Hamilton ON L8N3R5	ESE/171.9	0.00	224
<u>74</u>	NPRI	Slater Steels, H.S.B. Division	HAMILTON ON	ESE/171.9	0.00	226
74	NPRI	HAMILTON SPECIALTY BAR CORPORATION	319 Sherman Avenue North Hamilton ON L8N3R5	ESE/171.9	0.00	<u>227</u>
<u>74</u>	NPRI	HAMILTON SPECIALTY BAR (2007) INC.	319 Sherman Avenue North Hamilton ON L8N3R5	ESE/171.9	0.00	229
74	NPRI	HAMILTON SPECIALTY BAR CORPORATION	319 Sherman Avenue North Hamilton ON L8N3R5	ESE/171.9	0.00	<u>231</u>
<u>74</u>	NPRI	Hamilton Specialty Bar Corporation	319 Sherman Avenue North Hamilton ON L8N3R5	ESE/171.9	0.00	233
74	NPRI	SLATER STEELS INC	319 Sherman Avenue North Hamilton ON L8N 3R9	ESE/171.9	0.00	235
<u>74</u>	NPRI	Slater Steels	319 Sherman Avenue North P.O. Box 2943 HAMILTON ON L8N 3P9	ESE/171.9	0.00	<u>237</u>
74	NPRI	HAMILTON SPECIALTY BAR	319 Sherman Avenue North Hamilton ON L8N3R5	ESE/171.9	0.00	238
74	NPRI	Slater Steels Inc.	319 Sherman Avenue North HAMILTON ON L8N 3R9	ESE/171.9	0.00	<u>240</u>
74	NPRI	Slater Steels Inc.	319 Sherman Avenue North HAMILTON ON L8N 3R9	ESE/171.9	0.00	<u>241</u>
<u>75</u>	GEN	R. DENNINGER LTD.	55 Brant Street Hamilton ON L8L 4C7	NNW/174.9	0.00	<u>242</u>
<u>75</u>	GEN	R. DENNINGER LTD.	55 BRANT STREET HAMILTON ON L8L 4C7	NNW/174.9	0.00	243
<u>75</u>	GEN	R. DENNINGER LTD.	55 Brant Street Hamilton ON L8L 4C7	NNW/174.9	0.00	243
<u>75</u>	GEN	R. DENNINGER LTD.	55 Brant Street Hamilton ON L8L 4C7	NNW/174.9	0.00	243
<u>75</u>	GEN	R. DENNINGER LTD.	55 Brant Street Hamilton ON L8L 4C7	NNW/174.9	0.00	244
<u>75</u>	SCT	Denninger Ltd.	55 Brant St Hamilton ON L8L 4C7	NNW/174.9	0.00	<u>24</u>
<u>76</u>	GEN	Holaco Installations Ltd.	17 McKinstry St Hamilton ON L8L 6C2	N/174.9	0.00	<u>244</u>
<u>77</u>	WWIS		ON	NNE/177.6	0.00	<u>245</u>
<u>78</u>	EBR	Ontario Orthotic Lab Inc.	42 Niagara St Hamilton ON L8L 6A2	NW/180.1	0.00	<u>246</u>
<u>78</u>	EBR	Ontario Orthotic Lab Inc.	42 Niagara Street Hamilton ON L8L 6A2	NW/180.1	0.00	247
78	ECA	Ontario Orthotic Lab Inc.	42 Niagara Street Hamilton ON	NW/180.1	0.00	<u>247</u>

Map Key	DB	Company/Site Name	Address	Dir/Dist (m)	Elev Diff (m)	Page Number
<u>78</u>	EHS		42 Niagara Street Hamilton ON L8L 6A2	NW/180.1	0.00	<u>247</u>
<u>78</u>	GEN	ONTARIO ORTHOTIC LAB INC.	42 NIAGARA ST (rear dock door) HAMILTON ON L8L 6A2	NW/180.1	0.00	247
<u>78</u>	GEN	ONTARIO ORTHOTIC LAB INC.	42 NIAGARA ST (rear dock door) HAMILTON ON L8L 6A2	NW/180.1	0.00	248
<u>78</u>	GEN	ONTARIO ORTHOTIC LAB INC.	42 NIAGARA ST (rear dock door) HAMILTON ON L8L6A2	NW/180.1	0.00	248
<u>78</u>	GEN	ONTARIO ORTHOTIC LAB INC.	42 NIAGARA ST (rear dock door) HAMILTON ON L8L 6A2	NW/180.1	0.00	249
<u>78</u>	GEN	ONTARIO ORTHOTIC LAB INC.	42 NIAGARA ST (rear dock door) HAMILTON ON L8L 6A2	NW/180.1	0.00	249
<u>78</u>	GEN	ONTARIO ORTHOTIC LAB INC.	42 NIAGARA ST (rear dock door) HAMILTON ON L8L 6A2	NW/180.1	0.00	250
<u>78</u>	GEN	ONTARIO ORTHOTIC LAB INC.	42 NIAGARA ST (rear dock door) HAMILTON ON	NW/180.1	0.00	250
<u>78</u>	GEN	ONTARIO ORTHOTIC LAB INC.	42 NIAGARA ST (rear dock door) HAMILTON ON L8L 6A2	NW/180.1	0.00	250
<u>78</u>	VAR	GENERAL CABLE CORPORATION	42 NIAGARA ST HAMILTON ON L8L 6A2	NW/180.1	0.00	<u>251</u>
<u>79</u>	GEN	R. DENNINGER LTD.	55 Brant Street Hamilton ON L8L 4C7	NNW/180.9	0.00	<u>251</u>
<u>79</u>	GEN	R. DENNINGER LTD.	55 Brant Street Hamilton ON	NNW/180.9	0.00	<u>251</u>
80	CA	PHILIP ENTERPRISES INC.	237 BRANT ST. HAMILTON CITY ON L8L 4E1	E/181.6	0.00	252
80	CA	PHILIP ENTERPRISES INC.	237 BRANT ST., YARD #1 HAMILTON CITY ON L8L 4E1	E/181.6	0.00	<u>25</u>
80	CA	PHILIP ENVIRONMENTAL GROUP	237 BRANT STREET HAMILTON CITY ON L8L 4E1	E/181.6	0.00	<u>25</u>
80	CA		237 Brant Street Hamilton ON L8L 4E1	E/181.6	0.00	<u>252</u>
<u>80</u>	EBR	Newalta Corporation	237 Brant Street HAMILTON ON L8L 4E3	E/181.6	0.00	253
80	EHS		237 Brant Street Hamilton ON L8L 4C7	E/181.6	0.00	<u>253</u>
<u>80</u>	GEN	REVOLUTION LANDFILL ACQUISITION GP INC	237 BRANT STREET HAMILTON ON L8L 4E1	E/181.6	0.00	253
80	GEN	PHILIP ENTERPRISES INC.	237 BRANT ST. C/O 52 IMPERIAL ST. HAMILTON ON L8L 4E1	E/181.6	0.00	<u>254</u>
<u>80</u>	GEN	REVOLUTION LANDFILL ACQUISITION GP INC	237 BRANT STREET HAMILTON ON L8L 4E1	E/181.6	0.00	254
80	GEN	PHILIP ENTERPRISES INC.	237 BRANT ST. HAMILTON ON L8L 4E1	E/181.6	0.00	255
<u>80</u>	GEN	NEWALTA CORPORATION	237 BRANT STREET HAMILTON ON L8L 4E1	E/181.6	0.00	255
80	GEN	NEWALTA CORPORATION	237 BRANT STREET HAMILTON ON	E/181.6	0.00	256
<u>80</u>	GEN	PHILIP ENTERPRISES INC.	237 BRANT ST. HAMILTON ON L8L 4E1	E/181.6	0.00	257
80	GEN	PHILIP SERVICES INC.	237 BRANT STREET HAMILTON ON L8L 4E1	E/181.6	0.00	<u>257</u>

Map Key	DB	Company/Site Name	Address	Dir/Dist (m)	Elev Diff (m)	Page Number
80	GEN	NEWALTA CORPORATION	237 BRANT STREET HAMILTON ON	E/181.6	0.00	258
<u>80</u>	GEN	NEWALTA CORPORATION	237 BRANT STREET HAMILTON ON	E/181.6	0.00	259
80	GEN	NEWALTA CORPORATION	237 BRANT STREET HAMILTON ON	E/181.6	0.00	260
<u>80</u>	GEN	NEWALTA INDUSTRIAL SERVICES INC	237 BRANT STREET HAMILTON ON L8L 4E1	E/181.6	0.00	261
80	GEN	NEWALTA CORPORATION	237 BRANT STREET HAMILTON ON L8L 4E1	E/181.6	0.00	<u>262</u>
<u>80</u>	GEN	PHILIP ENTERPRISES INC.	237 BRANT ST. C/O P.O. BOX 423, STN. B	E/181.6	0.00	262
<u>80</u>	GEN	PHILIP ENTERPRISES INC. 31-247	HAMILTON ON L8L 4E1 237 BRANT ST. C/O P.O.BOX 423, DEPOT 1 HAMILTON ON L8L 4E1	E/181.6	0.00	<u>263</u>
<u>80</u>	GEN	PSC INDUSTRIAL SERVICES CANADA INC	237 BRANT STREET HAMILTON ON	E/181.6	0.00	263
80	REC	NEWALTA INDUSTRIAL SERVICES INC.	237 BRANT STREET HAMILTON ON L8L 4E1	E/181.6	0.00	<u>264</u>
<u>80</u>	REC	PHILIP SERVICES INC.	237 BRANT STREET HAMILTON ON L8L 4E1	E/181.6	0.00	265
80	REC	PHILIP ENTERPRISES INC.	237 BRANT STREET HAMILTON ON L8L 4E1	E/181.6	0.00	<u>266</u>
<u>80</u>	REC	PHILIP ENTERPRISES INC.	237 BRANT ST. C/O P.O. BOX 423, STN. B	E/181.6	0.00	266
<u>80</u>	REC	PHILIP ENTERPRISES INC.	HAMILTON ON L8L 4E1 237 BRANT STREET HAMILTON ON L8L 4E1	E/181.6	0.00	<u>267</u>
80	REC	NEWALTA INDUSTRIAL SERVICES INC.	237 BRANT STREET HAMILTON ON	E/181.6	0.00	267
<u>80</u>	REC	PHILIP ENTERPRISES INC.	237 BRANT STREET P.O. BOX 423, STATION B	E/181.6	0.00	<u>268</u>
<u>80</u>	REC	PHILIP ENTERPRISES INC.	HAMILTON ON L8L 4E1 237 BRANT STREET C/O P.O. BOX 423, STN. B	E/181.6	0.00	<u>268</u>
80	REC	NEWALTA INDUSTRIAL SERVICES INC.	HAMILTON ON L8L 4E1 237 BRANT STREET HAMILTON ON	E/181.6	0.00	268
<u>80</u>	REC	NEWALTA INDUSTRIAL SERVICES INC.	237 BRANT STREET HAMILTON ON L8L 4E1	E/181.6	0.00	269
80	REC	NEWALTA INDUSTRIAL SERVICES INC.	237 BRANT STREET HAMILTON ON	E/181.6	0.00	269
<u>80</u>	REC	PHILIP ENTERPRISES INC.	237 BRANT STREET, HAMILTON ON L8L 4E1	E/181.6	0.00	270
80	REC	PHILIP ENTERPRISES INC.	237 BRANT STREET HAMILTON ON L8L 4E1	E/181.6	0.00	270
<u>80</u>	REC	PHILIP ENTERPRISES INC.	237 BRANT STREE, HAMILTON ON L8L 7W2	E/181.6	0.00	271
80	REC	PSC INDUSTRIAL SERVICES CANADA INC.	237 BRANT STREET HAMILTON ON L8L 4E1	E/181.6	0.00	271
<u>80</u>	SPL	PHILIP ENVIRONMENTAL INC.	BRANT ST., OFF SHERMAN AVE. N. MOTOR VEHICLE (OPERATING FLUID)	E/181.6	0.00	<u>27</u>
<u>80</u>	SPL	PHILIP ENTERPRISES	HAMILTON CITY ON 237 BRANTFORD ST. HAMILTON WASTE DISPOSAL SITE. HAMILTON CITY ON	E/181.6	0.00	<u>27</u>

Map Key	DB	Company/Site Name	Address	Dir/Dist (m)	Elev Diff (m)	Page Number
80	WDS	Newalta Industrial Services Inc.	237 Brant St Hamilton ON	E/181.6	0.00	272
<u>80</u>	WDS		237 Brant Street Hamilton ON L8L 4E1	E/181.6	0.00	<u>273</u>
80	WDS	Newalta Industrial Services Inc.	237 Brant St Hamilton City ON L8L 4E3	E/181.6	0.00	<u>274</u>
<u>80</u>	WDS	Newalta Industrial Services Inc.	237 Brant St Hamilton ON	E/181.6	0.00	275
80	WDS	Newalta Industrial Services Inc.	237 Brant St Hamilton ON	E/181.6	0.00	<u>275</u>
<u>80</u>	WDS	Newalta Industrial Services Inc.	237 Brant St Hamilton ON	E/181.6	0.00	276
81	WWIS		Hamilton ON	SW/181.7	1.49	<u>277</u>
<u>82</u>	BORE		ON	NE/185.2	-1.18	279
83	WWIS		HAMILTON ON	WNW/186.8	1.00	<u>279</u>
<u>84</u>	BORE		ON	NW/187.8	0.00	281
85	WWIS		ON	NNW/192.0	0.00	282
<u>86</u>	SPL	Newalta Industrial Services Inc.	37 Brant St. NEWALTA <unofficial> Hamilton ON</unofficial>	NNW/195.4	0.00	285
87	WWIS		ON	E/201.6	0.00	285
88	WWIS		ON	SW/202.4	2.00	287
89	BORE		ON	E/203.4	0.00	288
90	SCT	CANADIAN DESMOND- STEPHAN MFG.	252 GIBSON AVE (REAR) HAMILTON ON L8L 6K4	SSE/206.6	0.00	28
<u>91</u>	GEN	Modern Elevator Innovations Inc.	410 Wentworth St N hamilton ON L8L 5W3	WNW/207.7	1.00	289
<u>91</u>	GEN	Modern Elevator Innovations Inc.	410 Wentworth St N hamilton ON L8L 5W3	WNW/207.7	1.00	289
<u>91</u>	GEN	Modern Elevator Innovations Inc.	410 Wentworth St N hamilton ON L8L 5W3	WNW/207.7	1.00	<u>290</u>
<u>91</u>	GEN	Modern Elevator Innovations Inc.	410 Wentworth St N hamilton ON L8L 5W3	WNW/207.7	1.00	<u>290</u>
<u>91</u>	SCT	Modern Elevator Innovations	410 Wentworth St N Hamilton ON L8L 5W3	WNW/207.7	1.00	<u>291</u>
91	SCT	CRAFTCO INDUSTRIES INC.	410 Wentworth St N Hamilton ON L8L 5W3	WNW/207.7	1.00	<u>291</u>
<u>91</u>	SCT	Craftco	410 Wentworth St N Hamilton ON L8L 5W3	WNW/207.7	1.00	<u>291</u>
91	SCT	CRAFTCO INDUSTRIES, INC.	410 WENTWORTH ST N HAMILTON ON L8L 5W3	WNW/207.7	1.00	<u>29</u>
<u>92</u>	SPL	TRANSPORT TRUCK	PRINCESS AND MILTON STREETS. MOTOR VEHICLE (OPERATING FLUID)	SSW/211.7	1.00	<u>29</u>
93	EXP	BOGGS FOUNDRY & MACHINE CO. LTD	HAMILTON CITY ON 275 SHERMAN AV N CITY OF HAMILTON ON	SE/212.4	0.00	292

Map Key	DB	Company/Site Name	Address	Dir/Dist (m)	Elev Diff (m)	Page Number
93	GEN	BROWN BOGGS FOUNDRY&MACHINE CO LTD	275 SHERMAN AVE. NORTH P.O BOX 3004, STATION "B"	SE/212.4	0.00	292
93	GEN	BROWN (OUT OF BUS) 04-335	HAMILTON ON L8L 6N2 275 SHERMAN AVE. NORTH P.O BOX 3004, STATION "B"	SE/212.4	0.00	293
93	GEN	BROWN BOGGS FOUNDRY&MACHINE CO	HAMILTON ON L8L 6N2 275 SHERMAN AVE. NORTH P.O BOX 3004, STATION "B"	SE/212.4	0.00	293
93	SCT	LTD04-335 BROWN BOGGS FOUNDRY & MACHINE	HAMILTON ON L8L 6N2 275 SHERMAN AVE N HAMILTON ON L8L 6N2	SE/212.4	0.00	<u>293</u>
94	BORE		ON	NE/213.3	-0.46	294
<u>95</u>	EHS		42 Niagara Street Hamilton ON L8L 6A2	NW/214.3	0.24	294
95	WWIS		HAMILTON ON	NW/214.3	0.24	294
96	WDSH		Burlington & Birch HAMILTON ON	NNE/217.6	0.00	296
<u>97</u>	GEN	STOLK MACHINE SHOP	400 WENTWORTH STREET NORTH HAMILTON ON L8L 5X6	W/221.6	1.00	297
97	GEN	WILKINSON AND KOMPASS LIMITED	400 WENTWORTH STREET NORTH HAMILTON ON L8L 5W3	W/221.6	1.00	297
<u>97</u>	GEN	WILKINSON AND KOMPASS LIMITED 42-182	400 WENTWORTH STREET NORTH HAMILTON ON L8L 5W3	W/221.6	1.00	297
97	GEN	WILKINSON AND KOMPASS LIMITED	400 WENTWORTH STREET NORTH HAMILTON ON L8L 5X6	W/221.6	1.00	297
<u>97</u>	GEN	Modern Elevator Innovations Inc.	400 Wentworth St N hamilton ON L8L 5W3	W/221.6	1.00	298
97	SCT	ADVANTAGE STEEL PROCESSING INC	400 Wentworth St N Hamilton ON L8L 5W3	W/221.6	1.00	298
<u>97</u>	SCT	Main Steel	400 Wentworth St N Unit A Hamilton ON L8L 5W3	W/221.6	1.00	298
97	SCT	Stoney Creek Mould Inc.	400 Wentworth St N Hamilton ON L8L 5W3	W/221.6	1.00	299
98	WWIS		ON	E/224.7	0.00	299
<u>99</u>	GEN	DENNIS ALFRED RODGERS SALVAGE	61 PRINCESS STREET HAMILTON ON L8L 3K8	SSE/227.0	0.00	302
99	GEN	DENNIS ALFRED RODGERS SALVAGE	61 PRINCESS STREET HAMILTON ON L8L 3K8	SSE/227.0	0.00	302
<u>99</u>	GEN	DENNIS ALFRED RODGERS SALVAGE 12-135	61 PRINCESS STREET HAMILTON ON L8L 3K8	SSE/227.0	0.00	302
100	SPL	Brander Truck <unofficial></unofficial>	777 Brant St. Hamilton ON	E/227.5	0.00	302
<u>101</u>	SPL	PHILIP ENTERPRISES	BURLINGTON AND BIRCH OR SHERMAN HAMILTON WASTE DISPOSAL SITE.	NE/227.7	0.00	30
<u>101</u>	SPL	TRANSPORT TRUCK	HAMILTON CITY ON BURLINGTON AT BIRCH MOTOR VEHICLE (OPERATING FLUID)	NE/227.7	0.00	30
102	ANDR	Burlington & Birch Dump	HAMILTON CITY ON Hamilton ON L8L	NNE/230.5	0.00	30
103	GEN	ORMOND INDUSTRIAL TOOLS LIMITED	41 NIAGARA STREET HAMILTON ON	NW/232.4	1.00	304

Map Key	DB	Company/Site Name	Address	Dir/Dist (m)	Elev Diff (m)	Page Number
103	GEN	ORMOND INDUSTRIAL TOOLS LIMITED	41 NIAGARA STREET HAMILTON ON L8L 6A3	NW/232.4	1.00	304
<u>104</u>	GEN	ORMOND INDUSTRIAL TOOLS LIMITED	41 NIAGARA STREET HAMILTON ON L8L 6A3	NW/236.2	1.00	305
104	GEN	ORMOND INDUSTRIAL TOOLS LIMITED	41 NIAGARA STREET HAMILTON ON L8L 6A3	NW/236.2	1.00	305
<u>104</u>	GEN	ORMOND INDUSTRIAL TOOLS LIMITED	41 NIAGARA STREET HAMILTON ON L8L 6A3	NW/236.2	1.00	305
104	GEN	ORMOND INDUSTRIAL TOOLS LIMITED	41 NIAGARA STREET HAMILTON ON L8L 6A3	NW/236.2	1.00	306
104	GEN	ORMOND INDUSTRIAL TOOLS LTD.	41 NIAGARA STREET HAMILTON ON L8L 6A3	NW/236.2	1.00	306
104	GEN	ORMOND INDUSTRIAL TOOLS LIMITED	41 NIAGARA STREET HAMILTON ON L8L 6A3	NW/236.2	1.00	306
104	GEN	ORMOND INDUSTRIAL TOOLS LIMITED	41 NIAGARA STREET HAMILTON ON L8L 6A3	NW/236.2	1.00	307
104	SCT	Bolton Services	41 Niagara St Hamilton ON L8L 6A3	NW/236.2	1.00	307
104	SCT	Bolton Services	41 Niagara St Hamilton ON L8L 6A3	NW/236.2	1.00	307
105	BORE		ON	NNW/237.4	0.00	308
106	GEN	ORMOND INDUSTRIAL TOOLS LTD.	622 BURLINGTON ST. E. PO BOX 465 STN B.	N/237.7	0.00	308
<u>106</u>	GEN	ORMOND (OUT OF BUS) 29-424	HAMILTON-WENTHWORTH ON L8L 7V6 622 BURLINGTON ST. E. PO BOX 465 STN B.	N/237.7	0.00	309
<u>107</u>	EXP	CARTER WELDING SUPPLIES	HAMILTON-WENTHWORTH ON L8L 7V6 605 BURLINGTON ST E HAMILTON ON	NE/239.7	0.01	309
107	EXP	CARTER WELDING SUPPLIES	605 BURLINGTON ST E HAMILTON ON	NE/239.7	0.01	309
108	RST	RUDY'S AUTO SERVICE	95 EARL ST HAMILTON ON L8L 6L4	SSE/241.2	0.00	309
<u>109</u>	NPRI	Philip Enterprises Inc.	1579 Burlington Street East Hamilton ON L8H 3L2	ENE/242.9	0.00	310
110	WWIS		HAMILTON ON	WSW/245.6	1.11	310
<u>111</u>	CA	Siemens Power Generation	30 Milton Avenue Hamilton ON L8L 6E6	SSW/247.4	1.00	312
111	CA	WESTINGHOUSE CANADA INC.	30 MILTON AVE., LOT 10/CONC. 1 HAMILTON CITY ON L8L 6E6	SSW/247.4	1.00	<u>31</u>
<u>111</u>	CA		30 Milton Avenue Hamilton ON L8L 6E6	SSW/247.4	1.00	313
111	CA	WESTINGHOUSE CANADA INC.	30 MILTON AVENUE HAMILTON CITY ON L8L 6E6	SSW/247.4	1.00	<u>31</u>
<u>111</u>	CA	WESTINGHOUSE CANADA INC.(PGC DIV.)	30 MILTON AVENUE HAMILTON CITY ON L8L 6E6	SSW/247.4	1.00	<u>31</u>
111	CA	WESTINGHOUSE CANADA INC.	30 MILTON AVENUE HAMILTON CITY ON L8L 6E6	SSW/247.4	1.00	314
<u>111</u>	EBR	Siemens Westinghouse Inc.	30 Milton Avenue HAMILTON ON L8L 6E6	SSW/247.4	1.00	314

Map Key	DB	Company/Site Name	Address	Dir/Dist (m)	Elev Diff (m)	Page Number
111	EBR	Siemens Power Generation	30 Milton Avenue Hamilton ON L8L 6E6	SSW/247.4	1.00	314
<u>111</u>	EBR	Siemens Canada Limited	30 Milton Avenue Hamilton ON L8L 6E6	SSW/247.4	1.00	315
111	EHS		30 Milton Avenue Hamilton ON L8L 6E6	SSW/247.4	1.00	315
<u>111</u>	EHS		30 Milton Way Hamilton ON L8L 6E6	SSW/247.4	1.00	315
111	GEN	SIEMENS CANADA LIMITED	30 Milton Ave HAMILTON ON L8L 6E6	SSW/247.4	1.00	315
<u>111</u>	GEN	Siemens Canada Limited	30 Milton Avenue Hamilton ON	SSW/247.4	1.00	317
111	GEN	SIEMENS WESTINGHOUSE Inc.	30 MILTON AVENUE HAMILTON ON L8N 3K2	SSW/247.4	1.00	317
<u>111</u>	GEN	SIEMENS CANADA LIMITED	30 Milton Ave HAMILTON ON L8L 6E6	SSW/247.4	1.00	318
111	GEN	WESTINGHOUSE CANADA INC.	TURBINE & GENERATOR DIV. 30 MILTON AVE. HAMILTON ON L8L 6E6	SSW/247.4	1.00	319
111	GEN	Siemens Canada Limited Siemens Real Estate	30 Milton ON Lot 6E6 Hamilton ON	SSW/247.4	1.00	<u>319</u>
<u>111</u>	GEN	WESTINGHOUSE CANADA INC. 42-028	30 MILTON AVENUE HAMILTON ON L8N 3K2	SSW/247.4	1.00	<u>319</u>
111	GEN	WESTINGHOUSE CANADA INC	30 MILTON AVENUE HAMILTON ON L8N 3K2	SSW/247.4	1.00	320
<u>111</u>	GEN	WESTINGHOUSE SEE&USE ON0187110 42-319	TURBINE & GENERATOR DIV. 30 MILTON AVE.	SSW/247.4	1.00	<u>321</u>
<u>111</u>	GEN	WESTINGHOUSE SEE&USE ON0187110	HAMILTON ON L8L 6E6 TURBINE & GENERATOR DIV. 30 MILTON AVE. HAMILTON ON L8L 6E6	SSW/247.4	1.00	322
<u>111</u>	GEN	WESTINGHOUSE CANADA (SEE&USE ON0187110)	TURBINE & GENERATOR DIVISION 30 MILTON AVENUE HAMILTON ON L8L 6E6	SSW/247.4	1.00	322
<u>111</u>	GEN	SIEMENS CANADA LIMITED	30 Milton Ave HAMILTON ON L8L 6E6	SSW/247.4	1.00	322
111	GEN	SIEMENS WESTINGHOUSE	30 MILTON AVENUE HAMILTON ON L8N 3K2	SSW/247.4	1.00	323
111	GEN	WESTINGHOUSE CANADA INC.	30 MILTON AVE. HAMILTON ON L8L 6E6	SSW/247.4	1.00	325
<u>111</u>	GEN	SIEMENS CANADA LIMITED	30 Milton Ave HAMILTON ON L8L 6E6	SSW/247.4	1.00	325
111	GEN	SIEMENS CANADA LIMITED	30 Milton Ave HAMILTON ON L8L 6E6	SSW/247.4	1.00	326
<u>111</u>	GEN	WESTINGHOUSE CANADA INC.	30 MILTON AVE. P.O. BOX 2510, STN A HAMILTON ON L8L 6E6	SSW/247.4	1.00	328
111	NPCB	SIEMENS WESTINGHOUSE INC.	PO BOX2510 30 MILTON AVENUE HAMILTON ON L8L 6E6	SSW/247.4	1.00	329
<u>111</u>	NPCB	WESTINGHOUSE CANADA INC.	BOX 510; 30 MILTON AVENUE HAMILTON ON L8L 6E6	SSW/247.4	1.00	<u>33</u>
111	NPCB	SIEMENS WESTINGHOUSE	BOX 2510 30 MI L TON ST. HAMILTON ON L8L 6E6	SSW/247.4	1.00	333
<u>111</u>	NPCB	SIEMENS WESTINGHOUSE INC.	30 MILTON AVENUE P. O. BOX 2510 Hamilton ON L8L 6E6	SSW/247.4	1.00	333

Map Key	DB	Company/Site Name	Address	Dir/Dist (m)	Elev Diff (m)	Page Number
111	NPCB	WESTINGHOUSE CANADA INC	30 MILTON ST. HAMILTON ON L8L 6E6	SSW/247.4	1.00	<u>33</u>
<u>111</u>	NPCB	WESTINGHOUSE CANADA INC	30 MILTON ST. MILTON ST. HAMILTON ON L8L 6E6	SSW/247.4	1.00	335
111	NPRI	Westinghouse Canada Inc.	30 Milton Ave. PO Box 2510 Hamilton ON L8N 3K2	SSW/247.4	1.00	336
<u>111</u>	NPRI	SIEMENS CANADA LIMITED	30 MILTON Avenue c/o P.O. Box 2510 Hamilton ON L8N3K2	SSW/247.4	1.00	336
111	NPRI	Westinghouse Canada Inc. Power Generation	30 Milton Avenue P.O. Box 2510 Hamilton ON L8N 3K2	SSW/247.4	1.00	338
<u>111</u>	NPRI	SIEMENS CANADA LIMITED	30 MILTON Avenue c/o P.O. Box 2510 Hamilton ON L8N3K2	SSW/247.4	1.00	338
111	NPRI	WESTINGHOUSE CANADA INC. POWER GENERATION	30 MILTON AVENUE P.O. BOX 2510 HAMILTON ON L8N 3K2	SSW/247.4	1.00	338
<u>111</u>	NPRI	SIEMENS WESTINGHOUSE	30 Milton Avenue Hamilton ON L8N 3K2	SSW/247.4	1.00	338
111	NPRI	Siemens-Westinghouse Inc.	30 Milton Ave. PO Box 2510 Hamilton ON L8N 3K2	SSW/247.4	1.00	339
<u>111</u>	NPRI	SIEMENS CANADA LIMITED	30 MILTON Avenue c/o P.O. Box 2510 Hamilton ON L8N3K2	SSW/247.4	1.00	339
111	NPRI	Westinghouse Canada	30 Milton Avenue PO. Box 2510 Hamilton ON L8N 3K2	SSW/247.4	1.00	340
<u>111</u>	NPRI	SIEMENS CANADA LIMITED	30 MILTON Avenue Hamilton ON L8N3K2	SSW/247.4	1.00	340
111	NPRI	SIEMENS CANADA LIMITED	30 MILTON Avenue c/o P.O. Box 2510 Hamilton ON L8N3K2	SSW/247.4	1.00	341
111	NPRI	SIEMENS CANADA LIMITED	30 MILTON Avenue c/o P.O. Box 2510 Hamilton ON L8N3K2	SSW/247.4	1.00	342
111	NPRI	SIEMENS CANADA LTD.	30 MILTON Avenue Hamilton ON L8N3K2	SSW/247.4	1.00	342
111	NPRI	Siemens Westinghouse	30 Milton Ave. Hamilton ON L8N 3K2	SSW/247.4	1.00	342
<u>111</u>	NPRI	SIEMENS CANADA LIMITED	30 MILTON Avenue c/o P.O. Box 2510 Hamilton ON L8N3K2	SSW/247.4	1.00	342
111	NPRI	Siemens Westinghouse	30 Milton Ave. Hamilton ON L8N 3K2	SSW/247.4	1.00	343
<u>111</u>	ОРСВ	WESTINGHOUSE CANADA INC	30 MILTON ST. HAMILTON ON L8N 3K2	SSW/247.4	1.00	343
111	ОРСВ	SIEMENS WESTINGHOUSE	30 MILTON ST. BOX 2510 HAMILTON ON L8N 3K2	SSW/247.4	1.00	344
<u>111</u>	ОРСВ	SIEMENS WESTINGHOUSE	30 MILTON ST. BOX 2510 HAMILTON ON L8N 3K2	SSW/247.4	1.00	344
111	ОРСВ	SIEMENS WESTINGHOUSE	30 MILTON ST. BOX 2510 HAMILTON ON L8N 3K2	SSW/247.4	1.00	344
<u>111</u>	ОРСВ	SIEMENS WESTINGHOUSE	30 MILTON ST. BOX 2510 HAMILTON ON L8N 3K2	SSW/247.4	1.00	345
111	ОРСВ	WESTINGHOUSE CANADA INC	30 MILTON ST. HAMILTON ON L8N 3K2	SSW/247.4	1.00	345
<u>111</u>	SCT	SIEMENS CANADA LIMITED	30 Milton Ave Hamilton ON L8L 6E6	SSW/247.4	1.00	346
111	SCT	WESTINGHOUSE CANADA INC.	30 MILTON AVE HAMILTON ON L8L 6E6	SSW/247.4	1.00	<u>34</u>

Map Key	DB	Company/Site Name	Address	Dir/Dist (m)	Elev Diff (m)	Page Number
111	SCT	Siemens Westinghouse Inc Div. of Siemens Canada Limited.	30 Milton Ave Hamilton ON L8L 6E6	SSW/247.4	1.00	346
<u>111</u>	SCT	SIEMENS WESTINGHOUSE INC.	30 MILTON AVE HAMILTON ON L8L 6E6	SSW/247.4	1.00	<u>34</u>
111	SCT	Siemens Power Generation	30 Milton Ave Hamilton ON L8L 6E6	SSW/247.4	1.00	347
<u>111</u>	SPL	WESTINGHOUSE CANADA INC.	VAPOUR TANK SYSTEM POWER SYSTEMS ON MYLER AVE.	SSW/247.4	1.00	34
<u>111</u>	SPL	WESTINGHOUSE CANADA INC.	HAMILTON CITY ON 30 MILTON AVE. POWER SYSTEMS ON MYLER AVE. HAMILTON CITY ON L8L 6E6	SSW/247.4	1.00	<u>34</u>
112	EBR	Triple Crown Enterprises Ltd.	20 Myler Street Hamilton L8L 0B9 CITY OF HAMILTON ON	SW/247.5	2.00	348
<u>112</u>	ECA	Triple Crown Enterprises Ltd.	20 Myler St Hamilton ON	SW/247.5	2.00	348
112	GEN	AZZ Blenkhorn & Sawle Limited	20 Myler Street 20 Myler Street Hamilton ON	SW/247.5	2.00	348
<u>112</u>	GEN	Triple Crown EnterPrises LTD.	20 MYLER STREET Building R Hamilton ON L8L 6E6	SW/247.5	2.00	348
112	GEN	Triple Crown EnterPrises LTD.	20 MYLER STREET Building R Hamilton ON	SW/247.5	2.00	349
112	GEN	AZZ Blenkhorn & Sawle Limited	20 Myler Street 20 Myler Street Hamilton ON L7L 0B9	SW/247.5	2.00	349
113	WWIS		ON	ESE/247.9	0.00	350
<u>114</u>	BORE		ON	NE/247.9	0.00	350
115	WWIS		HAMILTON ON	SW/248.0	1.45	<u>351</u>

## Executive Summary: Summary By Data Source

#### **ANDR** - Anderson's Waste Disposal Sites

A search of the ANDR database, dated 1860s-Present has found that there are 2 ANDR site(s) within approximately 0.25 kilometers of the project property.

<u>Site</u>	<u>Address</u>	Distance (m)	Map Key
East End Dump	Hamilton ON L8H	0.0	<u>2</u>
Burlington & Birch Dump	Hamilton ON L8L	230.5	102

#### **AUWR** - Automobile Wrecking & Supplies

A search of the AUWR database, dated Oct 31, 2016 has found that there are 6 AUWR site(s) within approximately 0.25 kilometers of the project property.

Site	<u>Address</u>	Distance (m)	Map Key
BRANT HILL RECYCLING	80 BRANT ST HAMILTON ON L8L 4C8	0.0	<u>6</u>
BRANT HILL RECYCLING	80 BRANT ST HAMILTON ON L8L4C8	0.0	<u>6</u>
HOTZ FERROUS INC	171 BRANT ST HAMILTON ON L8L 4C9	67.7	<u>41</u>
HOTZ FERROUS INC	171 BRANT ST HAMILTON ON L8L4C9	67.7	<u>41</u>
HT SCRAP METALS WORLD	APT 300 350 WENTWORTH ST N HAMILTON ON L8L 5W3	168.6	73
HT SCRAP METALS WORLD	350 WENTWORTH ST N UNIT 300 HAMILTON ON L8L5W3	168.6	73

#### **BORE** - Borehole

A search of the BORE database, dated 1875-Jul 2014 has found that there are 22 BORE site(s) within approximately 0.25 kilometers of the project property.

<u>Site</u>	<u>Address</u>	Distance (m)	<u>Map Key</u>
	ON	0.0	4
	ON	0.0	7
	ON	0.0	8

<u>Site</u>	Address	Distance (m)	Map Key
	ON	4.6	<u>11</u>
	ON	4.7	12
	ON	5.3	13
	ON	11.7	<u>15</u>
	ON	25.3	<u>22</u>
	ON	27.1	<u>24</u>
	ON	45.5	32
	ON	52.6	<u>37</u>
	ON	71.3	42
	ON	86.6	<u>44</u>
	ON	87.3	<u>45</u>
	ON	117.9	56
	ON	160.5	<u>67</u>
	ON	185.2	82
	ON	187.8	<u>84</u>
	ON	203.4	<u>89</u>
	ON	213.3	94
	ON	237.4	105
	ON	247.9	114

## **CA** - Certificates of Approval

A search of the CA database, dated 1985-Oct 30, 2011\* has found that there are 24 CA site(s) within approximately 0.25 kilometers of the project property.

<u>Site</u>	<u>Address</u>	Distance (m)	<u>Map Key</u>
	2 Hillyard Street Hamilton ON L8L 8J9	0.0	<u>3</u>
T M Steel Fabrication & Installations Inc.	3 1/2 Hillyard St Hamilton ON L8L 6A9	16.5	18
PHILIP ENTERPRISES INC.	77 & 171 BRANT ST., YARD II HAMILTON CITY ON	17.9	19
City of Hamilton	330 Wentworth St N Hamilton ON L8L 5W2	56.5	38
City of Hamilton	330 Wentworth Street North Hamilton ON L8L 5W2	56.5	<u>38</u>
1036328 Ontario Inc.	9 Hillyard St Hamilton ON L8L 6B2	95.8	<u>48</u>
1036328 Ontario Inc.	9 Hillyard St Hamilton ON L8L 6B2	95.8	48
Amcan Castings Limited	10 Hillyard Street Hamilton ON	111.7	<u>54</u>
	10 Hillyard Street Hamilton ON	111.7	<u>54</u>
R.M. OF HAMILTON-WENTWORTH	BIRCH AVE/BURLINGTON/BRANT STS HAMILTON CITY ON	112.2	<u>55</u>
D'Angelo Auto Body and Painting Limited	1A Gerrard Street Hamilton ON L8L 4E4	148.3	<u>64</u>
CURRIE PRODUCTS LIMITED	350 WENTWORTH STREET N. HAMILTON CITY ON L8L 5W3	168.6	73
Biz Haulage	350 Wentworth North HAMILTON ON	168.6	73
Protective Barriers Inc.	350 Wentworth North Hamilton ON	168.6	<u>73</u>
PHILIP ENTERPRISES INC.	237 BRANT ST. HAMILTON CITY ON L8L 4E1	181.6	<u>80</u>
PHILIP ENTERPRISES INC.	237 BRANT ST., YARD #1 HAMILTON CITY ON L8L 4E1	181.6	<u>80</u>
PHILIP ENVIRONMENTAL GROUP	237 BRANT STREET HAMILTON CITY ON L8L 4E1	181.6	80
	237 Brant Street Hamilton ON L8L 4E1	181.6	80
Siemens Power Generation	30 Milton Avenue Hamilton ON L8L 6E6	247.4	111
WESTINGHOUSE CANADA INC.	30 MILTON AVE., LOT 10/CONC. 1 HAMILTON CITY ON L8L 6E6	247.4	111
	30 Milton Avenue Hamilton ON L8L 6E6	247.4	<u>111</u>
WESTINGHOUSE CANADA INC.	30 MILTON AVENUE HAMILTON CITY ON L8L 6E6	247.4	111
WESTINGHOUSE CANADA INC.(PGC DIV.)	30 MILTON AVENUE HAMILTON CITY ON L8L 6E6	247.4	111

#### **COAL** - Inventory of Coal Gasification Plants and Coal Tar Sites

A search of the COAL database, dated Apr 1987 and Nov 1988\* has found that there are 1 COAL site(s) within approximately 0.25 kilometers of the project property.

Site	<u>Address</u>	Distance (m)	<u>Map Key</u>
Currie Products Ltd.	350 Wentworth St. N. at Rosemary Avenue Hamilton ON L8L 5W3	168.6	<u>73</u>

### **EASR** - Environmental Activity and Sector Registry

A search of the EASR database, dated Nov 30, 2016 has found that there are 1 EASR site(s) within approximately 0.25 kilometers of the project property.

Site	<u>Address</u>	Distance (m)	<u>Map Key</u>
886482 ONTARIO INC.	5 HILLYARD ST HAMILTON ON L8L 6A9	37.6	28

#### **EBR** - Environmental Registry

A search of the EBR database, dated Nov 30, 2016 has found that there are 23 EBR site(s) within approximately 0.25 kilometers of the project property.

Site	Address	Distance (m)	Map Key
Welco Castings (1993) Inc	2 Hillyard Street HAMILTON ON L8L 8J9	0.0	<u>3</u>
ZBX Hamilton Inc. and Dreher Investments (Hamilton I), Inc.	80 Brant St Hamilton ON L8L 4C8	0.0	<u>6</u>
Hotz Environmental Services Inc.	6 Hillyard Street Hamilton ON	8.4	<u>14</u>
Plaza Integrated Environmental Ltd	3 Hillyard St City of Hamilton ON L8L 6A9	14.4	<u>16</u>
Plaza Integrated Environments Ltd.	3 Hillyard Street Hamilton ON L8L 6A9	14.4	<u>16</u>
Unique Laminated Kitchens Ltd.	3 Hillyard Street Hamilton CITY OF HAMILTON ON	44.9	31
Amcan Castings Limited	9 Hillyard Street HAMILTON ON L8L 6B2	95.8	48
1036328 Ontario Inc.	9 Hillyard Street Hamilton ON L8L 6B2	95.8	48
Amcan Castings Limited	10 Hillyard Street Hamilton ON L8L 7X3	111.7	<u>54</u>

Site	Address	Distance (m)	Map Key
Amcan Castings Limited	10 Hillyard Street City of Hamilton ON	111.7	<u>54</u>
Amcan Castings Limited	10 Hillyard Street HAMILTON ON L8L 7X3	111.7	<u>54</u>
D'Angelo Auto Body and Painting Limited	1A Gerrard Street Hamilton ON L8L 4E4	148.3	64
Hamilton Specialty Bar (2007) Inc.	319 Sherman Street North Hamilton ON	164.0	<u>70</u>
Hamilton Specialty Bar (2007) Inc.	319 Sherman Street North Hamilton L8N 3R5 CITY OF HAMILTON	164.0	<u>70</u>
Protective Barriers Inc.	ON 350 Wentworth North Hamilton ON	168.6	<u>73</u>
Ontario Galvanizing Inc.	350 Wentworth Street North Hamilton ON L8L 5W3	168.6	<u>73</u>
Ontario Orthotic Lab Inc.	42 Niagara Street Hamilton ON L8L 6A2	180.1	78
Ontario Orthotic Lab Inc.	42 Niagara St Hamilton ON L8L 6A2	180.1	78
Newalta Corporation	237 Brant Street HAMILTON ON L8L 4E3	181.6	80
Siemens Power Generation	30 Milton Avenue Hamilton ON L8L 6E6	247.4	<u>111</u>
Siemens Canada Limited	30 Milton Avenue Hamilton ON L8L 6E6	247.4	<u>111</u>
Siemens Westinghouse Inc.	30 Milton Avenue HAMILTON ON L8L 6E6	247.4	111
Triple Crown Enterprises Ltd.	20 Myler Street Hamilton L8L 0B9 CITY OF HAMILTON ON	247.5	112

## **ECA** - Environmental Compliance Approval

A search of the ECA database, dated Nov 30, 2016 has found that there are 4 ECA site(s) within approximately 0.25 kilometers of the project property.

Order No: 20161213053

<u>Site</u>	<u>Address</u>	Distance (m)	<u>Map Key</u>
333678 Ontario Inc. operating as Unique Cabinet Concepts	3 Hillyard St Hamilton ON	44.9	31
City of Hamilton	330 Wentworth Street North City of Hamilton ON L8L 5W2	72.4	43
Ontario Orthotic Lab Inc.	42 Niagara Street Hamilton ON	180.1	78
Triple Crown Enterprises Ltd.	20 Myler St Hamilton ON	247.5	<u>112</u>

## **EHS** - ERIS Historical Searches

A search of the EHS database, dated 1999-Aug 2016 has found that there are 16 EHS site(s) within approximately 0.25 kilometers of the project property.

Site	<u>Address</u>	Distance (m)	Map Key
	3 Hillyard St Hamilton ON L8L6A9	14.4	<u>16</u>
	1 Hillyard Street Hamilton ON L8L 6A9	19.8	<u>20</u>
	5 Hillyard Street Hamilton ON L8L 6A9	37.6	28
	6 Mckinstry Street Hamilton ON	46.0	33
	6 Mckinstry Street Hamilton ON	46.0	33
	6 Mckinstry St Hamilton ON L8L6C1	46.0	33
	77-171 Brant St Hamilton ON L8L 4C9	67.7	<u>41</u>
	9 Hillyard St Hamilton ON L8L6B2	105.9	<u>51</u>
	9 and 10 Hillyard St. Hamilton ON	110.9	<u>53</u>
	680 Burlington St E Hamilton ON L8L4J8	147.0	63
	680 Burlington St E Hamilton ON L8L4J8	163.1	<u>69</u>
	42 Niagara Street Hamilton ON L8L 6A2	180.1	78
	237 Brant Street Hamilton ON L8L 4C7	181.6	<u>80</u>
	42 Niagara Street Hamilton ON L8L 6A2	214.3	<u>95</u>
	30 Milton Way Hamilton ON L8L 6E6	247.4	111
	30 Milton Avenue Hamilton ON L8L 6E6	247.4	111

## **EXP** - List of TSSA Expired Facilities

A search of the EXP database, dated Oct 31, 2016 has found that there are 11 EXP site(s) within approximately 0.25 kilometers of the project property.

<u>Site</u>	<u>Address</u>	Distance (m)	<u>Map Key</u>
PHILIP ENTERPRISES INC	171 BRANT ST HAMILTON ON	67.7	41
PHILIP ENTERPRISES INC	171 BRANT ST HAMILTON ON L8L 4C9	67.7	<u>41</u>

<u>Site</u>	<u>Address</u>	Distance (m)	<u>Map Key</u>
PHILIP ENTERPRISES INC	171 BRANT ST HAMILTON ON L8L 4C9	67.7	<u>41</u>
PHILIP ENTERPRISES INC	171 BRANT ST HAMILTON ON L8L 4C9	67.7	41
PHILIP ENTERPRISES INC	171 BRANT ST HAMILTON ON	67.7	41
PHILIP ENTERPRISES INC	171 BRANT ST HAMILTON ON	67.7	41
PHILIP ENTERPRISES INC	171 BRANT ST HAMILTON ON	67.7	<u>41</u>
PHILIP ENTERPRISES INC	171 BRANT ST HAMILTON ON	67.7	<u>41</u>
BOGGS FOUNDRY & MACHINE CO. LTD	275 SHERMAN AV N CITY OF HAMILTON ON	212.4	93
CARTER WELDING SUPPLIES	605 BURLINGTON ST E HAMILTON ON	239.7	107
CARTER WELDING SUPPLIES	605 BURLINGTON ST E HAMILTON ON	239.7	107

## **FST** - Fuel Storage Tank

A search of the FST database, dated Oct 31, 2016 has found that there are 4 FST site(s) within approximately 0.25 kilometers of the project property.

<u>Site</u>	<u>Address</u>	Distance (m)	<u>Map Key</u>
BOILER & PUMP MARINA WORKS LTD	3 HILLYARD ST HAMILTON ON L8L 6A9	44.9	<u>31</u>
PHILIP ENTERPRISES INC	171 BRANT ST HAMILTON ON L8L 4C9	67.7	<u>41</u>
AIR LIQUIDE CANADA INC	680 BURLINGTON ST E HAMILTON ON L8L 4J8	163.1	<u>69</u>
AIR LIQUIDE CANADA INC	680 BURLINGTON ST E HAMILTON ON L8L 4J8	163.1	<u>69</u>

## FSTH - Fuel Storage Tank - Historic

A search of the FSTH database, dated Pre-Jan 2010\* has found that there are 8 FSTH site(s) within approximately 0.25 kilometers of the project property.

Site	<u>Address</u>	Distance (m)	<u>Map Key</u>
BOILER & PUMP MARINA WORKS LTD	3 HILLYARD ST HAMILTON ON L8L 6A9	14.4	<u>16</u>
BOILER & PUMP MARINA WORKS LTD	3 HILLYARD ST HAMILTON ON L8L 6A9	14.4	16
CITY OF HAMILTON DIRECTOR, FLEET SERVICES	330 WENTWORTH ST N HAMILTON ON L8L 5W2	56.5	<u>38</u>

Site	Address	Distance (m)	Map Key
CITY OF HAMILTON DIRECTOR, FLEET SERVICES	330 WENTWORTH ST N HAMILTON ON L8L 5W2	56.5	<u>38</u>
PHILIP ENTERPRISES INC	171 BRANT ST HAMILTON ON L8L 4C9	67.7	41
PHILIP ENTERPRISES INC	171 BRANT ST HAMILTON ON L8L 4C9	67.7	41
AIR LIQUIDE CANADA INC	680 BURLINGTON ST E HAMILTON ON L8L 4J8	163.1	<u>69</u>
AIR LIQUIDE CANADA INC	680 BURLINGTON ST E HAMILTON ON L8L 4J8	163.1	<u>69</u>

## **GEN** - Ontario Regulation 347 Waste Generators Summary

A search of the GEN database, dated 1986-Sep 2016 has found that there are 195 GEN site(s) within approximately 0.25 kilometers of the project property.

<u>Site</u>	<u>Address</u>	Distance (m)	Map Key
Duke Electric Ltd	2 Hillyard Street Hamilton ON L8L 7W7	0.0	<u>3</u>
NIAGARA PAINT & CHEMICAL COMPNAY LIMITED	2 HILLYARD STREET HAMILTON ON L8L 8J9	0.0	<u>3</u>
1521020 ONTARIO INC	2 HILLLYARD STREET HAMILTON ON L8L8J9	0.0	<u>3</u>
Duke Electric Ltd	2 Hillyard Street Hamilton ON L8L 7W7	0.0	3
Duke Electric Ltd	2 Hillyard Street Hamilton ON L8L 7W7	0.0	3
NIAGARA PAINT & CHEMICAL CO LTD 28-008	2 HILLYARD ST P.O. BOX 402, STATION "B" HAMILTON ON L8L 8J9	0.0	<u>3</u>
NIAGARA PAINT & CHEMICAL CO LTD	2 HILLYARD ST P.O. BOX 402, STATION "B" HAMILTON ON L8L 8J9	0.0	<u>3</u>
1521020 ONTARIO INC	2 HILLLYARD STREET HAMILTON ON L8L8J9	0.0	3
Duke Electric Ltd	2 Hillyard Street Hamilton ON L8L 7W7	0.0	<u>3</u>
Duke Electric Ltd	2 Hillyard Street Hamilton ON	0.0	3
LAX IRON & STEEL LIMITED 24- 244	80 BRANT STREET HAMILTON ON L8L 4C8	0.0	<u>6</u>
LAX IRON & STEEL LIMITED	80 BRANT STREET HAMILTON ON L8L 4C8	0.0	<u>6</u>
Hotz Environmental Services Inc.	6 Hillyard Street Hamilton ON	8.4	14
Hotz Environmental Services Inc.	6 Hillyard Street Hamilton ON	8.4	14

Site	Address	Distance (m)	Map Key
Envirosystems Incorporated	6 Hillyard Street Hamilton ON L8L 6D4	8.4	<u>14</u>
Hotz Environmental Services Inc.	6 Hillyard Street Hamilton ON	8.4	14
Plaza Integrated Environments Ltd.	3 Hillyard Street Hamilton ON L8L 6A9	14.4	<u>16</u>
Plaza Integrated Indusdtries Ltd.	3 Hillyard Street Hamilton ON L8L 6A9	14.4	<u>16</u>
GSW HEATING PRODUCTS CO.	DIVISION OF GSW INC. 281 BIRCH AVENUE HAMILTON ON L8L 7X6	22.4	<u>21</u>
GSW HEATING PRODUCTS CO., A DIVISION OF	281 BIRCH AVENUE HAMILTON ON	22.4	<u>21</u>
GSW HEATING PRODUCTS CO. 17-094	DIVISION OF GSW INC. 281 BIRCH AVENUE HAMILTON ON L8L 7X6	22.4	<u>21</u>
GSW BUILDING PRODUCTS CO.	DIVISION OF GSW INC. 281 BIRCH AVENUE HAMILTON ON L8L 7X6	22.4	<u>21</u>
GSW HEATING PRODUCTS CO.	281 BIRCH AVENUE HAMILTON ON L8L 7X6	22.4	<u>21</u>
GEORGE F. PETTINOS (CANADA) LTD.	70 BRANT STREET HAMILTON ON L8L 4C8	25.6	<u>23</u>
333678 Ontario Inc	3 hillyard Strret Hamilton ON L8L 6A9	44.9	31
333678 Ontario Inc	3 hillyard Strret Hamilton ON	44.9	<u>31</u>
HAMILTON STREET RAILWAY COMPANY LIMITED	330 WENTWORTH STREET NORTH HAMILTON ON L8L 5W2	56.5	38
Disabled and Region Trasit System	330 Wentworth St. N. Hamilton ON L8L 5W2	56.5	<u>38</u>
CITY OF HAMILTON	330 WENTWORTH ST. NORTH HAMILTON ON L8L 5W2	56.5	<u>38</u>
HAMILTON (SEE&USE ON0093703)	330 WENTWORTH STREET NORTH HAMILTON ON L8L 5W2	56.5	38
CITY OF HAMILTON	330 WENTWORTH ST. NORTH HAMILTON ON L8L 5W2	56.5	38
HAMILTON (SEE&USE ON0093703) 19-269	330 WENTWORTH STREET NORTH HAMILTON ON L8L 5W2	56.5	38
Disabled and Region Trasit System	330 Wentworth St. N. Hamilton ON L8L 5W2	56.5	38
Disabled and Region Trasit System	330 Wentworth St. N. Hamilton ON L8L 5W2	56.5	<u>38</u>
CITY OF HAMILTON	330 WENTWORTH ST. NORTH 2ND FLOOR HAMILTON ON L8L 5W2	56.5	38
HAMILTON STREET RAILWAY COMPANY	LIMITED 330 WENTHWORTH STREET NORTH HAMILTON ON L8L 5V2	56.5	38
HAMILTON, CITY OF	330 WENTWORTH STREET NORTH HAMILTON ON L8L 5W2	56.5	38

Site	<u>Address</u>	Distance (m)	Map Key
CITY OF HAMILTON	330 WENTWORTH ST. NORTH 2ND FLOOR HAMILTON ON L8L 5W2	56.5	<u>38</u>
HAMILTON, CORPORATION OF THE CITY OF	330 WENTWORTH STREET NORTH FLEET SERVICES SECTION	56.5	38
HAMILTON (SEE & USE ON0062441)Y LIMITED	HAMILTON ON L8L 5W2 330 WENTWORTH STREET NORTH HAMILTON ON L8L 5W2	56.5	38
HAMILTON, CORPORATION OF THE CITY OF	330 WENTWORTH STREET NORTH HAMILTON ON L8L 5W2	56.5	38
CITY OF HAMILTON	330 WENTWORTH ST. NORTH 2ND FLOOR	56.5	38
HAMILTON STREET RAILWAY	HAMILTON ON L8L 5W2 330 WENTWORTH ST. N. HAMILTON ON L8L 5W2	56.5	38
CANADIAN WASTE SERVICES INC.	77 BRANT STREET HAMILTON ON	59.4	39
PHILIP ENTERPRISES INC. 30- 537	77 BRANT STREET C/O P.O. BOX 423 DEPOT 1	59.4	<u>39</u>
WASTE MANAGEMENT OF CANADA CORPORATION	HAMILTON ON L8L 7W2 77 BRANT STREET HAMILTON ON	59.4	<u>39</u>
PHILIP ENTERPRISES INC.	77 BRANT STREET HAMILTON ON L8L 4C9	59.4	<u>39</u>
CANADIAN WASTE SERVICES OF ONTARIO INC.	77 BRANT STREET HAMILTON ON	59.4	<u>39</u>
PHILIP ENTERPRISES INC.(NON-HAZ.SOLID)	77 BRANT ST C/O P.O. BOX 423, STN. B HAMILTON ON L8L 7W2	59.4	39
PHILIP (SEE & USE ON2160000) 30-537	77 BRANT STREET C/O P.O. BOX 423 DEPOT 1	59.4	<u>39</u>
JOHN KENYON LTD.	HAMILTON ON L8L 7W2 54 MUNROE AVENUE HAMILTON ON L8L 3V7	65.7	<u>40</u>
JOHN KENYON LTD.	54 Munroe Street Hamilton ON L8L 3V7	65.7	40
JOHN KENYON LTD.	54 Munroe Street Hamilton ON L8L 3V7	65.7	<u>40</u>
JOHN KENYON LTD.	54 Munroe Street Hamilton ON L8L 3V7	65.7	<u>40</u>
JOHN KENYON LTD. 22-386	54 MUNROE AVENUE HAMILTON ON L8L 3V7	65.7	40
JOHN KENYON LTD.	54 Munroe Street Hamilton ON L8L 3V7	65.7	40
JOHN KENYON LTD.	54 Munroe Street Hamilton ON L8L 3V7	65.7	40
JOHN KENYON LTD.	54 Munroe Street Hamilton ON L8L 3V7	65.7	<u>40</u>
JOHN KENYON LTD.	54 Munroe Street Hamilton ON	65.7	<u>40</u>
JOHN KENYON LTD.	54 Munroe Street Hamilton ON L8L 3V7	65.7	40

<u>Site</u>		<u>Address</u>	Distance (m)	Map Key
PHILIP (OUT OF BUS)	30-538	171 BRANT STREET HAMILTON ON L8L 4C9	67.7	<u>41</u>
PHILIP ENTERPRISES INC.		171 BRANT STREET HAMILTON ON L8L 4C9	67.7	41
WESTGLEN INTERNATIONAL SYSTEMS		WESTGLEN TRUCK SYSTEMS 171 BRANT ST.	67.7	41
WESTGLEN (OUT OF BUS)		HAMILTON ON L8L 4C9 WESTGLEN TRUCK SYSTEMS 171 BRANT ST.	67.7	41
WESTGLEN INTERNATIONAL SYSTEMS 42-187		HAMILTON ON L8L 4C9 WESTGLEN TRUCK SYSTEMS 171 BRANT ST.	67.7	41
AMCAN CASTINGS, A DIVISIO	N OF	HAMILTON ON L8L 4C9 9 HILLYARD STREET HAMILTON ON L8L 6B2	95.8	48
AMCAN CASTINGS LTD.		9 HILLYARD STREET HAMILTON ON L8L 6B2	95.8	48
TRITECH (SEE & USE ON2559	9901)	9 HILLYARD STREET HAMILTON ON L8L 6B2	95.8	<u>48</u>
AMCAN (SEE & USE ON24500	01)	9 HILLYARD STREET HAMILTON ON L8L 6B2	95.8	<u>48</u>
TRITECH PRECISION INC.		9 HILLYARD STREET HAMILTON ON L8L 6B2	95.8	<u>48</u>
400 Wentworth Inc. c/o Marel R Estate	eal	44 Munroe Hamilton ON L8L 3V7	109.4	<u>52</u>
LEC STEEL & WIRE INC. 930	24-	44 MUNROE STREET, UNIT 9 HAMILTON ON L8L 3V7	109.4	<u>52</u>
LEC STEEL & WIRE INC.		44 MUNROE STREET, UNIT 9 HAMILTON ON L8L 3V7	109.4	<u>52</u>
AMCAN CASTINGS, A DIV. OF	:	10 HILLYARD STREET HAMILTON ON	111.7	<u>54</u>
AMCAN CASTINGS , A DIV. OI	F	10 HILLYARD STREET HAMILTON ON L8L 6B1	111.7	<u>54</u>
AMCAN CA(SEE & USE ON25	59905)	10 HILLYARD STREET HAMILTON ON L8L 6B1	111.7	<u>54</u>
AMCAN CASTINGS LTD.		P.O. BOX 446, STATION "B" 10 HILLYARD STREET	111.7	<u>54</u>
AMCAN CASTINGS LTD. 160	03-	HAMILTON ON L8L 7X3 10 HILLYARD STREET HAMILTON ON L8L 7X3	111.7	<u>54</u>
AMCAN CASTINGS LTD. 160	03-	P.O. BOX 446, STATION "B" 10 HILLYARD STREET	111.7	<u>54</u>
AMCAN CASTINGS LTD		HAMILTON ON L8L 7X3 10 HILLYARD STREET HAMILTON ON L8L 7X3	111.7	<u>54</u>
AMCAN CASTINGS LIMITED		10 HILLYARD STREET HAMILTON ON L8L 7X3	111.7	<u>54</u>
AMCAN CASTINGS LTD		10 HILLYARD STREET HAMILTON ON L8L 6B1	111.7	<u>54</u>
F BASS		16 McKINSTRY STREET HAMILTON ON L8L 6C1	122.7	<u>57</u>

Site F BASS		Address  16 McKINSTRY STREET HAMILTON ON L8L 6C1	<u>Distance (m)</u> 122.7	<u>Map Key</u> <u>57</u>
646667 Ontario Limited		16 McKinstry Street Hamilton ON L8L 6C1	122.7	<u>57</u>
F BASS		16 McKINSTRY STREET HAMILTON ON	122.7	<u>57</u>
F BASS		16 McKINSTRY STREET HAMILTON ON L8L 6C1	122.7	<u>57</u>
F BASS		16 McKINSTRY STREET HAMILTON ON L8L 6C1	123.5	<u>58</u>
F BASS		16 McKINSTRY STREET HAMILTON ON	123.5	<u>58</u>
Nicayne Metal Processing Ltd.		404 Wwntworth St. N. Hamilton ON L8L 5W3	128.4	<u>61</u>
Nicayne Metal Processing Ltd.		404 Wentworth St. N. Hamilton ON	128.4	<u>61</u>
AIR LIQUIDE CANADA INC.		680 BURLINGTON ST. HAMILTON ON L8L4J8	163.1	<u>69</u>
AIR LIQUIDE CANADA INC.		680 BURLINGTON ST. HAMILTON ON L8L4J8	163.1	<u>69</u>
AIR LIQUIDE CANADA INC.		680 BURLINGTON ST. HAMILTON ON	163.1	<u>69</u>
AIR LIQUIDE CANADA INC.		680 BURLINGTON ST. HAMILTON ON L8L4J8	163.1	69
CANADIAN LIQUID AIR LTD. 656	08-	680 BURLINGTON ST. EAST HAMILTON ON L8L 7X7	163.1	<u>69</u>
AIR LIQUIDE CANADA INC.		680 BURLINGTON ST. HAMILTON ON	163.1	<u>69</u>
AIR LIQUIDE CANADA INC.		680 BURLINGTON ST. HAMILTON ON	163.1	<u>69</u>
AIR LIQUIDE CANADA INC.		680 BURLINGTON ST. HAMILTON ON	163.1	<u>69</u>
CANADIAN LIQUID AIR LTD.		680 BURLINGTON ST. EAST HAMILTON ON L8L 7X7	163.1	<u>69</u>
AIR LIQUIDE CANADA INC.		680 BURLINGTON ST. HAMILTON ON L8L4J8	163.1	69
AIR LIQUIDE CANADA INC.		680 BURLINGTON STREET EAST HAMILTON ON L8L 4J8	163.1	<u>69</u>
Hamilton Specialty Bar (2007) Inc		Hamilton Specialty Bar (2007) Inc 319 Sherman Avenue North	164.0	70
Hamilton Specialty Bar (2007) Inc		Hamilton ON L8N 3R5 Hamilton Specialty Bar (2007) Inc 319 Sherman Avenue North	164.0	70
MASTER PAINT & VARNISH 109	25-	Hamilton ON CO. (HAMILTON) LTD. 33 PRINCESS STREET	164.5	<u>71</u>
MASTER PAINT & VARNISH		HAMILTON ON L8L 3K4 CO. (HAMILTON) LTD. 33 PRINCESS STREET HAMILTON ON L8L 3K4	164.5	<u>71</u>

Site  MASTER PAINT & VARNISH CO.	Address 33 PRINCESS STREET	Distance (m)	Map Key
HAMILTON LTD.	HAMILTON ON L8L 3K4		<u></u>
MASTER PAINT & VARNISHCO. HAMILTON LTD.	33 PRINCESS STREET HAMILTON ON L8L 3K4	164.5	<u>71</u>
HEPWORTH REFRACTORIES	350 WENTWORTH STREET NORTH HAMILTON ON L8L 8B6	168.6	<u>73</u>
CURRIE PRODUCTS LIMITED	350 WENTWORTH STREET NORTH HAMILTON ON L8L 5W3	168.6	73
CURRIE PRODUCTS LIMITED 08-408	350 WENTWORTH STREET NORTH HAMILTON ON L8L 5W3	168.6	<u>73</u>
ARAMARK CANADA FACILITY SERVICES LTD.	350 WENTWORTH STREET NORTH HAMILTON ON L8L 8B6	168.6	<u>73</u>
1352473 Ontario Inc.	350 Wentworth Street North Hamilton ON L8L 5W3	168.6	73
BRANDER TRUCKING LTD.	350 WENTWORTH STREET NORTH HAMILTON ON L8L 5W3	168.6	73
HEPWORTH RE(OUT OF BUSINESS)	350 WENTWORTH STREET NORTH HAMILTON ON L8L 8B6	168.6	73
1352473 Ontario Inc.	350 Wentworth Street North Hamilton ON L8L 5W3	168.6	<u>73</u>
R. DENNINGER LTD.	55 Brant Street Hamilton ON L8L 4C7	174.9	<u>75</u>
R. DENNINGER LTD.	55 BRANT STREET HAMILTON ON L8L 4C7	174.9	<u>75</u>
R. DENNINGER LTD.	55 Brant Street Hamilton ON L8L 4C7	174.9	<u>75</u>
R. DENNINGER LTD.	55 Brant Street Hamilton ON L8L 4C7	174.9	<u>75</u>
R. DENNINGER LTD.	55 Brant Street Hamilton ON L8L 4C7	174.9	<u>75</u>
Holaco Installations Ltd.	17 McKinstry St Hamilton ON L8L 6C2	174.9	<u>76</u>
ONTARIO ORTHOTIC LAB INC.	42 NIAGARA ST (rear dock door) HAMILTON ON L8L 6A2	180.1	78
ONTARIO ORTHOTIC LAB INC.	42 NIAGARA ST (rear dock door) HAMILTON ON L8L 6A2	180.1	78
ONTARIO ORTHOTIC LAB INC.	42 NIAGARA ST (rear dock door) HAMILTON ON L8L6A2	180.1	78
ONTARIO ORTHOTIC LAB INC.	42 NIAGARA ST (rear dock door) HAMILTON ON L8L 6A2	180.1	78
ONTARIO ORTHOTIC LAB INC.	42 NIAGARA ST (rear dock door) HAMILTON ON L8L 6A2	180.1	<u>78</u>
ONTARIO ORTHOTIC LAB INC.	42 NIAGARA ST (rear dock door) HAMILTON ON L8L 6A2	180.1	78
ONTARIO ORTHOTIC LAB INC.	42 NIAGARA ST (rear dock door) HAMILTON ON	180.1	78

Site ONTARIO ORTHOTIC LAB INC.	Address 42 NIAGARA ST (rear dock door)	<u>Distance (m)</u> 180.1	Map Key 78
R. DENNINGER LTD.	HAMILTON ON L8L 6A2 55 Brant Street	180.9	_
R. DENNINGER LTD.	Hamilton ON L8L 4C7	160.9	<u>79</u>
R. DENNINGER LTD.	55 Brant Street Hamilton ON	180.9	<u>79</u>
REVOLUTION LANDFILL ACQUISITION GP INC	237 BRANT STREET HAMILTON ON L8L 4E1	181.6	80
PHILIP ENTERPRISES INC.	237 BRANT ST. C/O 52 IMPERIAL ST. HAMILTON ON L8L 4E1	181.6	<u>80</u>
REVOLUTION LANDFILL ACQUISITION GP INC	237 BRANT STREET HAMILTON ON L8L 4E1	181.6	80
PHILIP ENTERPRISES INC.	237 BRANT ST. HAMILTON ON L8L 4E1	181.6	80
NEWALTA CORPORATION	237 BRANT STREET HAMILTON ON L8L 4E1	181.6	80
NEWALTA CORPORATION	237 BRANT STREET HAMILTON ON	181.6	80
PHILIP ENTERPRISES INC.	237 BRANT ST. HAMILTON ON L8L 4E1	181.6	<u>80</u>
PHILIP SERVICES INC.	237 BRANT STREET HAMILTON ON L8L 4E1	181.6	<u>80</u>
NEWALTA CORPORATION	237 BRANT STREET HAMILTON ON	181.6	80
NEWALTA CORPORATION	237 BRANT STREET HAMILTON ON	181.6	80
NEWALTA CORPORATION	237 BRANT STREET HAMILTON ON	181.6	80
NEWALTA INDUSTRIAL SERVICES INC	237 BRANT STREET HAMILTON ON L8L 4E1	181.6	<u>80</u>
NEWALTA CORPORATION	237 BRANT STREET HAMILTON ON L8L 4E1	181.6	80
PHILIP ENTERPRISES INC. 31- 247	237 BRANT ST. C/O P.O.BOX 423, DEPOT 1 HAMILTON ON L8L 4E1	181.6	80
PSC INDUSTRIAL SERVICES CANADA INC	237 BRANT STREET HAMILTON ON	181.6	80
PHILIP ENTERPRISES INC.	237 BRANT ST. C/O P.O. BOX 423, STN. B HAMILTON ON L8L 4E1	181.6	80
Modern Elevator Innovations Inc.	410 Wentworth St N hamilton ON L8L 5W3	207.7	91
Modern Elevator Innovations Inc.	410 Wentworth St N hamilton ON L8L 5W3	207.7	<u>91</u>
Modern Elevator Innovations Inc.	410 Wentworth St N hamilton ON L8L 5W3	207.7	91
Modern Elevator Innovations Inc.	410 Wentworth St N hamilton ON L8L 5W3	207.7	91

Site	<u>Address</u>	Distance (m)	Map Key
BROWN BOGGS FOUNDRY&MACHINE CO LTD	275 SHERMAN AVE. NORTH P.O BOX 3004, STATION "B"	212.4	<u>93</u>
BROWN (OUT OF BUS) 04- 335	HAMILTON ON L8L 6N2 275 SHERMAN AVE. NORTH P.O BOX 3004, STATION "B"	212.4	<u>93</u>
BROWN BOGGS FOUNDRY&MACHINE CO LTD04-335	HAMILTON ON L8L 6N2 275 SHERMAN AVE. NORTH P.O BOX 3004, STATION "B"	212.4	<u>93</u>
STOLK MACHINE SHOP	HAMILTON ON L8L 6N2 400 WENTWORTH STREET NORTH HAMILTON ON L8L 5X6	221.6	<u>97</u>
WILKINSON AND KOMPASS LIMITED	400 WENTWORTH STREET NORTH HAMILTON ON L8L 5W3	221.6	<u>97</u>
WILKINSON AND KOMPASS LIMITED 42-182	400 WENTWORTH STREET NORTH HAMILTON ON L8L 5W3	221.6	97
WILKINSON AND KOMPASS LIMITED	400 WENTWORTH STREET NORTH HAMILTON ON L8L 5X6	221.6	97
Modern Elevator Innovations Inc.	400 Wentworth St N hamilton ON L8L 5W3	221.6	<u>97</u>
DENNIS ALFRED RODGERS SALVAGE	61 PRINCESS STREET HAMILTON ON L8L 3K8	227.0	<u>99</u>
DENNIS ALFRED RODGERS SALVAGE	61 PRINCESS STREET HAMILTON ON L8L 3K8	227.0	99
DENNIS ALFRED RODGERS SALVAGE 12-135	61 PRINCESS STREET HAMILTON ON L8L 3K8	227.0	99
ORMOND INDUSTRIAL TOOLS LIMITED	41 NIAGARA STREET HAMILTON ON	232.4	103
ORMOND INDUSTRIAL TOOLS LIMITED	41 NIAGARA STREET HAMILTON ON L8L 6A3	232.4	103
ORMOND INDUSTRIAL TOOLS LIMITED	41 NIAGARA STREET HAMILTON ON L8L 6A3	236.2	<u>104</u>
ORMOND INDUSTRIAL TOOLS LIMITED	41 NIAGARA STREET HAMILTON ON L8L 6A3	236.2	<u>104</u>
ORMOND INDUSTRIAL TOOLS LIMITED	41 NIAGARA STREET HAMILTON ON L8L 6A3	236.2	104
ORMOND INDUSTRIAL TOOLS LIMITED	41 NIAGARA STREET HAMILTON ON L8L 6A3	236.2	104
ORMOND INDUSTRIAL TOOLS LIMITED	41 NIAGARA STREET HAMILTON ON L8L 6A3	236.2	104
ORMOND INDUSTRIAL TOOLS LTD.	41 NIAGARA STREET HAMILTON ON L8L 6A3	236.2	104
ORMOND INDUSTRIAL TOOLS LIMITED	41 NIAGARA STREET HAMILTON ON L8L 6A3	236.2	104
ORMOND INDUSTRIAL TOOLS LTD.	622 BURLINGTON ST. E. PO BOX 465 STN B.	237.7	106
ORMOND (OUT OF BUS) 29- 424	HAMILTON-WENTHWORTH ON L8L 7V6 622 BURLINGTON ST. E. PO BOX 465 STN B.	237.7	106
WESTINGHOUSE SEE&USE ON0187110	HAMILTON-WENTHWORTH ON L8L 7V6 TURBINE & GENERATOR DIV. 30 MILTON AVE. HAMILTON ON L8L 6E6	247.4	111

<u>Site</u>	<u>Address</u>	Distance (m)	Map Key
WESTINGHOUSE CANADA (SEE&USE ON0187110)	TURBINE & GENERATOR DIVISION 30 MILTON AVENUE HAMILTON ON L8L 6E6	247.4	<u>111</u>
SIEMENS CANADA LIMITED	30 Milton Ave HAMILTON ON L8L 6E6	247.4	<u>111</u>
SIEMENS WESTINGHOUSE	30 MILTON AVENUE HAMILTON ON L8N 3K2	247.4	111
WESTINGHOUSE CANADA INC.	30 MILTON AVE. HAMILTON ON L8L 6E6	247.4	<u>111</u>
SIEMENS CANADA LIMITED	30 Milton Ave HAMILTON ON L8L 6E6	247.4	<u>111</u>
SIEMENS CANADA LIMITED	30 Milton Ave HAMILTON ON L8L 6E6	247.4	<u>111</u>
WESTINGHOUSE CANADA INC.	30 MILTON AVE. P.O. BOX 2510, STN A HAMILTON ON L8L 6E6	247.4	<u>111</u>
WESTINGHOUSE SEE&USE ON0187110 42-319	TURBINE & GENERATOR DIV. 30 MILTON AVE. HAMILTON ON L8L 6E6	247.4	111
SIEMENS CANADA LIMITED	30 Milton Ave HAMILTON ON L8L 6E6	247.4	111
Siemens Canada Limited	30 Milton Avenue Hamilton ON	247.4	111
SIEMENS WESTINGHOUSE Inc.	30 MILTON AVENUE HAMILTON ON L8N 3K2	247.4	111
SIEMENS CANADA LIMITED	30 Milton Ave HAMILTON ON L8L 6E6	247.4	<u>111</u>
WESTINGHOUSE CANADA INC.	TURBINE & GENERATOR DIV. 30 MILTON AVE. HAMILTON ON L8L 6E6	247.4	<u>111</u>
Siemens Canada Limited Siemens Real Estate	30 Milton Avenue Hamilton ON	247.4	<u>111</u>
WESTINGHOUSE CANADA INC. 42-028	30 MILTON AVENUE HAMILTON ON L8N 3K2	247.4	<u>111</u>
WESTINGHOUSE CANADA INC	30 MILTON AVENUE HAMILTON ON L8N 3K2	247.4	111
AZZ Blenkhorn & Sawle Limited	20 Myler Street 20 Myler Street Hamilton ON	247.5	112
Triple Crown EnterPrises LTD.	20 MYLER STREET Building R Hamilton ON L8L 6E6	247.5	112
Triple Crown EnterPrises LTD.	20 MYLER STREET Building R Hamilton ON	247.5	112
AZZ Blenkhorn & Sawle Limited	20 Myler Street 20 Myler Street Hamilton ON L7L 0B9	247.5	112

#### **INC** - TSSA Incidents

A search of the INC database, dated Oct 31, 2016 has found that there are 2 INC site(s) within approximately 0.25 kilometers of the project property.

<u>Site</u>	Address	Distance (m)	Map Key
	80 BRANT STREET, HAMILTON ON	0.0	<u>6</u>
	5 Hillyard Street, Hamilton ON	31.2	<u>26</u>

## **NPCB** - National PCB Inventory

A search of the NPCB database, dated 1988-2008\* has found that there are 19 NPCB site(s) within approximately 0.25 kilometers of the project property.

Site	Address	Distance (m)	Map Key
NIAGARA PAINT & CHEMICAL	BOX 402, STN. B; 2 HILLYARD STREET HAMILTON ON L8L 8J9	0.0	3
NIAGARA PAINT & CHEMICAL	2 HILLYARD STREET BOX 402 STN. B Hamilton ON L8L 8J9	0.0	<u>3</u>
NIAGARA PAINT & CHEMICAL	BOX 402. STN. B 2 HILL YARD STREET HAMILTON ON L8L 8J9	0.0	<u>3</u>
GSW HEATING PRODUCTS DIVISION	PO BOX 526 STN. B 281 BIRCH AVE. HAMILTON ON L8L 7X6	22.4	<u>21</u>
GSW HEATING PRODUCTS DIVISION	281 BIRCH AVE. P. O. BOX 526 STN. B Hamilton ON	22.4	<u>21</u>
GSW HEATING PRODUCTS DIVISION	P.O. BOX 526 STN. B; 281 BIRCH AVE. P.O. BOX 526 STATION B; 281 BIRCH AVE. HAMILTON ON L8L 7X6	22.4	21
GSW HEATING PRODUCTS DIVISION	281 BIRCH AVE.; BOX 526, STN. B HAMILTON ON L8L 7X6	22.4	21
HAMILTON STREET RAILROAD	330 WENTWORTH ST. N. WENTWORTH ST. N.	56.5	38
HAMILTON STREET RAILROAD	HAMILTON ON L8L 5W2 330 WENTWORTH ST. N. HAMILTON ON L8L 5V1	56.5	38
HAMILTON STREET RAILROAD	330 WENTWORTH ST. N. HAMILTON ON L8L 5W2	56.5	38
AMCAN CASTINGS LIMITED	PO BOX 446. LCD #1 10 HILLYARD SI HAMILTON ON L8L 7X3	111.7	<u>54</u>
AMCAN CASTINGS LIMITED	P.O. BOX 446 10 HILLYARDST HAMILTON ON L8L 7X3	111.7	<u>54</u>
AMCAN CASTINGS LIMITED	10 HILLYARD ST HAMILTON ON L8L 7X3	111.7	<u>54</u>
SIEMENS WESTINGHOUSE INC.	PO BOX2510 30 MILTON AVENUE HAMILTON ON L8L 6E6	247.4	111
WESTINGHOUSE CANADA INC.	BOX 510; 30 MILTON AVENUE HAMILTON ON L8L 6E6	247.4	111
SIEMENS WESTINGHOUSE	BOX 2510 30 MI L TON ST. HAMILTON ON L8L 6E6	247.4	<u>111</u>
SIEMENS WESTINGHOUSE INC.	30 MILTON AVENUE P. O. BOX 2510 Hamilton ON L8L 6E6	247.4	<u>111</u>

Site	<u>Address</u>	Distance (m)	<u>Map Key</u>
WESTINGHOUSE CANADA INC	30 MILTON ST. HAMILTON ON L8L 6E6	247.4	<u>111</u>
WESTINGHOUSE CANADA INC	30 MILTON ST. MILTON ST. HAMILTON ON L8L 6E6	247.4	111

## NPRI - National Pollutant Release Inventory

A search of the NPRI database, dated Dec 31, 2014 has found that there are 62 NPRI site(s) within approximately 0.25 kilometers of the project property.

<u>Site</u>	<u>Address</u>	Distance (m)	Map Key
GSW HEATING PRODUCTS COMPANY	281 BIRCH AVE. HAMILTON ON L8L 7X6	41.8	29
GSW HEATING PRODUCTS COMPANY	281 BIRCH AVE. HAMILTON ON L8L 7X6	41.8	<u>29</u>
GSW HEATING PRODUCTS COMPANY	Hamilton ON	41.8	<u>29</u>
GSW HEATING PRODUCTS COMPANY	281 BIRCH AVE. HAMILTON ON L8L 7X6	41.8	<u>29</u>
Niagara Paint	2 Hillyard St. Box 402, L.C.D. #1 Hamilton ON L8L 7W4	42.0	<u>30</u>
Niagara Paint	Hamilton ON	42.0	30
Niagara Paint INC.	2 Hillyard St. Box 402, L.C.D. #1 Hamilton ON L8L 7W4	42.0	<u>30</u>
Niagara Paint	2 Hillyard St. Box 402, L.C.D. #1 Hamilton ON L8L 7W4	42.0	<u>30</u>
SUNOPTA	70 Brant Street Hamilton ON L8L 4C8	48.3	<u>35</u>
STAKE TECHNOLOGY LTD.	70 Brant Street Hamilton ON L8L 4C8	48.3	<u>35</u>
AMCAN CASTINGS LIMITED	Hamilton ON	140.9	62
AMCAN CASTINGS LIMITED	10 HILLYARD STREET HAMILTON ON L8L 6B1	140.9	<u>62</u>
AMCAN CASTINGS LIMITED	10 HILLYARD STREET HAMILTON ON L8L 6B1	140.9	<u>62</u>
AMCAN CASTINGS	10 HILLYARD Street HAMILTON ON L8L6B1	140.9	<u>62</u>
AMCAN CASTINGS LIMITED	10 HILLYARD Street HAMILTON ON L8L6B1	140.9	<u>62</u>
AMCAN CASTINGS LIMITED	10 HILLYARD STREET HAMILTON ON L8L 6B1	140.9	<u>62</u>
AMCAN CASTINGS LIMITED	10 HILLYARD STREET HAMILTON ON L8L 6B1	140.9	<u>62</u>

Site	<u>Address</u>	Distance (m)	Map Key
AMCAN CASTINGS LIMITED	10 HILLYARD STREET HAMILTON ON L8L 6B1	140.9	<u>62</u>
AMCAN CASTINGS LIMITED	10 HILLYARD STREET HAMILTON ON L8L 6B1	140.9	62
AMCAN CASTINGS	10 HILLYARD Street HAMILTON ON L8L6B1	140.9	<u>62</u>
AMCAN CASTINGS LIMITED	10 HILLYARD STREET HAMILTON ON L8L 6B1	140.9	<u>62</u>
AMCAN CASTINGS LIMITED	10 HILLYARD STREET HAMILTON ON L8L 6B1	140.9	<u>62</u>
AMCAN CASTINGS	10 HILLYARD Street HAMILTON ON L8L6B1	140.9	<u>62</u>
Russel Metals	44 Munro Street Hamilton ON L8L 3V7	165.5	<u>72</u>
Slater Steels	319 Sherman Avenue North P.O. Box 2943 HAMILTON ON L8N 3P9	171.9	<u>74</u>
Slater Steels	319 Sherman Avenue North P.O. Box 2943 HAMILTON ON L8N 3P9	171.9	<u>74</u>
HAMILTON SPECIALTY BAR CORPORATION	319 Sherman Avenue North Hamilton ON L8N3R5	171.9	<u>74</u>
Hamilton Specialty Bar Corporation	319 Sherman Avenue North Hamilton ON L8N3R5	171.9	<u>74</u>
Slater Steels Inc.	319 Sherman Avenue North HAMILTON ON L8N 3R9	171.9	74
Slater Steels, H.S.B. Division	319 Sherman Avenue North P.O. Box 2943 HAMILTON ON L8N 3R5	171.9	<u>74</u>
Slater Steels, H.S.B. Division	319 Sherman Avenue North P.O. Box 2943 HAMILTON ON L8N 3P9	171.9	<u>74</u>
HAMILTON SPECIALTY BAR (2007) INC.	319 Sherman Avenue North Hamilton ON L8N3R5	171.9	<u>74</u>
HAMILTON SPECIALTY BAR (2007) INC.	319 Sherman Avenue North Hamilton ON L8N3R5	171.9	<u>74</u>
HAMILTON SPECIALTY BAR	319 Sherman Avenue North Hamilton ON L8N3R5	171.9	74
Slater Steels, H.S.B. Division	HAMILTON ON	171.9	<u>74</u>
HAMILTON SPECIALTY BAR CORPORATION	319 Sherman Avenue North Hamilton ON L8N3R5	171.9	<u>74</u>
HAMILTON SPECIALTY BAR (2007) INC.	319 Sherman Avenue North Hamilton ON L8N3R5	171.9	<u>74</u>
HAMILTON SPECIALTY BAR CORPORATION	319 Sherman Avenue North Hamilton ON L8N3R5	171.9	<u>74</u>
Hamilton Specialty Bar Corporation	319 Sherman Avenue North Hamilton ON L8N3R5	171.9	74
SLATER STEELS INC	319 Sherman Avenue North Hamilton ON L8N 3R9	171.9	74

Site	<u>Address</u>	Distance (m)	<u>Map Key</u>
Slater Steels	319 Sherman Avenue North P.O. Box 2943 HAMILTON ON L8N 3P9	171.9	<u>74</u>
HAMILTON SPECIALTY BAR	319 Sherman Avenue North Hamilton ON L8N3R5	171.9	74
Slater Steels Inc.	319 Sherman Avenue North HAMILTON ON L8N 3R9	171.9	74
Slater Steels Inc.	319 Sherman Avenue North HAMILTON ON L8N 3R9	171.9	74
HAMILTON SPECIALTY BAR (2007) INC.	319 Sherman Avenue North Hamilton ON L8N3R5	171.9	<u>74</u>
Philip Enterprises Inc.	1579 Burlington Street East Hamilton ON L8H 3L2	242.9	109
Westinghouse Canada Inc.	30 Milton Ave. PO Box 2510 Hamilton ON L8N 3K2	247.4	111
SIEMENS CANADA LIMITED	30 MILTON Avenue c/o P.O. Box 2510 Hamilton ON L8N3K2	247.4	111
Westinghouse Canada Inc. Power Generation	30 Milton Avenue P.O. Box 2510 Hamilton ON L8N 3K2	247.4	111
SIEMENS CANADA LIMITED	30 MILTON Avenue c/o P.O. Box 2510 Hamilton ON L8N3K2	247.4	<u>111</u>
WESTINGHOUSE CANADA INC. POWER GENERATION	30 MILTON AVENUE P.O. BOX 2510 HAMILTON ON L8N 3K2	247.4	<u>111</u>
SIEMENS WESTINGHOUSE	30 Milton Avenue Hamilton ON L8N 3K2	247.4	111
SIEMENS CANADA LTD.	30 MILTON Avenue Hamilton ON L8N3K2	247.4	111
Siemens Westinghouse	30 Milton Ave. Hamilton ON L8N 3K2	247.4	111
SIEMENS CANADA LIMITED	30 MILTON Avenue c/o P.O. Box 2510 Hamilton ON L8N3K2	247.4	<u>111</u>
Siemens Westinghouse	30 Milton Ave. Hamilton ON L8N 3K2	247.4	<u>111</u>
Siemens-Westinghouse Inc.	30 Milton Ave. PO Box 2510 Hamilton ON L8N 3K2	247.4	111
SIEMENS CANADA LIMITED	30 MILTON Avenue c/o P.O. Box 2510 Hamilton ON L8N3K2	247.4	111
Westinghouse Canada	30 Milton Avenue PO. Box 2510 Hamilton ON L8N 3K2	247.4	111
SIEMENS CANADA LIMITED	30 MILTON Avenue Hamilton ON L8N3K2	247.4	111
SIEMENS CANADA LIMITED	30 MILTON Avenue c/o P.O. Box 2510 Hamilton ON L8N3K2	247.4	<u>111</u>
SIEMENS CANADA LIMITED	30 MILTON Avenue c/o P.O. Box 2510 Hamilton ON L8N3K2	247.4	111

#### **OPCB** - Inventory of PCB Storage Sites

A search of the OPCB database, dated 1987-Oct 2004; 2012-Dec 2013 has found that there are 14 OPCB site(s) within approximately 0.25 kilometers of the project property.

Site	Address	Distance (m)	<u>Map Key</u>
HAMILTON STREET RAILROAD	330 WENTWORTH ST. N. HAMILTON ON L8L 5W2	56.5	38
HAMILTON STREET RAILROAD	330 WENTWORTH ST. N. HAMILTON ON L8L 5W2	56.5	<u>38</u>
HAMILTON STREET RAILROAD	330 WENTWORTH ST. N. HAMILTON ON L8L 5W2	56.5	<u>38</u>
HAMILTON STREET RAILROAD	330 WENTWORTH ST. N. HAMILTON ON L8L 5W2	56.5	38
AMCAN CASTINGS LIMITED	10 HILLYARD ST P.O. BOX 446 HAMILTON ON L8L 7X3	111.7	<u>54</u>
AMCAN CASTINGS LIMITED	10 HILLYARD ST HAMILTON ON L8L 7X3	111.7	<u>54</u>
AMCAN CASTINGS LIMITED	10 HILLYARD ST P.O. BOX 446 HAMILTON ON L8L 7X3	111.7	<u>54</u>
AMCAN CASTINGS LIMITED	10 HILLYARD ST HAMILTON ON L8L 7X3	111.7	<u>54</u>
WESTINGHOUSE CANADA INC	30 MILTON ST. HAMILTON ON L8N 3K2	247.4	111
SIEMENS WESTINGHOUSE	30 MILTON ST. BOX 2510 HAMILTON ON L8N 3K2	247.4	111
SIEMENS WESTINGHOUSE	30 MILTON ST. BOX 2510 HAMILTON ON L8N 3K2	247.4	111
SIEMENS WESTINGHOUSE	30 MILTON ST. BOX 2510 HAMILTON ON L8N 3K2	247.4	<u>111</u>
SIEMENS WESTINGHOUSE	30 MILTON ST. BOX 2510 HAMILTON ON L8N 3K2	247.4	<u>111</u>
WESTINGHOUSE CANADA INC	30 MILTON ST. HAMILTON ON L8N 3K2	247.4	111

#### **ORD** - Orders

A search of the ORD database, dated Nov 30, 2016 has found that there are 2 ORD site(s) within approximately 0.25 kilometers of the project property.

Order No: 20161213053

<u>Site</u>	<u>Address</u>	Distance (m)	<u>Map Key</u>
1125906 Ontario Inc.	350 Wentworth St N Hamilton ON L8L 5W3	168.6	73
1125906 Ontario Inc.	350 Wentworth Street North Hamilton ON L8L 5W3	168.6	73

#### PES - Pesticide Register

A search of the PES database, dated Oct 31, 2016 has found that there are 2 PES site(s) within approximately 0.25 kilometers of the project property.

<u>Site</u>	<u>Address</u>		Distance (m)	<u>Map Key</u>
TENNIER ABSORBENT PRODUCTS LTD.	1 MCKINSTRY ST. HAMILTON	ON L8L 6C2	91.0	<u>46</u>
TENNIER ABSORBENT PRODUCTS LTD.	1 MCKINSTRY ST. HAMILTON	ON L8L 6C2	91.0	<u>46</u>

#### **PINC** - TSSA Pipeline Incidents

A search of the PINC database, dated Oct 31, 2016 has found that there are 1 PINC site(s) within approximately 0.25 kilometers of the project property.

<u>Site</u>	<u>Address</u>	Distance (m)	Map Key
	350 Wentworth St. North	168.6	<u>73</u>

#### PRT - Private and Retail Fuel Storage Tanks

A search of the PRT database, dated 1989-1996\* has found that there are 6 PRT site(s) within approximately 0.25 kilometers of the project property.

<u>Site</u>	<u>Address</u>	Distance (m)	Map Key
BOILER & PUMP MARINA WORKS LTD	3 HILLYARD ST HAMILTON ON L8L 6A9	14.4	<u>16</u>
HAMILTON STREET RAILWAY CO	330 WENTWORTH ST N HAMILTON ON L8L 5W2	56.5	<u>38</u>
PHILIP ENTERPRISES INC R J HAWORTH	171 BRANT ST HAMILTON ON L8L 4C9	67.7	41
PHILIP ENTERPRISES INC	171 BRANT ST HAMILTON ON L8L 4C9	67.7	41
PHILIP ENTERPRISES INC	171 BRANT ST HAMILTON ON L8L 4C9	67.7	41
CANADIAN LIQUID AIR LTD	680 BURLINGTON ST E HAMILTON ON	163.1	<u>69</u>

### **REC** - Ontario Regulation 347 Waste Receivers Summary

A search of the REC database, dated 1986-2013 has found that there are 23 REC site(s) within approximately 0.25 kilometers of the project property.

Site	<u>Address</u>	Distance (m)	Map Key
HOTZ ENVIRONMENTAL SERVICES INC.	6 HILLYARD STREET HAMILTON ON	8.4	<u>14</u>
HOTZ ENVIRONMENTAL SERVICES INC.	6 HILLYARD STREET HAMILTON ON	8.4	14

Site	Address	Distance (m)	Map Key
HOTZ ENVIRONMENTAL SERVICES INC.	6 HILLYARD STREET HAMILTON ON	8.4	<u>14</u>
HAMILTON STREET RAILROAD	330 WENTWORTH ST. NORTH HAMILTON ON L8L 5W2	56.5	38
PHILIP ENTERPRISES INC.(NON-HAZ.SOLID)	77 BRANT ST C/O P.O. BOX 423, STN. B HAMILTON ON L8L 7W2	59.4	<u>39</u>
CANADIAN WASTE SERVICES INC.	77 BRANT STREET HAMILTON ON L8L 7W2	59.4	<u>39</u>
PHILIP ENTERPRISES INC. (NON-HAZ.)	77 BRANT STREET P.O. BOX 423 STATION B HAMILTON ON L8L 7W2	59.4	<u>39</u>
PHILIP ENTERPRISES (SEE & USE A100144)	77 BRANT STREET HAMILTON ON	59.4	<u>39</u>
NEWALTA INDUSTRIAL SERVICES INC.	237 BRANT STREET HAMILTON ON L8L 4E1	181.6	<u>80</u>
PHILIP SERVICES INC.	237 BRANT STREET HAMILTON ON L8L 4E1	181.6	80
PHILIP ENTERPRISES INC.	237 BRANT STREET HAMILTON ON L8L 4E1	181.6	80
PHILIP ENTERPRISES INC.	237 BRANT ST. C/O P.O. BOX 423, STN. B HAMILTON ON L8L 4E1	181.6	<u>80</u>
PHILIP ENTERPRISES INC.	237 BRANT STREET HAMILTON ON L8L 4E1	181.6	<u>80</u>
NEWALTA INDUSTRIAL SERVICES INC.	237 BRANT STREET HAMILTON ON	181.6	<u>80</u>
PHILIP ENTERPRISES INC.	237 BRANT STREET P.O. BOX 423, STATION B HAMILTON ON L8L 4E1	181.6	80
PHILIP ENTERPRISES INC.	237 BRANT STREET C/O P.O. BOX 423, STN. B HAMILTON ON L8L 4E1	181.6	80
NEWALTA INDUSTRIAL SERVICES INC.	237 BRANT STREET HAMILTON ON	181.6	80
NEWALTA INDUSTRIAL SERVICES INC.	237 BRANT STREET HAMILTON ON L8L 4E1	181.6	80
NEWALTA INDUSTRIAL SERVICES INC.	237 BRANT STREET HAMILTON ON	181.6	<u>80</u>
PHILIP ENTERPRISES INC.	237 BRANT STREET, HAMILTON ON L8L 4E1	181.6	<u>80</u>
PHILIP ENTERPRISES INC.	237 BRANT STREET HAMILTON ON L8L 4E1	181.6	<u>80</u>
PHILIP ENTERPRISES INC.	237 BRANT STREE, HAMILTON ON L8L 7W2	181.6	<u>80</u>
PSC INDUSTRIAL SERVICES CANADA INC.	237 BRANT STREET HAMILTON ON L8L 4E1	181.6	80

## **RSC** - Record of Site Condition

A search of the RSC database, dated Oct 31, 2016 has found that there are 1 RSC site(s) within approximately 0.25 kilometers of the project property.

<u>Site</u>	<u>Address</u>	Distance (m)	Map Key
Hamilton Habitat for Humanity	No Municipal address available	159.4	66

## **RST** - Retail Fuel Storage Tanks

A search of the RST database, dated Oct 31, 2016 has found that there are 1 RST site(s) within approximately 0.25 kilometers of the project property.

Site	<u>Address</u>	Distance (m)	Map Key
RUDY'S AUTO SERVICE	95 EARL ST HAMILTON ON L8L 6L4	241.2	108

#### **SCT** - Scott's Manufacturing Directory

A search of the SCT database, dated 1992-Mar 2011\* has found that there are 54 SCT site(s) within approximately 0.25 kilometers of the project property.

<u>Site</u>	Address	Distance (m)	<u>Map Key</u>
WELCO CASTINGS (1993) INC.	2 Hillyard St Hamilton ON L8L 8J9	0.0	<u>3</u>
NIAGARA PAINT INC.	2 HILLYARD ST HAMILTON ON L8L 8J9	0.0	<u>3</u>
T M Steel Fabrication	3 Hillyard St Hamilton ON L8L 6A9	14.4	<u>16</u>
GSW INC GSW HEATING PRODS CO.	281 BIRCH AVE HAMILTON ON L8L 7X6	22.4	<u>21</u>
PECAL (AN AFFILIATE OF U.S. SI	70 BRANT ST HAMILTON ON L8L 4C8	25.6	23
BEI/PECAL	70 Brant St Hamilton ON L8L 4C8	25.6	23
GEORGE F. PETTINOS CANADA LTD	70 BRANT ST HAMILTON ON L8L 4C8	25.6	23
BEI Pecal - An Affiliate of U.S. Silica Company	70 Brant St Hamilton ON L8L 4C8	25.6	23
T M Steel Fabrication	3-5 Hillyard St Hamilton ON L8L 6A9	37.6	28
T M Steel Fabrication	3.5 Hillyard St Hamilton ON L8L 6A9	37.6	28
Arctic Glacier Premium Ice	6 McKinstry St Hamilton ON L8L 6C1	46.0	33
MORRISON ICE & SPRING WATER	6 MCKINSTRY ST HAMILTON ON L8L 6C1	46.0	<u>33</u>
ICECO	6 MCKINSTRY ST HAMILTON ON L8L 6C1	46.0	<u>33</u>

Site All Racking & Conveyors Sols	Address 1 Hillyard St	Distance (m) 48.0	Map Key 34
TENNIER ABSORBENT PRODUCTS	Hamilton ON L8L 6A9  1 MCKINSTRY ST	91.0	46
LTD	HAMILTON ON L8L 6C2		
Baresa Kitchens	9 Hillyard St Hamilton ON L8L 6B2	95.8	48
AMCAN CASTINGS LIMITED	9 HILLYARD ST HAMILTON ON L8L 6B2	95.8	48
Amcan Castings Limited - Corporate Office	9 Hillyard St Hamilton ON L8L 6B2	95.8	<u>48</u>
Amcan Castings	9 Hillyard St Hamilton ON L8L 6B2	95.8	<u>48</u>
Amcan Castings	9 Hillyard St Hamilton ON L8L 6B2	95.8	48
Pierce Pacific CTEC Inc.	46 Munroe St Hamilton ON L8L 3V7	97.4	<u>49</u>
IMCO INDUSTRIAL & MARINE COATI	44 Munroe St Hamilton ON L8L 3V7	109.4	52
RAYBO CUTTING INC.	44 MUNROE ST HAMILTON ON L8L 3V7	109.4	<u>52</u>
JMC & B Technologies Inc.	44 Munroe St Hamilton ON L8L 3V7	109.4	<u>52</u>
IMCO Industrial & Marine Coatings Ltd.	44 Munroe St Hamilton ON L8L 3V7	109.4	52
Scrapmen	10 Hill Yard Hamilton ON L8L 4C8	111.7	<u>54</u>
AMCAN CASTINGS LIMITED	10 HILLYARD ST HAMILTON ON L8L 6B1	111.7	54
TUBETRONIX	16 MCKINSTRY ST HAMILTON ON L8L 6C1	122.7	<u>57</u>
F. Bass Inc.	16 McKinstry St Hamilton ON L8L 6C1	122.7	<u>57</u>
Nicayne Metal Processing Ltd.	404 Wentworth St N Hamilton ON L8L 5W3	128.4	<u>61</u>
Air Liquide Canada Inc.	680 Burlington St E Hamilton ON L8L 4J8	163.1	69
Master Paint & Varnish Co	33 Princess St Hamilton ON L8L 3K4	164.5	71
Master Paint & Varnish Co. (Hamilton) Ltd.	33 Princess St Hamilton ON L8L 3K4	164.5	<u>71</u>
IMCO Technologies Inc.	350 Wentworth St N Hamilton ON L8L 5W3	168.6	<u>73</u>
PROTECTIVE BARRIERS INC.	350 Wentworth St N Hamilton ON L8L 5W3	168.6	73
HEPWORTH REFRACTORIES CDA LTD	350 WENTWORTH ST N HAMILTON ON L8L 5W3	168.6	73

Site	<u>Address</u>	Distance (m)	<u>Map Key</u>
PROTECTIVE BARRIERS INC	350 WENTWORTH ST N HAMILTON ON L8L 5W3	168.6	<u>73</u>
Denninger Ltd.	55 Brant St Hamilton ON L8L 4C7	174.9	75
CANADIAN DESMOND-STEPHAN MFG.	252 GIBSON AVE (REAR) HAMILTON ON L8L 6K4	206.6	90
Modern Elevator Innovations	410 Wentworth St N Hamilton ON L8L 5W3	207.7	91
CRAFTCO INDUSTRIES INC.	410 Wentworth St N Hamilton ON L8L 5W3	207.7	<u>91</u>
Craftco	410 Wentworth St N Hamilton ON L8L 5W3	207.7	<u>91</u>
CRAFTCO INDUSTRIES, INC.	410 WENTWORTH ST N HAMILTON ON L8L 5W3	207.7	91
BROWN BOGGS FOUNDRY & MACHINE	275 SHERMAN AVE N HAMILTON ON L8L 6N2	212.4	93
ADVANTAGE STEEL PROCESSING INC	400 Wentworth St N Hamilton ON L8L 5W3	221.6	97
Main Steel	400 Wentworth St N Unit A Hamilton ON L8L 5W3	221.6	<u>97</u>
Stoney Creek Mould Inc.	400 Wentworth St N Hamilton ON L8L 5W3	221.6	<u>97</u>
Bolton Services	41 Niagara St Hamilton ON L8L 6A3	236.2	104
Bolton Services	41 Niagara St Hamilton ON L8L 6A3	236.2	104
Siemens Power Generation	30 Milton Ave Hamilton ON L8L 6E6	247.4	111
Siemens Westinghouse Inc Div. of Siemens Canada Limited.	30 Milton Ave Hamilton ON L8L 6E6	247.4	<u>111</u>
SIEMENS WESTINGHOUSE INC.	30 MILTON AVE HAMILTON ON L8L 6E6	247.4	<u>111</u>
SIEMENS CANADA LIMITED	30 Milton Ave Hamilton ON L8L 6E6	247.4	111
WESTINGHOUSE CANADA INC.	30 MILTON AVE HAMILTON ON L8L 6E6	247.4	111

## **SPL** - Ontario Spills

A search of the SPL database, dated 1988-Jan 2016 has found that there are 29 SPL site(s) within approximately 0.25 kilometers of the project property.

<u>Site</u>	<u>Address</u>	Distance (m)	<u>Map Key</u>
Hotz Environmental Services Inc.	6 Hillyard St Hamilton ON	8.4	<u>14</u>

Site	<u>Address</u>	Distance (m)	<u>Map Key</u>
GSW HEATING PRODUCTS COMPANY	281 BIRCH AVENUE HAMILTON PLANT 281 BIRCH AVENUE HAMILTON CITY ON	22.4	<u>21</u>
PSC Industrial Services Canada Inc.	CORNER OF BIRCH STREET AND BRANT STREET, HAMILTON VIOLET AND BRANT STREET AND BRANT STREET, HAMILTON VIOLET AND BRANT STREET AND BRANT STREET, HAMILTON STREET, HAMILTON STREET AND BRANT STREET ST	34.7	<u>27</u>
Plaza Integrated Environments Ltd.	Hamilton ON 3 Hilliard St Hamilton ON	44.9	<u>31</u>
HAMILTON HYDRO & ENGINEERING D	BRANT ST,3 POLES EAST OF MCKENSTRY ST. TRANSFORMER	50.5	36
	HAMILTON CITY ON 330 Wentworth Street North <unofficial> Hamilton ON L8L 5W2</unofficial>	56.5	38
DINEEN CONSTRUCTION	330 WENTWORTH AVE HAMILTON STREET RAILWAY SITE HAMILTON CITY ON	56.5	38
	330 Wentworth N. CITY OF HAMITON, (WORKS YARD) < UNOFFICIAL> Hamilton ON	56.5	38
PHILIP ENTERPRISES	77 BRANT STREET TRANSPORT TRUCK (CARGO) HAMILTON CITY ON	59.4	<u>39</u>
PHILIP ENTERPRISES	FUEL YARD STATION 171 BRANT ST. HAMILTON WASTE DISPOSAL SITE. HAMILTON CITY ON L8L 4C9	67.7	41
PHILIP ENVIRONMENTAL INC.	171 BRANT ST. MOTOR VEHICLE (OPERATING FLUID) HAMILTON CITY ON L8L 4C9	67.7	41
Amcan Castings Limited	9 Hillyard St Hamilton ON L8L 6B2	95.8	48
	10 Hillyard st. AMCAN <unofficial> Hamilton ON</unofficial>	111.7	<u>54</u>
AMCAN CASTINGS	10 HILLYARD ST HAMILTON PLANT. 10 HILLARD ST. HAMILTON CITY ON	111.7	<u>54</u>
AMCAN CASTINGS	10 HILLARD ST. HAMILTON PLANT. 10 HILLARD ST. HAMILTON CITY ON	111.7	<u>54</u>
UNION GAS LTD.	BIRCH RD AT CNR TRACKS PIPELINE/COMPRESSOR STATION HAMILTON CITY ON	160.5	68
CANADIAN LIQUID AIR	LIQUID AIR 680 BURLINGTON STREET EAST. HAMILTON PLANT 680 BURLINGTON STREET EAST	163.1	<u>69</u>
UNKNOWN	HAMILTON CITY ON 33 PRINCESS ROAD HAMILTON CITY ON L8L 3K4	164.5	71
CURRIE PRODUCTS	IN FRONT OF 350 WENTWORTH NORTH HAMILTON PLANT 350 WENTWORTH STREET NORTH	168.6	73
Protective Barriers Inc.	HAMILTON CITY ON 350 Wentworth Street North Hamilton ON L8L 5W3	168.6	<u>73</u>
PHILIP ENVIRONMENTAL INC.	BRANT ST., OFF SHERMAN AVE. N. MOTOR VEHICLE (OPERATING FLUID) HAMILTON CITY ON	181.6	80
PHILIP ENTERPRISES	237 BRANTFORD ST. HAMILTON WASTE DISPOSAL SITE. HAMILTON CITY ON	181.6	80
Newalta Industrial Services Inc.	37 Brant St. NEWALTA <unofficial> Hamilton ON</unofficial>	195.4	86

<u>Site</u>	<u>Address</u>	Distance (m)	Map Key
TRANSPORT TRUCK	PRINCESS AND MILTON STREETS. MOTOR VEHICLE (OPERATING FLUID) HAMILTON CITY ON	211.7	92
Brander Truck <unofficial></unofficial>	777 Brant St. Hamilton ON	227.5	<u>100</u>
PHILIP ENTERPRISES	BURLINGTON AND BIRCH OR SHERMAN HAMILTON WASTE DISPOSAL SITE. HAMILTON CITY ON	227.7	101
TRANSPORT TRUCK	BURLINGTON AT BIRCH MOTOR VEHICLE (OPERATING FLUID) HAMILTON CITY ON	227.7	101
WESTINGHOUSE CANADA INC.	VAPOUR TANK SYSTEM POWER SYSTEMS ON MYLER AVE. HAMILTON CITY ON	247.4	<u>111</u>
WESTINGHOUSE CANADA INC.	30 MILTON AVE. POWER SYSTEMS ON MYLER AVE. HAMILTON CITY ON L8L 6E6	247.4	<u>111</u>

## **VAR** - TSSA Variances for Abandonment of Underground Storage Tanks

A search of the VAR database, dated Oct 31, 2016 has found that there are 1 VAR site(s) within approximately 0.25 kilometers of the project property.

Site	<u>Address</u>	Distance (m)	Map Key
GENERAL CABLE CORPORATION	42 NIAGARA ST HAMILTON ON L8L 6A2	180.1	<u>78</u>

## WDS - Waste Disposal Sites - MOE CA Inventory

A search of the WDS database, dated Nov 30, 2016 has found that there are 13 WDS site(s) within approximately 0.25 kilometers of the project property.

<u>Site</u>	Address	Distance (m)	Map Key
Hotz Environmental Services Inc.	6 Hillyard St Hamilton City ON L8L 4C8	8.4	<u>14</u>
Hotz Environmental Services Inc.	6 Hillyard St Hamilton ON	8.4	14
	3 HILLYARD ST., HAMILTON BARTON ON	14.4	<u>16</u>
	3 Hillyard Street Hamilton ON L8L 6A9	14.4	16
	77 Brant Street Hamilton ON	59.4	<u>39</u>
	77 Brant Street Hamilton ON	59.4	<u>39</u>
Waste Management of Canada Corporation	77 Brant Street Hamilton ON	59.4	39
Newalta Industrial Services Inc.	237 Brant St Hamilton ON	181.6	80
Newalta Industrial Services Inc.	237 Brant St Hamilton ON	181.6	80

<u>Site</u>	<u>Address</u>	Distance (m)	Map Key
Newalta Industrial Services Inc.	237 Brant St Hamilton City ON L8L 4E3	181.6	<u>80</u>
Newalta Industrial Services Inc.	237 Brant St Hamilton ON	181.6	80
	237 Brant Street Hamilton ON L8L 4E1	181.6	80
Newalta Industrial Services Inc.	237 Brant St Hamilton ON	181.6	80

## WDSH - Waste Disposal Sites - MOE 1991 Historical Approval Inventory

A search of the WDSH database, dated Up to Oct 1990\* has found that there are 1 WDSH site(s) within approximately 0.25 kilometers of the project property.

Site	Address	Distance (m)	<u>Map Key</u>
	Burlington & Birch HAMILTON ON	217.6	96

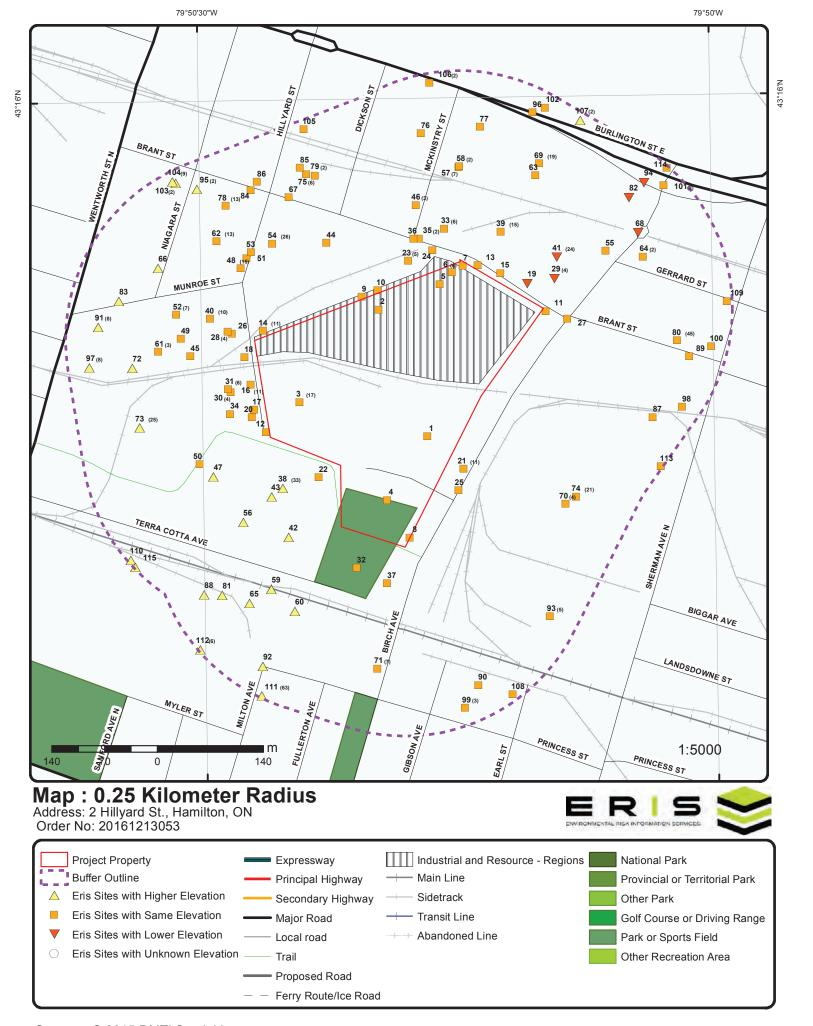
## **WWIS** - Water Well Information System

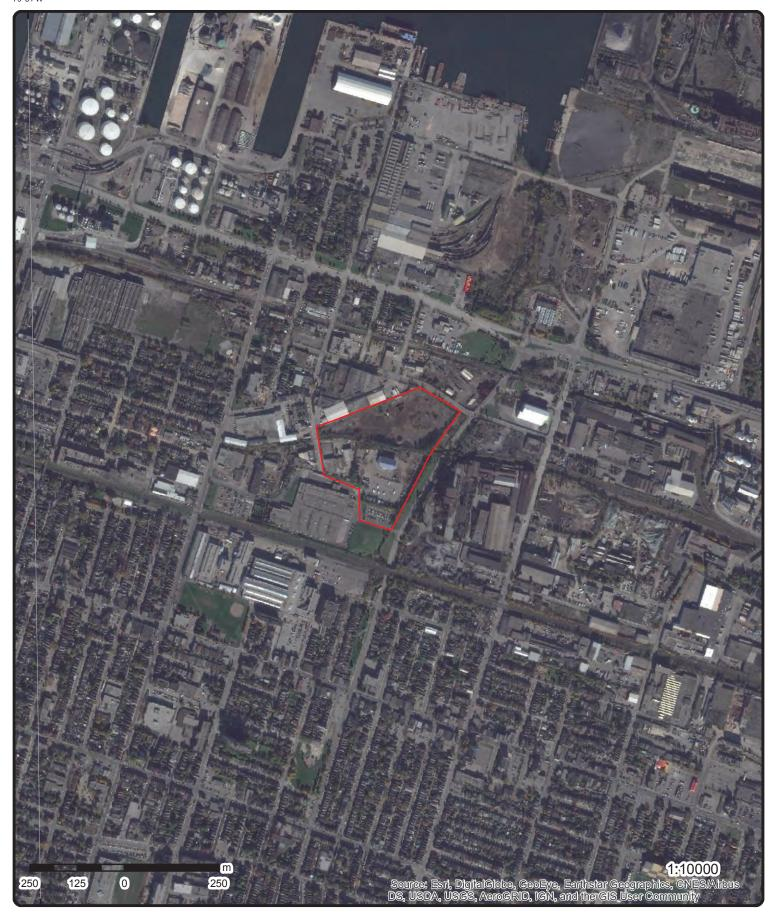
A search of the WWIS database, dated Jun 30, 2016 has found that there are 22 WWIS site(s) within approximately 0.25 kilometers of the project property.

<u>Site</u>	Address lot 9 con 1 HAMILTON ON	Distance (m) 0.0	Map Key
	ON	0.0	<u>5</u>
	Hamilton ON	3.1	9
	Hamilton ON	4.0	<u>10</u>
	HAMILTON ON	15.2	17
	ON	29.4	<u>25</u>
	ON	91.8	<u>47</u>
	ON	99.9	50
	HAMILTON ON	124.1	59
	ON	127.5	60
	HAMILTON ON	157.8	<u>65</u>

<u>Site</u>
-------------

<u>Address</u>	Distance (m)	Map Key
ON	177.6	<u>77</u>
Hamilton ON	181.7	<u>81</u>
HAMILTON ON	186.8	83
ON	192.0	<u>85</u>
ON	201.6	<u>87</u>
ON	202.4	88
	214.3	95
HAMILTON ON	224.7	98
ON	245.6	110
HAMILTON ON	247.9	113
ON	248.0	115
HAMILTON ON		110





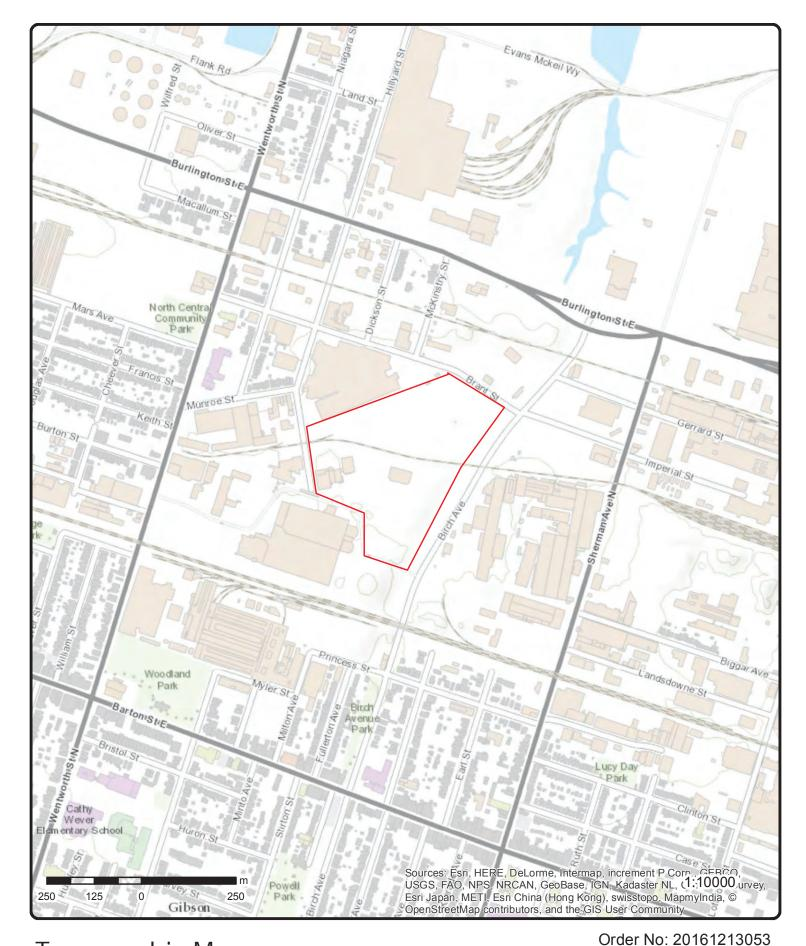
**Aerial** 

Address: 2 Hillyard St., Hamilton, ON

Source: ESRI World Imagery







# Topographic Map

Address: 2 Hillyard St., Hamilton, ON

Source: ESRI World Topographic Map



© Ecolog ERIS Ltd

## **Detail Report**

Map Key	Number Record		Direction/ Distance (m)	Elevation (m)	Site		DB
<u>1</u>	1 of 1		-/0.0	79.8	lot 9 con 1 HAMILTON ON		wwis
Well ID: Construction Primary Wate Sec. Water U Final Well St Specific Cap	ter Use:: Jse:: tatus:: pacity::	6814416 Observat			Lot: Concession: Concession Name: Easting NAD83:: Northing NAD83:: Zone::	009 01 Con	
Municipality County:		HAMILTO WENTWO			UTM Reliability::		
Bore Hole Im  Bore Hole ID  DP2BR: Code OB: Code OB De: Open Hole: Date Comple Remarks: Zone: East 83: North 83: UTMRC: UTMRC Desc Location Met Org CS: Elevation: Elevrc: Elevrc Descr Location Source Revis Improvement Supplier Con Spatial Statu	scription: eted: cription: thod: urce Date: sion Comm t Location i	Source:	 11558397 o Overburden 24-NOV-05 17 594308 4790637 3 margin of error : 10 wwr UTM83 82.54	- 30 m			
Overburden a Materials Inte	and Bedroo	ck					
Formation ID Layer: General Colo Most Commo Other Materia Other Materia Formation To Formation El	or: on Material: als: als: op Depth: nd Depth:		933057564 1 BROWN SILT CLAY SAND 0 7				
Annular Space Sealing Reco		nment	-				
 Plug ID: Layer:			 933295531 1				

Мар Кеу	Number of Records	Direction/ Distance (m)	Elevation (m)	Site	DB
Plug From:		0			
Plug To:		.3			
Plug Depth U	JOM:	m			
Plug ID:		933295532			
Layer: Plug From:		2 .3			
Plug To:		3.8			
Plug Depth U	IOM·	m			
	· · · · · · · · · · · · · · · · · · ·				
Use	onstruction & Well				
 Method Cons	struction ID:	966814416			
	struction ID.	6			
Method Cons		Boring			
	d Construction:	9			
Pipe Informa	tion				
Pipe ID:	L	11568004			
Casing Num Comment:	ber:	1			
Alt Name:					
All Name.					
Construction	Record - Casing				
	ŭ				
Casing ID:		930881069			
Layer:	u Matarial	1 DLASTIC			
Open Hole o		PLASTIC			
Depth From:		0 4			
Depth To: Casing Diam	otor:	5			
Casing Diam		cm			
Casing Dept		m			
Construction	n Record - Screen				
Screen ID:		933418943			
Layer:		1			
Slot:	Domáh.	10			
Screen Top I Screen End		4 7			
Screen Mate		5			
Screen Dept		m			
Screen Diam	eter UOM:	cm			
Screen Diam		6.4			
Hole Diamete	er				
 Hole ID:		 11690530			
Diameter:		21			
Depth From:		0			
Depth To:		7			
Hole Depth U		m			
Hole Diamete	er UOM:	cm			
<u>2</u>	1 of 1	-/0.0	79.8	East End Dump	ANDR

Hamilton ON L8H

Order No: 20161213053

Legal Description: Barton Con 1 Lots 9-10 pt

Elevation DB Map Key Number of Direction/ Site Records Distance (m) (m)

Infill of Sherman Inlet vicinity of Brant St Location Description:

Municipality: Hamilton City **Current Municipality:** Hamilton City

Hamilton-Wentworth Region RM:

Facility: Dump 1915-64 Date Active:

Date Begun:

1964 Date Complete:

Area (Ha):

Landfill Type: Open marsh fill Sherman Inlet Group Name: Operated By: Hamilton C MOEE 0034 (alt) Serial: NTS: 30M05

Diameter (m):

#### Historical Summary:

Hamilton East End Dump Report on filling in Coal Oil Inlet and Sherman Ave. This inlet lay N of Wentworth St disposal works. Effluent from tanks discharges into inlet. Inlet budgeted to be filled in 150,000 cu yds and sewage discharge diverted. A F McCallum City Engineer (Hamilton City Council Minutes 14 Sep 1915 p609-610). Details of an agreement between Goldin and the city for dump salvage. City had previously been picking salvage with two men, Goldin now takes this over. Goldin required to co[operate with dump leveling and not interfere with smooth operation of dumps (Hamilton City Council Minutes 14 Sep 1920 p908). City Engineer E H Gray reports on agreement made between Simon Goldin and City 14 Sep 1920 allowing Goldin to pick the West End and Brant St dumps for \$1500 pa. Mr. Goldin has asked for contract to be terminated as he was losing money, or have his fee cut in half. Department has placed two men at dump picking, Salvage dept takes over pickings, proceeds split with garbage dept (Hamilton City Council Minutes 24 Nov 1920 p. 1085). Salvage dept re garbage dump pickings, Goldin, Simon garbage dump agreement rescinded. Simon Goldin had contracted for picking of West End and Brant St dumps, this work to be undertaken now by Works Department, contract cancelled (Hamilton City Council Minutes 24 Nov 1920 p. 1087). Dump Fire on ...nt street 10 Aug 1930 (Hamilton Herald 11 Aug 1930 p1). 1954 APM Sherman inlet filled to N of Burlington St, its footprint is just about evident, but developed and difficult top identify as landfill [YUML: 1954 APM 433794E]. Board of Works report of 26 Feb 1952 recommends second shift at incinerator to alleviate conditions on the present East End Dump. Board of Control recommends this be deferred (Hamilton City Council Minutes 26 Feb 1952 p150, Incinerator). Surveyor General 1952 Shows that Sherman Inlet has vanished south of Burlington Street and that Brant St has been completed across the line of Birch Ave. Barton Con 1 Lots 9-10 pt. [YUML G3524 H32A1 14 1952: Surveyor General, Ottawa The City of Hamilton and Vicinity Federal Electoral Districts The Representation Act 1952 Drawn and printed by the Surveys and mapping Branch, Ottawa, 1952]. City dumps policy of operation: Report recommends: West End dump to be open 7-4 M-F excluding holidays. East End dump open 7-4 M-F and 7-9 Saturdays. Shelter to be provided for watchman at East End dump, telephone and electric light, watch 24-7-52. Pickers permitted on dumps 7-3.30 M-F, weekly license fee of \$1. Institution of 24-7-52 watch at East End dump from May 15th (Hamilton City Council Minutes 1952 26 May 1952 Report of the Board of Control p443). In August-September 1950 there was a major strike of Hamilton's municipal outdoor workers (Toronto August 10 1950 p. 1; September 9 1950 p. 1). Newspaper coverage of the strike mentions that there were civic dumps in both the east and west ends of the city. Initially the mayor hoped to keep the dumps and incinerator open (Toronto Star August 10 1950 p. 1), but this did not happen. Pickets turned back the trucks and other vehicles which tried to take privately hauled waste to the dump (Toronto Star August 11 1950 p. 1). On August 15 there was serious trouble at the East End Dump when a car struck two pickets and police intervened (Toronto Star August 15 1950 p. 2). On August 17, shortly after midnight, a serious fire broke out in the swamp located between the East End Dump and the International harvester factory. Flames shot 100' into the air. The fire started in the dump, destroying a dumpman's shack, but the marsh ignited because it had been contaminated with oil leaking from an intake pipe at the plant. Hamilton's Mayor said that fires were frequent on the marsh (Toronto Star August 17 1950 pp. 1-2). On September 9 there was more violence at the East End dump. Police and strikers clashed when private vehicles tried to enter the dump. Traffic became backed up on Beach Road as cars waited to use the dump (Toronto Star September 9 1950 p. 1). The East End Dump appears to have been the scene of the most serious disturbances which accompanied the strike. At one point the works of the International Harvester plant threatened to march to the picket line at the dump en masse in a show of sympathy. The East End Dump was located on the road to Burlington beach (Toronto Star August 11 1950 p. 1). On August 17, shortly after midnight, a serious fire broke out in the swamp located between the East End Dump and the International harvester factory. Flames shot 100' into the air. The fire started in the dump, destroying a dumpman's shack, but the marsh ignited because it had been contaminated with oil leaking from an intake pipe at the plant. Hamilton's Mayor said that fires were frequent on the marsh (Toronto Star August 17 1950 pp. 1-2). Hamilton East End Dump A photograph of the picket lines at Hamilton's East End Dump, during the 1950 Strike was published in October 1950 (Civic Administration October 1950 p. 38). The dump was negelected during the strike, and no regular burning occurred. Rats, insects and smells were more obvious than normal. The MOH brought in DDT foggers and teated the dump with 6% DDT for fly control (Civic Administration October 1950 pp. 38-9, 66). In November 1956 Hamilton operated 3 sanitary landfills with tractor spreaders (Municipal Utilities Magazine November 1956 p. 62). In October 1963 Hamilton's East End dump had a life expectancy of one more year. The East End site was not being operated as a sanitary landfill as of October 1963. Private trucks preferred to dump here rather than haul loads up Hamilton Mountain. To save dump space, they were banned from this site in about 1963 (Civic Administration October 1963 p. 47).

Waste Type: UTM X Nad 27: UTM Y Nad 27: UTM Zone:

Мар Кеу	Number of Records	Direction/ Distance (m)	Elevation (m)	Site	DB
3	1 of 17	-/0.0	79.8	2 Hillyard Street Hamilton ON L8L 8J9	CA
Certificate #: Application of Issue Date: Approval Type Status: Application of Client Name: Client Addret Client City:: Client Postal Project Description	Year:  pe: Type: :: ss:: Code::		93) Inc. nue North or the installation c	f a fume and dust control system discharging emissions to a equipment at this facility comprises metal smelting furnaces	
Contaminant Emission Co			killiaries, an extrud	ing machine and a finished product bake oven.	osmpioto mai
<u>3</u>	2 of 17	-/0.0	79.8	Welco Castings (1993) Inc 2 Hillyard Street HAMILTON ON L8L 8J9	EBR
Company Na Year: Notice Date: EBR Registr		2000 IA00E0510			
Ministry Ref. No.: Notice Type: Instrument Type: Proposal Date: Location: Proponent Address:		3/20/00 2 Hillyard Street,Ha	milton, OntarioHAI	the natural environment other than water (i.e. Air) MILTON Forth Avenue North, Hamilton, Ontario, L8H 4T8	
<u>3</u>	3 of 17	-/0.0	79.8	Duke Electric Ltd 2 Hillyard Street Hamilton ON L8L 7W7	GEN
PO Box Num Status: Country: Generator #: Approval Yrs SIC Code: SIC Descript	s::	Registered Canada ON4574853 As of Sep 2016			
Details Waste Code: Waste Descr		243 D PCB			
<u>3</u>	4 of 17	-/0.0	79.8	NIAGARA PAINT & CHEMICAL COMPNAY LIMITED 2 HILLYARD STREET HAMILTON ON L8L 8J9	GEN
PO Box Num Status:	):				
Country: Generator #:		ON0259700			

Map Key	Number of Records	Direction/ Distance (m)	Elevation (m)	Site	DB
Approval Yrs: SIC Code: SIC Description		98 3751 PAINT & VARNISH	l IND.		
Details Waste Code: Waste Descri	ption:	145 PAINT/PIGMENT/0	COATING RESIDUES		
Waste Code: Waste Descri	ption:	211 AROMATIC SOLV	ENTS		
3	5 of 17	-/0.0	79.8	1521020 ONTARIO INC 2 HILLLYARD STREET HAMILTON ON L8L8J9	GEN
PO Box Num: Status: Country: Generator #: Approval Yrs: SIC Code: SIC Description	::	ON3216291 2012 238210 Electrical Contracto	ors		
<u>3</u>	6 of 17	-/0.0	79.8	Duke Electric Ltd 2 Hillyard Street Hamilton ON L8L 7W7	GEN
PO Box Num: Status: Country: Generator #: Approval Yrs: SIC Code: SIC Description	::	ON4574853 2011 238210			
3	7 of 17	-/0.0	79.8	Duke Electric Ltd 2 Hillyard Street Hamilton ON L8L 7W7	GEN
PO Box Num: Status: Country: Generator #: Approval Yrs: SIC Code: SIC Description	::	ON4574853 As of May 2015			
Details Waste Code: Waste Descri	ption:	243 PCB			
<u>3</u>	8 of 17	-/0.0	79.8	NIAGARA PAINT & CHEMICAL CO LTD 28-008 2 HILLYARD ST P.O. BOX 402, STATION "B" HAMILTON ON L8L 8J9	GEN
PO Box Num: Status:	•				

DB Map Key Number of Direction/ Elevation Site Records Distance (m) (m) Country: Generator #: ON0259700 Approval Yrs:: 92,93,94,95,96,97 SIC Code: 3751 SIC Description: PAINT & VARNISH IND. --Details--145 Waste Code: Waste Description: PAINT/PIGMENT/COATING RESIDUES Waste Code: 211 AROMATIC SOLVENTS Waste Description: 9 of 17 -/0.0 79.8 NIAGARA PAINT & CHEMICAL CO LTD 3 **GEN** 2 HILLYARD ST P.O. BOX 402, STATION "B" HAMILTON ON L8L 8J9 PO Box Num: Status: Country: ON0259700 Generator #: Approval Yrs:: 86,87,88,89,90 SIC Code: 3751 SIC Description: PAINT & VARNISH IND. --Details--Waste Code: PAINT/PIGMENT/COATING RESIDUES Waste Description: Waste Code: Waste Description: AROMATIC SOLVENTS -/0.0 79.8 **1521020 ONTARIO INC** 3 10 of 17 **GEN** 2 HILLLYARD STREET HAMILTON ON L8L8J9 PO Box Num: Status: Country: Generator #: ON3216291 Approval Yrs:: 2011 238210 SIC Code: SIC Description: 11 of 17 -/0.0 79.8 **Duke Electric Ltd** 3 **GEN** 2 Hillyard Street Hamilton ON L8L 7W7 PO Box Num: Status: Country: Generator #: ON4574853 2012 Approval Yrs:: SIC Code: 238210 **Electrical Contractors** SIC Description:

Мар Кеу	Number of Records	Direction/ Distance (m)	Elevation (m)	Site	DB
3	12 of 17	-/0.0	79.8	Duke Electric Ltd 2 Hillyard Street Hamilton ON	GEN
PO Box Num Status: Country:	:				
Generator #:		ON4574853			
Approval Yrs SIC Code:		2013 238210			
SIC Descripti	ion:	ELECTRICAL CON	ITRACTORS, ELE	CTRICAL CONTRACTORS AND OTHER WIRING	
Details					
Waste Code: Waste Descri		243 PCBS			
	•				
<u>3</u>	13 of 17	-/0.0	79.8	NIAGARA PAINT & CHEMICAL BOX 402, STN. B; 2 HILLYARD STREET HAMILTON ON L8L 8J9	NPCB
Company Co Industry:	ode:	O0394 Other			
Site Status: Transaction I		10/24/1990			
Inspection D	ate:	8/9/1989			
Details Label: Serial No.:					
PCB Type/Co Location: Item/State: No. of Items:		Askarel			
Manufacture	r:	In-Use			
Contents:		4.50 L			
<u>3</u>	14 of 17	-/0.0	79.8	NIAGARA PAINT & CHEMICAL 2 HILLYARD STREET BOX 402 STN. B Hamilton ON L8L 8J9	NPCB
Company Co	ode:	O0394			
Industry: Site Status:		Other In- Use			
Transaction I		8/9/1989			
Inspection D	ate:	8/9/1989			
Details Label: Serial No.:					
PCB Type/Co Location: Item/State:	ode:	Askarel/Askarel			
No. of Items: Manufacture Status: Contents:		In-Use			

Map Key Number of Direction/ Elevation Site DB Records Distance (m) (m)

-/0.0 79.8 NIAGARA PAINT & CHEMICAL BOX 402. STN. B 2 HILL YARD STREET

HAMILTON ON L8L 8J9

**NPCB** 

SCT

Order No: 20161213053

Company Code: 00394 Industry: OTHER

15 of 17

Site Status: INSPECTED SITES (NON FEDERAL)

 Transaction Date:
 10/24/1990

 Inspection Date:
 8/9/1989

--Details--

3

 Label:
 OR48446

 Serial No.:
 993507

PCB Type/Code: ASKAREL/ASKAREL

Location: Item/State:

Item/State: CAPACITOR/FULL

No. of Items:

Manufacturer: Status: IN-USE

Status: IN-USE Contents: 4.5 L

 Label:
 OR48445

 Serial No.:
 993508

PCB Type/Code: ASKAREL/ASKAREL

Location:

Item/State: CAPACITOR/FULL

No. of Items:

Manufacturer:

Status: IN-USE Contents: 4.5 L

 Label:
 OR48447

 Serial No.:
 993509

PCB Type/Code: ASKAREL/ASKAREL

Location:

Item/State: CAPACITOR/FULL

No. of Items:

Manufacturer:

Status: IN-USE Contents: 4.5 L

3 16 of 17 -/0.0 79.8 WELCO CASTINGS (1993) INC.

2 Hillyard St

Hamilton ON L8L 8J9

 Established:
 1993

 Plant Size (ft²):
 5500

 Employment:
 7

--Details--

**Description:** Non-Ferrous Die-Casting Foundries

SIC/NAICS Code: 331523

**Description:** Non-Ferrous Foundries (except Die-Casting)

SIC/NAICS Code: 331529

**Description:** Coating, Engraving, Heat Treating and Allied Activities

SIC/NAICS Code: 332810

Description: All Other Electrical Equipment and Component Manufacturing

SIC/NAICS Code: 335990

Мар Кеу	Number Records		Elevation n) (m)	Site	DB
3	17 of 17	-/0.0	79.8	NIAGARA PAINT INC. 2 HILLYARD ST HAMILTON ON L8L 8	SCI
Established: Plant Size (ft Employment	t²):	1945 35000 35			
Details Description: SIC/NAICS C		PAINTS, VARNI 2851	SHES, LACQUERS,	, ENAMELS, AND ALLIED Pf	RODUCTS
<u>4</u>	1 of 1	-/0.0	79.8	ON	BORE
Borehole ID Use: Drill Method Easting:: Location Ac Elev. Reliab Note:: Total Depth Township:: Lot:: Completion Primary Wan	d:: ccuracy:: ility m:: Date::	623487 Geotechnical/Geological In Power auger 594254 6.6 JUN-1967 Not Used	nvestigation	Type: Status:: UTM Zone:: Northing:: Orig. Ground Elev m:: DEM Ground Elev m:: Primary Name:: Concession:: Municipality: Static Water Level:: Sec. Water Use::	Borehole 17 4790553 81 80
Details Stratum ID: Bottom Dep		218429678 2.0		Top Depth(m): Stratum Desc:	0.0 FILL,BRICK,CINDERS, GRAVEL. MAN- MADE,LOOSE,MIXED, AGE POST-GLACIAL.
Stratum ID: Bottom Dep		218429679 6.6		Top Depth(m): Stratum Desc:	2.0 TILL,SILT,CLAY. BROWN,GLACIAL,VERY SOFT, AGE GLACIAL. 019 022 000000070006502
<u>5</u>	1 of 1	-/0.0	79.8	ON	wwis
Well ID: Constructio Primary Wa Sec. Water I Final Well S Specific Cal Municipality County:	ter Use:: Use:: tatus:: pacity::	7256327  HAMILTON CITY (BARTO WENTWORTH	N)	Lot: Concession: Concession Name: Easting NAD83:: Northing NAD83:: Zone:: UTM Reliability::	
Bore Hole In	formation	_			
Bore Hole ID DP2BR: Code OB: Code OB De Open Hole: Date Comple	scription:	1005870874			
Date Comple Remarks:	eted:	13-JAN-15			

Мар Кеу	Number of Records	Direction/ Distance (m)	Elevation (m)	Site	DB
Zone: East 83: North 83: UTMRC:		17 594324 4790838 4			
UTMRC Desc Location Met Org CS: Elevation: Elevrc: Elevrc Descri Location Sou	hod: iption:	margin of error : 30 wwr UTM83	m - 100 m		
Improvement					
<u>6</u>	1 of 6	-/0.0	79.8	BRANT HILL RECYCLING 80 BRANT ST HAMILTON ON L8L4C8	AUWR
Code: Facility: Description: List Name:		01169400 SCRAP METALS			
<u>6</u>	2 of 6	-/0.0	79.8	BRANT HILL RECYCLING 80 BRANT ST HAMILTON ON L8L 4C8	AUWR
Code: Facility: Description: List Name:		01169400 SCRAP METALS			
<u>6</u>	3 of 6	-/0.0	79.8	ZBX Hamilton Inc. and Dreher Investments (Hamilton I), Inc. 80 Brant St Hamilton ON L8L 4C8	EBR
Company Nai Year: Notice Date:	me:	2011			
EBR Registry Ministry Ref. Notice Type:	No.:	011-2559 6407-8DNKYX Instrument Proposa			
Instrument Ty Proposal Date Location: Proponent Ad	e:	February 11, 2011 80 Brant Street Han	nilton L8L 7W2	ery 406 Hamilton Ontario Canada L8L 7W2	
<u>6</u>	4 of 6	-/0.0	79.8	LAX IRON & STEEL LIMITED 24-244 80 BRANT STREET HAMILTON ON L8L 4C8	GEN
PO Box Num: Status:	:				

Status:

DB Number of Direction/ Elevation Site Map Key Records Distance (m) (m) Country: Generator #: ON0580100 Approval Yrs:: 92,93,94 SIC Code: 0007 SIC Description: LETTER ACKNOWLEDG. -/0.0 79.8 6 5 of 6 LAX IRON & STEEL LIMITED **GEN 80 BRANT STREET** HAMILTON ON L8L 4C8 PO Box Num: Status: Country: ON0580100 Generator #: 86,87,88,89,90 Approval Yrs:: 0007 SIC Code: SIC Description: LETTER ACKNOWLEDG. 6 of 6 -/0.0 79.8 80 BRANT STREET, HAMILTON 6 INC ON 2308774 Incident ID: Incident Number: 157920 Attribute Category: FS-Perform L1 Incident Insp Open L1 Incident Inspection Status Code: **EXPLOSION - 80 BRANT STREET, HAMILTON** Incident Location: Drainage System: Sub Surface Contam.: Aff. Prop. Use Water: Contam. Migrated: Contact Natural Env.: Near Body of Water: Approx. Quant. Rel.: Equipment Model: Serial No: Residential App. Type: Commercial App. Type: Industrial App. Type: Institutional App. Type: Venting Type: Vent Connector Mater.: Vent Chimney Mater.: Notes: Pipeline Type: Pipeline Involved: Pipe Material: Depth Ground Cover: Regulator Location: Regulator Type: Operation Pressure: Occurence Narrative: Cutting Torches were being used with Propane and Oxygen Liquid Prop Make: Liquid Prop Model: Liquid Prop Serial No: **Equipment Type:** Cylinder Capacity: Cylinder Capac. Units:

Order No: 20161213053

Cylinder Material Type: Tank Capacity: Tank Material Type: Tank Storage Type: Tank Location Type:

Number of Direction/ Site DB Map Key Elevation Records Distance (m) (m)

Pump Flow Rate Capac.:

Liquid Prop Notes: Cutting Torch was being used with Propane and Oxygen

1 of 1 -/0.0 79.8 7 **BORE** ON

Borehole ID: 621533

Geotechnical/Geological Investigation Use:

10.7

218421373

Drill Method:: Power auger

594354 Easting::

Location Accuracy:: Elev. Reliability

Note::

Total Depth m::

Township::

Lot::

Completion Date:: MAR-1968

Primary Water Use:: Not Used

--Details--

Stratum ID:

218421372 Stratum ID:

Bottom Depth(m):

Bottom Depth(m): 6.7

Stratum ID: 218421374

Bottom Depth(m): 8.2

218421375 Stratum ID:

Bottom Depth(m): 86

218421376 Stratum ID:

10.7 Bottom Depth(m):

79.8

Borehole ID: 623488 Type: Geotechnical/Geological Investigation

-/0.0

Drill Method:: Power auger

594284 Easting::

1 of 1

Location Accuracy:: Elev. Reliability

Note::

Total Depth m:: 9.1 Township::

Lot::

8

Use:

Completion Date:: JUN-1967

Primary Water Use:: Not Used

--Details--

Stratum ID: 218429680

Bottom Depth(m): 1.2

Stratum ID: 218429681 Borehole

Type: Status::

UTM Zone:: 17 4790863 Northing:: Orig. Ground Elev m:: 77.7

DEM Ground Elev m:: 81.7

Primary Name:: Concession::

Municipality:

Static Water Level:: -999.9

Sec. Water Use::

0.0 Top Depth(m):

Stratum Desc: FILL, SOIL, CLAY, CINDERS. MAN-MADE, AGE

POST-GLACIAL.

5 5 Top Depth(m):

Stratum Desc: ORGANIC. BLACK, AGE POST-GLACIAL.

Top Depth(m):

Stratum Desc: SILT, CLAY, PEAT. BROWN, SOFT, AGE

GLACIAL.

Top Depth(m): 82

Stratum Desc: SILT, CLAY. GREEN, AGE GLACIAL.

Top Depth(m):

Stratum Desc: SILT, CLAY. BROWN, AGE GLACIAL.

000000600180005002200050028302000090

**BORE** 

ON

Borehole

Status::

UTM Zone:: 17 Northing:: 4790503 Orig. Ground Elev m:: 80.7

**DEM Ground Elev m::** 80.3

Primary Name:: Concession::

Municipality: Static Water Level::

-999.9

Sec. Water Use::

Top Depth(m): 0.0

Stratum Desc: FILL, BRICK, CINDERS, GRAVEL. MAN-

MADE, LOOSE, MIXED, AGE POST-GLACIAL.

Order No: 20161213053

Top Depth(m): 1.2

Map Key	Numbe Record		Direction/ Distance (m)	Elevation (m)	Site	DB
Bottom Dep	th(m):	5.2			Stratum Desc:	TILL,SILT,CLAY. GREEN,GLACIAL,VERY SOFT, AGE GLACIAL.
Stratum ID: Bottom Dep	th(m):	218429682 8.7			Top Depth(m): Stratum Desc:	5.2 SILT,SILT,CLAY,SAND.GREEN,GLACIAL,SOF T,LAYERED, AGE GLACIAL.
Stratum ID: Bottom Dep	th(m):	218429683 9.0			Top Depth(m): Stratum Desc:	8.7 TILL,SILT,CLAY. GREEN,GLACIAL,VERY SOFT, AGE GLACIAL.
Stratum ID: Bottom Dep	th(m):	218429684 9.1			Top Depth(m): Stratum Desc:	9.0 BEDROCK,SHALE. RED,VERY DENSE,WEATHERED, AGE SILURIAN. 020 030 010

9 1 of 1 NNW/3.1 79.8

*Well ID:* 7126446

Construction Date::

Primary Water Use:: Monitoring

Sec. Water Use:: Final Well Status:: Specific Capacity::

Municipality: HAMILTON CITY
County: WENTWORTH

**Bore Hole Information** 

-

**Bore Hole ID:** 1002579533

DP2BR: Code OB:

Code OB Description:

Open Hole:

Date Completed: 02-JUL-09

Remarks: Zone:

Zone: 1/ East 83: 594221 North 83: 4790821

UTMRC: 4

UTMRC Description: margin of error : 30 m - 100 m

Location Method:wwrOrg CS:UTM83Elevation:81.05

Elevrc:

Elevrc Description: Location Source Date: Source Revision Comment: Improvement Location Source: Improvement Location Method:

Supplier Comment: Spatial Status:

<del>--</del>

Overburden and Bedrock Materials Interval

-

Formation ID: 1002639149
Layer: 1
General Color: GREY
Most Common Material: GRAVEL

Other Materials:SANDOther Materials:DIRTYFormation Top Depth:0

Hamilton ON

Lot: Concession: Concession Name: Easting NAD83:: Northing NAD83:: Zone::

UTM Reliability::

Map Key	Number of Records	Direction/ Distance (m)	Elevation (m)	Site	DB
	nd Depth: nd Depth UOM:	12 ft			
 Formation ID Layer:	:	 1002639150 2			
General Colo Most Commo		BROWN CLAY			
Other Materia Other Materia		SILT			
Formation To Formation En		12 18			
	nd Depth UOM:	ft 			
Annular Space Sealing Reco	ce/Abandonment ord				
Plug ID:		1002639152 1			
Layer: Plug From:		0			
Plug To: Plug Depth U	IOM:	1 ft			
 Plug ID:		1002639153			
Layer: Plug From:		2 1			
Plug To: Plug Depth U	ЮМ:	7 ft			
 Plug ID:		 1002639154			
Layer: Plug From:		3 7			
Plug To: Plug Depth U	IOM:	18 ft			
	onstruction & Well	-			
 Method Cons	struction ID:	 1002639159			
Method Cons	struction Code: struction:	9 Driving			
Other Method	d Construction:				
Pipe Informa	tion				
Pipe ID: Casing Numb	her-	1002639148 0			
Comment: Alt Name:	,,,,				
	Record - Casing				
 Casing ID:	rrecera eacing	 1002639156			
Layer: Open Hole or	· Matarial	1 PLASTIC			
Depth From:	wateriai.	0			
Depth To: Casing Diam		8 1.5			
Casing Diam Casing Depti		inch ft			
Construction	Record - Screen				
Screen ID: Layer:		1002639157 1			
Slot:		10			

Map Key	Number Records		Direction/ Distance (m)	Elevation (m)	Site	DB
Screen Top I Screen End I Screen Mate Screen Depti Screen Diam Screen Diam 	Depth: rial: h UOM: eter UOM: eter:		8 : nch .8			
	<del>5</del> 1					
Hole ID: Diameter: Depth From: Depth To: Hole Depth U Hole Diamete	ЈОМ:	3 0 1 ft	8 : nch			
			-			
10	1 of 1		N/4.0	79.8	Hamilton ON	wwis
Well ID: Construction Primary Wate Sec. Water U Final Well St Specific Cap Municipality: County:	er Use:: lse:: atus:: acity::	7126447 Monitoring HAMILTON WENTWOR			Lot: Concession: Concession Name: Easting NAD83:: Northing NAD83:: Zone:: UTM Reliability::	
Bore Hole In	formation					
Bore Hole ID DP2BR: Code OB: Code OB Des		1	002579536			
Open Hole: Date Comple	ted:	0	3-JUL-09			
Remarks: Zone:		1	7			
East 83: North 83: UTMRC: UTMRC Desc Location Met Org CS:		5 4 4 m w	94242 790830	m - 100 m		
Elevation: Elevrc:			1.41			
Elevro Descr Location Sou Source Revis Improvement Improvement Supplier Con Spatial Statu	urce Date: sion Comme t Location S t Location N nment:	Cource:				
Overburden a Materials Inte		k				
Formation ID Layer:		1	002639163			

GREY GRAVEL SAND

DIRTY

General Color: Most Common Material: Other Materials: Other Materials:

Map Key	Number of Records	Direction/ Distance (m)	Elevation (m)	Site	DB
Formation To Formation El Formation El		0 8 ft 			
Formation ID Layer: General Cold		1002639164 2 BROWN			
Most Commo Other Materia Other Materia	als: als:	CLAY SILT			
Formation To Formation El Formation El		8 18 ft			
Annular Space Sealing Reco	ce/Abandonment ord				
Plug ID: Layer: Plug From:		1002639166 1 0			
Plug To: Plug Depth U	IOM:	1 ft 			
Plug ID: Layer: Plug From:		1002639167 2 1			
Plug To: Plug Depth U 	IOM:	7 ft 			
Plug ID: Layer: Plug From:		1002639168 3 7			
Plug To: Plug Depth U 		18 ft 			
Use 	onstruction & Well				
Method Cons	struction Code:	1002639173 9 Driving			
 Pipe Informa 	tion				
Pipe ID: Casing Numl Comment: Alt Name:	ber:	1002639162 0			
Construction	Record - Casing				
Casing ID: Layer:	Million and a l	1002639170 1			
Open Hole of Depth From: Depth To:		PLASTIC 0 8			
Casing Diam Casing Diam Casing Depti	eter UOM:	1.5 inch ft 			
 Construction	Record - Screen				
Screen ID:		1002639171			

Layer:

Map Key Number Record		Elevation (m)	Site	DB
Slot: Screen Top Depth: Screen End Depth: Screen Material: Screen Depth UOM: Screen Diameter UOM: Screen Diameter:	10 8 18 5 ft inch 1.8			
 Hole Diameter				
Hole ID: Diameter: Depth From: Depth To: Hole Depth UOM: Hole Diameter UOM:	 1002639165 3.5 0 18 ft inch			
	<del></del>			
11 1 of 1	ENE/4.6	79.8	ON	BORE
Borehole ID: Use: Drill Method:: Easting:: Location Accuracy:: Elev. Reliability Note:: Total Depth m:: Township:: Lot::	622347 Geotechnical/Geological Inves Power auger 594464	stigation	Type: Status:: UTM Zone:: Northing:: Orig. Ground Elev m:: PEM Ground Elev m:: Primary Name:: Concession:: Municipality:	Borehole 17 4790803 76.7 81
Completion Date:: Primary Water Use::	DEC-1962 Not Used		Static Water Level:: Sec. Water Use::	-999.9
Details Stratum ID: Bottom Depth(m):	218425208 0.9		Top Depth(m): Stratum Desc:	0.0 FILL,SILT,CLAY,SAND.GREEN,MAN- MADE,LOOSE,UNIFORM, AGE POST- GLACIAL.
Stratum ID: Bottom Depth(m):	218425209 3.8		Top Depth(m): Stratum Desc:	0.9 CLAY,SILT,GRAVEL. GREEN,LACUSTRINE,VERY SOFT, UNIFORM,AGE GLACIAL.
Stratum ID: Bottom Depth(m):	218425210 9.1		Top Depth(m): Stratum Desc:	3.8 CLAY(47),SILT(40), GRAVEL. GREEN,LACUSTRINE,STIFF, UNIFORM,AGE GLACIAL.
Stratum ID: Bottom Depth(m):	218425211 11.1		Top Depth(m): Stratum Desc:	9.1 CLAY(47),SILT(47), GRAVEL. GREEN,LACUSTRINE,FIRM,UNIFORM,AGE GLACIAL. 026 019028040
<u>12</u> 1 of 1	WSW/4.7	79.8	ON	BORE
Borehole ID: Use: Drill Method:: Easting:: Location Accuracy::	622443 Geotechnical/Geological Inves Power auger 594094	stigation	Type: Status:: UTM Zone:: Northing:: Orig. Ground Elev m::	Borehole 17 4790643 81

Map Key Number of Direction/ Elevation Site DB
Records Distance (m) (m)

Elev. Reliability Note::DEM Ground Elev m::80.1Total Depth m::6.6Primary Name::

Township:: Concession:: Lot:: Municipality:

Completion Date:: JUN-1967 Static Water Level:: -999.9

Primary Water Use:: Not Used Sec. Water Use::

<u>--Details--</u> **Stratum ID:** 218425610 **Top Depth(m):** 0.0

Bottom Depth(m): 2.0 Stratum Desc: FILL,SAND,GRAVEL, CINDERS. MAN-

MADE,LOOSE,MIXED, AGE POST-GLACIAL.

**Stratum ID:** 218425611 **Top Depth(m):** 2.0

Bottom Depth(m): 6.6 Stratum Desc: TILL,SILT,CLAY.

BROWN,GLACIAL,COMPACT,UNIFORM,AGE GLACIAL. 039 022 0000000700

13 1 of 1 NE/5.3 79.8 ON BORE

Borehole ID: 622345 Type: Borehole

Use: Geotechnical/Geological Investigation Status::

Drill Method:: Power auger UTM Zone:: 17
Easting:: 594374 Northing:: 4790863
Location Accuracy:: 76.9

Location Accuracy::Orig. Ground Elev m::76.9Elev. Reliability Note::DEM Ground Elev m::81.7Total Depth m::11.1Primary Name::

Township:: Concession:: Lot:: Municipality:

Completion Date:: MAR-1963 Static Water Level:: -999.9

Primary Water Use:: Not Used Sec. Water Use::

<u>--Details--</u> **Stratum ID:** 218425200 **Top Depth(m):** 0.0

Bottom Depth(m): 4.5 Stratum Desc: FILL,SAND,CINDERS, ORGANIC. VARI-

COLOURED,MAN-MADE,DENSE, RUBBLY,AGE POST-GLACIAL.

**Stratum ID:** 218425201 **Top Depth(m):** 4.5

Bottom Depth(m): 7.8 Stratum Desc: SILT,CLAY,ORGANIC. VARI-

COLOURED, LACUSTRINE, VERY LOOSE, UNIFORM, AGE GLACIAL.

**Stratum ID:** 218425202 **Top Depth(m):** 7.8

Bottom Depth(m): 9.4 Stratum Desc: CLAY, SILT, ORGANIC.

GREEN,LACUSTRINE,SOFT,UNIFORM,AGE

GLACIAL.

**Stratum ID:** 218425203 **Top Depth(m):** 9.4

Bottom Depth(m): 11.1 Stratum Desc: CLAY(30), SILT(40), SAND(27).

GREEN,LACUSTRINE,VERY SOFT, UNIFORM,AGE GLACIAL. 023

EBR

Order No: 20161213053

14 1 of 11 WNW/8.4 79.8 Hotz Environmental Services Inc.

6 Hillyard Street

Hamilton ON

Company Name:

Year: 2011 Notice Date:

**EBR Registry No.:** 011-3587

Map Key Number of Direction/ Elevation Site DB
Records Distance (m) (m)

Ministry Ref. No.: 1780-8GANJR

Instrument Type: (EPA s. 27) - Approval for a waste disposal site.

Proposal Date: May 20, 2011

**Location:** 6 Hillyard Street Hamilton

Proponent Address: 239 Lottridge Street Hamilton Ontario Canada L8L 6W1

Instrument Proposal

14 2 of 11 WNW/8.4 79.8 Hotz Environmental Services Inc.

6 Hillyard Street Hamilton ON GEN

Order No: 20161213053

PO Box Num: Status:

Notice Type:

 Country:
 Generator #:
 ON2819090

 Approval Yrs::
 2012

 SIC Code:
 562990

SIC Description: All Other Waste Management Services

14 3 of 11 WNW/8.4 79.8 Envirosystems Incorporated 6 Hillyard Street

Hamilton ON L8L 6D4

PO Box Num:

 Status:
 Registered

 Country:
 Canada

 Generator #:
 ON2819090

 Approval Yrs::
 As of Sep 2016

SIC Code: SIC Description:

<u>--Details--</u> **Waste Code:** 145 L

Waste Description: Wastes from the use of pigments, coatings and paints

Waste Code: 145 I

Waste Description: Wastes from the use of pigments, coatings and paints

Waste Code: 148 I

Waste Description: Misc. wastes and inorganic chemicals

Waste Code: 148 C

Waste Description: Misc. wastes and inorganic chemicals

Waste Code: 252 L

Waste Description: Waste crankcase oils and lubricants

Waste Code: 331 l

Waste Description: Waste compressed gases including cylinders

Waste Code: 242 A

Waste Description: Halogenated pesticides and herbicides

Waste Code: 150 L

Waste Description: Inert organic wastes

Waste Code: 263 I

Waste Description: Misc. waste organic chemicals

Number of Direction/ Elevation Site DB Map Key Records Distance (m) (m) WNW/8.4 79.8 Hotz Environmental Services Inc. 14 4 of 11

6 Hillyard Street Hamilton ON

**GEN** 

**GEN** 

Order No: 20161213053

PO Box Num: Status:

Country: ON2819090 Generator #: 2013 Approval Yrs:: SIC Code: 562990

SIC Description: ALL OTHER WASTE MANAGEMENT SERVICES

--Details--

Waste Code: 252

Waste Description: WASTE OILS & LUBRICANTS

Waste Code:

WASTE COMPRESSED GASES Waste Description:

Waste Code:

Waste Description: PAINT/PIGMENT/COATING RESIDUES

Waste Code:

Waste Description: ORGANIC LABORATORY CHEMICALS

Waste Code:

Waste Description: INORGANIC LABORATORY CHEMICALS

Waste Code: 242

HALOGENATED PESTICIDES Waste Description:

5 of 11 WNW/8.4 79.8 Hotz Environmental Services Inc. 14

6 Hillvard Street Hamilton ON

PO Box Num:

Status: Country:

ON2819090 Generator #: Approval Yrs:: As of May 2015

SIC Code: SIC Description:

--Details--

Waste Code: 148

Waste Description: Misc. wastes and inorganic chemicals

Waste Code: 263

Waste Description: Misc. waste organic chemicals

Waste Code: 331

Waste compressed gases including cylinders Waste Description:

Waste Code:

Waste Description: Wastes from the use of pigments, coatings and paints

Waste Code:

Waste Description: Waste crankcase oils and lubricants

Waste Code: 242

Halogenated pesticides and herbicides Waste Description:

Map Key	Number of Records	Direction/ Distance (m)	Elevation (m)	Site	DB
14	6 of 11	WNW/8.4	79.8	HOTZ ENVIRONMENTAL SERVICES INC. 6 HILLYARD STREET HAMILTON ON	REC
Receiver #:: Facility Type Approval Yr	e:	9120-8Q6L9L TRANSFER STN - 2011	PROCESSING		
14	7 of 11	WNW/8.4	79.8	HOTZ ENVIRONMENTAL SERVICES INC. 6 HILLYARD STREET HAMILTON ON	REC
Receiver #:: Facility Type Approval Yr	e:	9120-8Q6L9L TRANSFER STN - 2012	PROCESSING		
Details Waste Code Waste Desc		145 PAINT/PIGMENT/C	COATING RESIDUES		
Waste Code Waste Desc		263 ORGANIC LABORA	ATORY CHEMICALS		
14	8 of 11	WNW/8.4	79.8	HOTZ ENVIRONMENTAL SERVICES INC. 6 HILLYARD STREET HAMILTON ON	REC
Receiver #:: Facility Type Approval Yr	e:	9120-8Q6L9L TRANSFER STN - 2013	PROCESSING		
Details Waste Code Waste Desc		145 PAINT/PIGMENT/C	COATING RESIDUES		
Waste Code Waste Desc		263 ORGANIC LABORA	ATORY CHEMICALS		
14	9 of 11	WNW/8.4	79.8	Hotz Environmental Services Inc. 6 Hillyard St Hamilton ON	SPL
Ref NO:		1786-8WGMAU			
Contaminan		41			
Contaminan Contaminan		SLUDGE (N.O.S.)			
Incident Cau	•	Tank (Above Groun	nd) Leak		
Incident Dt: Incident Rea	nson::	23-JUL-12 Spill			
Incident Sur MOE Report	•	HOTZ Env- latex sl 23-JUL-12	udge to TT and groun	d- Cleaned	
Environmen		Not Anticipated			
Nature of Im Receiving M		Other Impact(s) Sewage - Municipa	I/Private and Commer	rcial	
SAC Action	Class:	Land Spills		<del></del>	
Sector Sour Site Municip	• • • • • • • • • • • • • • • • • • • •	Motor Vehicle Hamilton			

Map Key Number of Direction/ Elevation Site DB Records Distance (m) (m) Hotz Environmental Services Inc. 10 of 11 WNW/8.4 79.8 14 **WDS** 6 Hillyard St Hamilton ON 9120-8Q6L9L Certificate No.: Issue Date: 4/11/2012 Status: Approved **Application Status:** Concession: Lot: Region/County: Hamilton Proponent: Address: City: Facility Type: **District Office:** Municipalities Served: Total Area (ha): Landfill Capacity (m³): Landfill Monitoring: Landfill Control Type: Est. Closure Date: Transfer Area (ha): Transfer Capacity (m3): Transfer Sites Certificate No.: Incinerator Area (ha): Incinerator Capacity (t): Processing Area (m³): Processing Capacity (m³/d): Processing Volume (m³): Processing Feed (m3): Mobile Units: Mobile Description: Mobile Capacity: Mobile Unit Certificate No.: Waste Type: Waste Type Other: Waste Class: Other Approvals/Permits: Approval Description: Waste Description: Site Closing Description: PDF URL: Record Type: Project Type: 14 11 of 11 WNW/8.4 79.8 Hotz Environmental Services Inc. **WDS** 6 Hillyard St Hamilton City ON L8L 4C8

9120-8Q6L9L Certificate No.: Issue Date:

2015-11-10 Approved

Application Status:

Concession: Lot:

Status:

Region/County:

Proponent: Address: City: Facility Type: District Office: Hamilton City

Direction/ Site DB Map Key Number of Elevation Records Distance (m) (m)

Municipalities Served:

Total Area (ha):

Landfill Capacity (m3):

Landfill Monitoring:

Landfill Control Type:

Est. Closure Date:

Transfer Area (ha):

Transfer Capacity (m3):

Transfer Sites Certificate No.:

Incinerator Area (ha):

Incinerator Capacity (t):

Processing Area (m³):

Processing Capacity (m³/d):

Processing Volume (m³):

Processing Feed (m3):

Mobile Units:

Mobile Description:

Mobile Capacity:

Mobile Unit Certificate No.:

Waste Type:

Waste Type Other:

Waste Class:

Other Approvals/Permits:

Approval Description:

Waste Description:

Site Closing Description:

PDF URL: https://www.accessenvironment.ene.gov.on.ca/instruments/2141-9VNTGQ-14.pdf Record Type: **ECA** 

Waste Disposal Sites Project Type:

14.2

NE/11.7 79.8 15 1 of 1 **BORE** ON

622346

Borehole ID: Use:

Geotechnical/Geological Investigation Drill Method:: Power auger 594404

Easting:: Location Accuracy::

Elev. Reliability Note::

Total Depth m::

Township::

Lot::

MAR-1963 Completion Date::

Primary Water Use:: Not Used

--Details--

218425205 Stratum ID:

Bottom Depth(m): 9.1

218425204 Stratum ID: Bottom Depth(m): 6.2

Stratum ID: 218425206

Bottom Depth(m): 12.6

Stratum ID: 218425207

Bottom Depth(m): 14.2

Type: Status::

UTM Zone:: 17

4790853 Northing:: Orig. Ground Elev m:: 76.4

DEM Ground Elev m:: 81.9 Primary Name::

Concession:: Municipality:

Static Water Level:: -999.9

Sec. Water Use::

Top Depth(m): 6.2

Stratum Desc: SILT.CLAY.ORGANIC. VARI-

Borehole

COLOURED, LACUSTRINE, VERY LOOSE, UNIFORM, AGE GLACIAL.

Top Depth(m):

Stratum Desc: FILL, CLAY, SILT, ORGANIC. BLACK, MAN-

MADE, LOOSE, RUBBLY, AGE POST-

Order No: 20161213053

GLACIAL.

Top Depth(m): 9.1

SILT, CLAY, ORGANIC. VARI-Stratum Desc:

COLOURED, LACUSTRINE, LOOSE, UNIFORM, AGE GLACIAL.

Top Depth(m):

Stratum Desc: TILL, CLAY (36), SILT (35), SAND. GREEN, GLACIAL, VERY SOFT, UNIFORM, AGE GLACIAL.

16 1 of 11 W/14.4 79.8 Plaza Integrated Environments Ltd.

3 Hillyard Street Hamilton ON L8L 6A9 **EBR** 

EBR

Order No: 20161213053

Company Name:

2004 Year:

Notice Date:

IA04E1345 EBR Registry No.: Ministry Ref. No.: 3182-64WM4D Notice Type: Instrument Proposal

Approval for discharge into the natural environment other than water (i.e. Air) - EPA s. 9 Instrument Type:

Proposal Date: Location:

3 Hillyard Street Hamilton Ontario L8L 6A9

Proponent Address: 110 Broad Leaf Crescent Ancaster Ontario L9G 3R8

2 of 11 W/14.4 79.8 Plaza Integrated Environmental Ltd 16

3 Hillyard St

City of Hamilton ON L8L 6A9

Company Name:

Year: 1999

Notice Date: EBR Registry No.: IA9E0975

Ministry Ref. No.:

Notice Type: Instrument

Instrument Type: EPA s. 27 - Approval for a waste disposal site.

8/17/99 Proposal Date: Location: City of Hamilton

Plaza Integrated Environmental Ltd.110 Broad Leaf Crescent, Ancaster, Ontario, L9G 3R8 Proponent Address:

3 of 11 W/14.4 79.8 3 Hillyard St 16 **EHS** 

Postal Code:

City: Address2: Address1: Provstate:

Order No.:

20130909021

Fire Insur. Maps and/or Site Plans Addit. Info Ordered::

10-SEP-13 Report Date: Standard Report Report Type:

.25 Search Radius (km):

16 4 of 11 W/14.4 79.8 **BOILER & PUMP MARINA WORKS LTD FSTH** 3 HILLYARD ST

**HAMILTON ON L8L 6A9** 

Hamilton ON L8L6A9

License Issue Date: 2/11/1991 Tank Status: Licensed December 2008 Tank Status As Of: Private Fuel Outlet Operation Type:

Facility Type: Gasoline Station - Self Serve

--Details--

Map Key	Number of Records	Direction/ Distance (m)	Elevation (m)	Site	DB
Status: Year of Insta Corrosion Pr Capacity: Tank Fuel Ty	rotection:	Active 1981 9092 Liquid Fuel Single V	Vall UST - Gasoline		
16	5 of 11	W/14.4	79.8	BOILER & PUMP MARINA WORKS LTD 3 HILLYARD ST HAMILTON ON L8L 6A9	FSTH
License Issu Tank Status: Tank Status Operation Ty Facility Type	As Of: /pe:	2/11/1991 Licensed August 2007 Private Fuel Outlet Gasoline Station - S	Self Serve		
Details Status: Year of Insta Corrosion Pi Capacity: Tank Fuel Ty	rotection:	Active 1981 9092 Liquid Fuel Single V	Vall UST - Gasoline		
<u>16</u>	6 of 11	W/14.4	79.8	Plaza Integrated Environments Ltd. 3 Hillyard Street Hamilton ON L8L 6A9	GEN
PO Box Num Status: Country: Generator #: Approval Yrs SIC Code: SIC Descript	s::	ON9020248 04,05 418110 Recyclable Metal W	/holesaler-Distributors	S	
Details Waste Code: Waste Descr		252 WASTE OILS & LU	BRICANTS		
<u>16</u>	7 of 11	W/14.4	79.8	Plaza Integrated Indusdtries Ltd. 3 Hillyard Street Hamilton ON L8L 6A9	GEN
PO Box Num Status: Country: Generator #: Approval Yrs SIC Code: SIC Descript	s::	ON9020248 06 418110 Recyclable Metal W	/holesaler-Distributore	S	
Details Waste Code: Waste Descr		212 ALIPHATIC SOLVE	ENTS		
Waste Code: Waste Descr		252 WASTE OILS & LU	BRICANTS		

Location ID:   5922   This in the image   5924	Мар Кеу	Number of Records	Direction/ Distance (m)	Elevation (m)	Site	DB
Type:	<u>16</u>	8 of 11	W/14.4	79.8	3 HILLYARD ST	PRT
Capacity (L):	Type:					
Established: 1998 Plant Size (ft'): Employment: 10  -Detailis:- Description: Steel Foundries 331110  Description: Steel Foundries 331514  16 10 of 11 W/14.4 79.8 3 Hillyard Street Hamilton ON L8L 6A9  Certificate No.: A650225 927/2001 Status: Approved Application Status: Approved Application Status: Approved Concession: Lot: Region/County: Proponent: Plaza Integrated Environments Ltd. 110 Broad Leaf Crescent, Ancaster Hamilton District Office: Hamilton On Listrict Office: Hamilton City: Processing Hamilton District Office: Hamilton City: Processing Hamilton District Office: Hamilton City: Processing Hamilton City: Processing Hamilton District Office: Hamilton District Office: Hamilton City: Processing Hamilton District Office: Hamilton District Office: Hamilton District Office: Hamilton City: Processing Hamilton District Office: Hamilton District District District District District District District District Distri	Capacity (L)					
Plant Size (ft*):	<u>16</u>	9 of 11	W/14.4	79.8	3 Hillyard St	SCT
### Details:- Description:   Iron and Steel Mills and Ferro-Alloy Manufacturing			1998			
Iron and Steel Mills and Ferro-Alloy Manufacturing   SIC/NAICS Code:   331110			10			
16	Description:			and Ferro-Alloy M	anufacturing	
Certificate No.: A650225 Issue Date: 9/27/2001 Status: Approved Application Status: Revocation Concession: Lot: Region/County: Proponent: Plaza Integrated Environments Ltd. Address: 110 Broad Leaf Crescent, Ancaster Hamilton Protessing District Office: Hamilton Protal Area (ha): 0.2 Landfill Capacity (m³): Jandfill Monitoring: Landfill Monitoring: Landfill Monitor Type: Est. Closure Date: Transfer Area (ha): 12 Transfer Sites Certificate No.: Incinerator Area (ha): 12 Incinerator Area (ha): 12 Incinerator Capacity (m³): 13 Processing Volume (m³): 13 Processing Volume (m³): 14 Processing Feed (m³): 15 Mobile Units: 15 Mobile Description: 16 Mobile Capacity: 16 Mobile Capacity: 17  Mobile Capacity: 1						
Size Date:   9/27/2001   Approved   Approved   Approved   Application Status:   Revocation	16	10 of 11	W/14.4	79.8		WDS
Status: Approved Revocation  Concession: Lot: Region/County: Plaza Integrated Environments Ltd.  Address: Plaza Integrated Environments Ltd.  Address: 110 Broad Leaf Crescent, Ancaster Hamilton Processing  District Office: Hamilton - District  Municipalities Served: Total Area (ha): Landfill Capacity (m³): Landfill Monitoring: Landfill Monitoring: Landfill Monitoring: Landfill Control Type: Est. Closure Date: Transfer Area (ha): Transfer Area (ha): Incinerator Area (ha): Incinerator Area (ha): Incinerator Area (ha): Processing Capacity (m³/d): Processing Capacity (m³/d): Processing Capacity (m³/d): Processing Feed (m³): Mobile Units: Mobile Description: Mobile Capacity:		o.:				
Application Status: Concession: Lot: Region/County: Proponent: Address: City: Facility Type: District Office: Municipalities Served: Total Area (ha): Landfill Capacity (m³): Transfer Area (ha): Transfer Area (ha): Incinerator Area (ha): Incinerator Area (ha): Incinerator Area (m³): Processing Feed (m³): Mobile Units: Mobile Capacity:  Mobile Capacity:  Revocation  Pevocation  Pevocation  Plaza Integrated Environments Ltd. Address:  110 Broad Leaf Crescent, Ancaster  Hamilton Processing Hamilton - District  Hamilton Processing Hamilton - District  Hamilton Processing  Academic Mamilton Processing  Academic Memilton  Incinerator Capacity (t): Processing Area (m³): Processing Area (m³): Processing Feed (m³): Mobile Capacity:						
Region/County: Proponent: Address: City: Hamilton Processing District Office: Municipalities Served: Total Area (ha): Landfill Capacity (m³): Landfill Control Type: Est. Closure Date: Transfer Area (ha): Transfer Sites Certificate No.: Incinerator Area (ha): Incinerator Area (ma): Incinerator Capacity (t): Processing Area (m³): Processing Area (m³): Processing Area (m³): Processing Area (m³): Processing Feed (m³): Mobile Description: Mobile Capacity:  Mobile Capacity:  Plaza Integrated Environments Ltd. Ancaster Hamilton Hamilton Ancaster Hamilton Hamilton Ancaster Hamilton Hamilton Ancaster Hamilton Hamilto	Concession:					
Address: 110 Broad Leaf Crescent, Ancaster City: Hamilton Processing District Office: Hamilton - District  Municipalities Served: Total Area (ha): 0.2  Landfill Capacity (m³): Landfill Control Type: Est. Closure Date: Transfer Area (ha): Transfer Capacity (m³): 320  Transfer Sites Certificate No.: Incinerator Area (ha): Incinerator Capacity (t): Processing Area (m³): Processing Gapacity (m³/d): Processing Feed (m³): Mobile Units: Mobile Description: Mobile Capacity:	Region/Cour	nty:	5			
City:     Hamilton       Facility Type:     Processing       District Office:     Hamilton - District       Municipalities Served:     Total Area (ha):     0.2       Landfill Capacity (m³):     Landfill Monitoring:       Landfill Monitorior Type:     Est. Closure Date:       Transfer Area (ha):     320       Transfer Sites Certificate No.:     n/a       Incinerator Area (ha):     n/a       Incinerator Capacity (t):     Processing Area (m³):       Processing Capacity (m³/d):     Processing Capacity (m³/d):       Processing Feed (m³):     Mobile Units:       Mobile Description:     Mobile Capacity:	•					
District Office: Hamilton - District  Municipalities Served: Total Area (ha): 0.2  Landfill Capacity (m³): Landfill Monitoring: Landfill Control Type: Est. Closure Date: Transfer Area (ha): 320  Transfer Capacity (m³): 320  Transfer Sites Certificate No.: n/a  Incinerator Area (ha): Incinerator Capacity (t): Processing Area (m³): Processing Volume (m³): Processing Feed (m³): Mobile Units: Mobile Description: Mobile Capacity:	City:		Hamilton			
Total Årea (ha):  Landfill Capacity (m³):  Landfill Monitoring:  Landfill Control Type:  Est. Closure Date:  Transfer Area (ha):  Transfer Capacity (m³):  320  Transfer Sites Certificate No.:  Incinerator Area (ha):  Incinerator Capacity (t):  Processing Area (m³):  Processing Volume (m³):  Processing Feed (m³):  Mobile Units:  Mobile Description:  Mobile Capacity:						
Landfill Capacity (m³): Landfill Monitoring: Landfill Control Type: Est. Closure Date: Transfer Area (ha): Transfer Capacity (m³):  Incinerator Area (ha): Incinerator Area (ha): Incinerator Capacity (t): Processing Area (m³): Processing Capacity (m³): Processing Feed (m³): Processing Feed (m³): Mobile Units: Mobile Capacity:	Municipalitie	es Served:	0.0			
Landfill Monitoring: Landfill Control Type: Est. Closure Date: Transfer Area (ha): Transfer Capacity (m³): Transfer Sites Certificate No.: Incinerator Area (ha): Incinerator Capacity (t): Processing Area (m³): Processing Capacity (m³/d): Processing Volume (m³): Processing Feed (m³): Mobile Units: Mobile Description: Mobile Capacity:			0.2			
Est. Closure Date: Transfer Area (ha): Transfer Capacity (m³): Transfer Sites Certificate No.: Incinerator Area (ha): Incinerator Capacity (t): Processing Area (m³): Processing Capacity (m³/d): Processing Volume (m³): Processing Feed (m³): Mobile Units: Mobile Capacity:	Landfill Mon	itoring:				
Transfer Capacity (m³): 320  Transfer Sites Certificate No.: n/a  Incinerator Area (ha): Incinerator Capacity (t): Processing Area (m³): Processing Volume (m³): Processing Feed (m³): Mobile Units: Mobile Description: Mobile Capacity:						
Transfer Sites Certificate No.: n/a Incinerator Area (ha): Incinerator Capacity (t): Processing Area (m³): Processing Volume (m³): Processing Feed (m³): Mobile Units: Mobile Capacity:			320			
Incinerator Capacity (t): Processing Area (m³): Processing Capacity (m³/d): Processing Volume (m³): Processing Feed (m³): Mobile Units: Mobile Description: Mobile Capacity:	Transfer Site	es Certificate No.:				
Processing Capacity (m³/d): Processing Volume (m³): Processing Feed (m³): Mobile Units: Mobile Description: Mobile Capacity:	Incinerator C	Capacity (t):				
Processing Feed (m³): Mobile Units: Mobile Description: Mobile Capacity:	Processing (	Capacity (m³/d):				
Mobile Description: Mobile Capacity:	Processing I	Feed (m³):				
	Mobile Desc	ription:				
Woolle Unit Certificate No.:		city: Certificate No.:				
Waste Type:						

DB Number of Direction/ Elevation Site Map Key Records Distance (m) (m)

Waste Type Other: Waste Class:

Other Approvals/Permits: Approval Description: Waste Description: Site Closing Description:

PDF URL: Record Type: Project Type:

> W/14.4 79.8 3 HILLYARD ST., HAMILTON 11 of 11 16 **BARTON ON**

**WDS** 

**WWIS** 

A650225 Certificate No.: Issue Date: 12/31/1999

Status: Application In Progress

Application Status:

Concession: Lot: 10

HAMILTON-WENTWORTH, REG. MUN Region/County: Proponent: PLAZA INTEGRATED ENVIRONMENTS

0

No

Hamilton

Address: 110 BROAD LEAF CRESCENT City: ANCASTER, ONTARIO

Facility Type: Processing

District Office: Municipalities Served:

Total Area (ha): 0 0

Landfill Capacity (m3): Landfill Monitoring: Landfill Control Type: Est. Closure Date: Transfer Area (ha):

0 Transfer Capacity (m³): Transfer Sites Certificate No.: Incinerator Area (ha): 0 Incinerator Capacity (t): 0 0 Processing Area (m³): Processing Capacity (m³/d): 0 Processing Volume (m³): 0 Processing Feed (m³): 0

Mobile Units: Mobile Description: 0 Mobile Capacity:

Mobile Unit Certificate No.:

Waste Type: Waste Type Other: Waste Class:

Other Approvals/Permits: Approval Description: Waste Description: Site Closing Description:

PDF URL: Record Type: Project Type:

Well ID:

89

1 of 1 W/15.2 79.8 17

7102261

HAMILTON ON

Construction Date:: Primary Water Use:: Monitoring

Sec. Water Use::

Concession: Concession Name: Easting NAD83::

Order No: 20161213053 erisinfo.com | Environmental Risk Information Services

Lot:

DB Number of Direction/ Elevation Site Map Key Records Distance (m) (m)

Final Well Status::

**Observation Wells** 

Northing NAD83::

Zone::

Specific Capacity::

HAMILTON CITY Municipality: WENTWORTH County:

UTM Reliability::

**Bore Hole Information** 

Bore Hole ID: 1001522023

DP2BR: Code OB:

Code OB Description:

Open Hole:

19-DEC-07 Date Completed:

Remarks:

Zone: 594079 East 83: North 83: 4790672

UTMRC:

**UTMRC** Description: margin of error: 10 - 30 m

Location Method: gis ÚTM83 Org CS: Elevation: 80.07

Elevrc:

Elevrc Description: Location Source Date: Source Revision Comment: Improvement Location Source: Improvement Location Method:

Supplier Comment: Spatial Status:

Overburden and Bedrock Materials Interval

Formation ID: 1001548475

Layer:

General Color: **BROWN** Most Common Material: **FILL** 

Other Materials:

Other Materials: LOOSE Formation Top Depth: 0 Formation End Depth: .61 Formation End Depth UOM: m

Formation ID:

Layer: **BROWN** General Color: Most Common Material: CLAY

Other Materials:

Other Materials: **DENSE** Formation Top Depth: .61 2.13 Formation End Depth: Formation End Depth UOM: m

1001548477 Formation ID: Layer: 3

General Color: **GREY** Most Common Material: CLAY

Other Materials: Other Materials:

2.13 Formation Top Depth: 3.96 Formation End Depth: Formation End Depth UOM: m

Formation ID: 1001548478

Layer:

1001548476

Map Key Number of Records	Direction/ Distance (m)	Elevation (m)	Site	DB
General Color: Most Common Material: Other Materials: Other Materials: Formation Top Depth: Formation End Depth UOM:	BLUE CLAY 3.96 7.62 m			
 Annular Space/Abandonment Sealing Record	-			
 Plug ID: Layer: Plug From: Plug To: Plug Depth UOM:	 1001548480 1 0 3.96 m			
 Method of Construction & Well Use				
Method Construction ID: Method Construction Code: Method Construction: Other Method Construction:	 1001548485 6 Boring			
 Pipe Information				
Pipe ID: Casing Number: Comment: Alt Name:	1001548473 0			
Construction Record - Casing				
Casing ID: Layer:	1001548482			
Open Hole or Material: Depth From: Depth To:	PLASTIC			
Casing Diameter: Casing Diameter UOM: Casing Depth UOM:	5.04 cm m			
Construction Record - Screen				
Screen ID: Layer: Slot: Screen Top Depth: Screen End Depth:	1001548483			
Screen Material: Screen Depth UOM: Screen Diameter UOM: Screen Diameter:	5			
 Well Yield Testing				
Pump Test ID: Pump Set At: Static Level: Final Level After Pumping: Recommended Pump Depth: Pumping Rate: Flowing Rate: Recommended Pump Rate:	 1001548474			

Map Key	Number of Records	Direction/ Distance (m)	Elevation (m)	Site	DB
Water State A Pumping Tes Pumping Du Pumping Du	After Test Code: After Test: st Method: ration HR:	m LPM 0			
Flowing:		N 			
Hole Diamete	er				
Hole ID: Diameter: Depth From:		1001548479 15			
Depth To: Hole Depth U Hole Diamete		7.62 m cm 			
18	1 of 1	WNW/16.5	79.8	T M Steel Fabrication & Installations Inc. 3 1/2 Hillyard St Hamilton ON L8L 6A9	CA
Certificate #: Application \( \) Issue Date: Approval Typ Status: Application \( \) Client Name: Client Addre. Client City:: Client Postal Project Desc Contaminant Emission Co	Year:  Type: :: ss:: Code:: cription::	9418-88XJAV 2011 10/14/2011 Air Approved			
<u>19</u>	1 of 1	NE/17.9	79.3	PHILIP ENTERPRISES INC. 77 & 171 BRANT ST., YARD II HAMILTON CITY ON	CA
Certificate #: Application Y Issue Date: Approval Typ Status: Application T Client Name: Client Addre. Client City::	Year: pe: Type: ::	4-0065-94- 94 8/16/1994 Industrial wastewate Cancelled	r		
Client City:: Client Postal Project Desc Contaminant Emission Co	ription:: ts::	INDOOR OPER. AN	D S-WATER MAI	NAGEMENT PLAN	
20	1 of 1	WSW/19.8	79.8	1 Hillyard Street Hamilton ON L8L 6A9	EHS
Postal Code: City:	;				

Map Key Number of Direction/ Elevation Site DB Records Distance (m) (m)

Address2: Address1: Provstate:

*Order No.:* 20050524022

Addit. Info Ordered:: Fire Insur. Maps and/or Site Plans

**Report Date:** 6/2/2005

Report Type:

Search Radius (km): 0.25

21 1 of 11 SE/22.4 79.8 GSW HEATING PRODUCTS CO., A DIVISION OF

281 BIRCH AVENUE

**GEN** 

**GEN** 

Order No: 20161213053

HAMILTON ON

PO Box Num: Status:

 Country:

 Generator #:
 ON0084502

 Approval Yrs::
 98,99,00,01

 SIC Code:
 3029

SIC Description: OTHER FAB. STRUCTURES

--Details--

Waste Code: 132

Waste Description: NEUTRALIZED WASTES - OTHER METALS

Waste Code: 145

Waste Description: PAINT/PIGMENT/COATING RESIDUES

Waste Code: 213

Waste Description: PETROLEUM DISTILLATES

Waste Code: 252

Waste Description: WASTE OILS & LUBRICANTS

21 2 of 11 SE/22.4 79.8 GSW HEATING PRODUCTS CO. 17-094

DIVISION OF GSW INC. 281 BIRCH AVENUE

HAMILTON ON L8L 7X6

PO Box Num:

Status: Country:

 Generator #:
 ON0084502

 Approval Yrs::
 94,95,96

 SIC Code:
 3029

SIC Description: OTHER FAB. STRUCTURE

--Details--

Waste Code: 132

Waste Description: NEUTRALIZED WASTES - OTHER METALS

Waste Code: 145

Waste Description: PAINT/PIGMENT/COATING RESIDUES

Waste Code: 213

Waste Description: PETROLEUM DISTILLATES

Waste Code: 252

Waste Description: WASTE OILS & LUBRICANTS

Number of Direction/ Elevation Site DB Map Key Records Distance (m) (m) 3 of 11 79.8 GSW BUILDING PRODUCTS CO. 21 SE/22.4 **GEN DIVISION OF GSW INC. 281 BIRCH AVENUE** 

PO Box Num: Status: Country:

ON0084502 Generator #: 86,87,88 Approval Yrs:: SIC Code: 3029

SIC Description: OTHER FAB. STRUCTURES

--Details--

Waste Code: 132

Waste Description: **NEUTRALIZED WASTES - OTHER METALS** 

Waste Code:

PAINT/PIGMENT/COATING RESIDUES Waste Description:

Waste Code: 213

PETROLEUM DISTILLATES Waste Description:

SE/22.4 GSW HEATING PRODUCTS CO. 21 4 of 11 79.8

281 BIRCH AVENUE

GEN

**GEN** 

Order No: 20161213053

**HAMILTON ON L8L 7X6** 

**HAMILTON ON L8L 7X6** 

PO Box Num: Status: Country:

ON0084502 Generator #: 92,93,97 Approval Yrs:: SIC Code: 3029

SIC Description: OTHER FAB. STRUCTURE

--Details--

Waste Code: 132

**NEUTRALIZED WASTES - OTHER METALS** Waste Description:

Waste Code:

Waste Description: PAINT/PIGMENT/COATING RESIDUES

Waste Code:

PETROLEUM DISTILLATES Waste Description:

Waste Code:

WASTE OILS & LUBRICANTS Waste Description:

SE/22.4 79.8 GSW HEATING PRODUCTS CO. 21 5 of 11

**DIVISION OF GSW INC. 281 BIRCH AVENUE** 

**HAMILTON ON L8L 7X6** 

PO Box Num: Status:

Country:

Generator #: ON0084502 Approval Yrs:: 89,90 SIC Code: 3029

OTHER FAB. STRUCTURE SIC Description:

--Details--

Number of Direction/ Elevation Site DB Map Key Records Distance (m) (m) 132 Waste Code: Waste Description: **NEUTRALIZED WASTES - OTHER METALS** Waste Code: Waste Description: PAINT/PIGMENT/COATING RESIDUES Waste Code: PETROLEUM DISTILLATES Waste Description: Waste Code: 252 WASTE OILS & LUBRICANTS Waste Description: 6 of 11 SE/22.4 79.8 **GSW HEATING PRODUCTS DIVISION** 21 **NPCB** PO BOX 526 STN. B 281 BIRCH AVE. **HAMILTON ON L8L 7X6** Company Code: O0589 Industry: OTHER Site Status: INSPECTED SITES (NON FEDERAL) Transaction Date: 7/10/1993 Inspection Date: 8/9/1989 --Details--Label: OR48448 Serial No.: 3146 PCB Type/Code: ASKAREL/PYRANOL Location: Item/State: CAPACITOR/FULL No. of Items: 12 Manufacturer: Status: **IN-USE** 54 L Contents: 21 7 of 11 SE/22.4 79.8 **GSW HEATING PRODUCTS DIVISION NPCB** 281 BIRCH AVE. P. O. BOX 526 STN. B Hamilton ON O0589 Company Code: Industry: Other Site Status: In- Use Transaction Date: 8/9/1989 Inspection Date: 8/9/1989 --Details--Label: Serial No.: PCB Type/Code: Askarel/Pyranol **ENCLOSED IN STEEL CABINET** Location: Item/State: No. of Items: Manufacturer: In-Use Status: Contents: 21 8 of 11 SE/22.4 79.8 **GSW HEATING PRODUCTS DIVISION NPCB** P.O. BOX 526 STN. B; 281 BIRCH AVE. P.O. BOX

526 STATION B; 281 BIRCH AVE.

**HAMILTON ON L8L 7X6** 

Мар Кеу	Number of Records	Direction/ Distance (m)	Elevation (m)	Site	DB		
Company Co Industry: Site Status:	ode:	O0589 Other					
Transaction Inspection D		10/7/1993 8/9/1989					
Details Label: Serial No.: PCB Type/Co Location: Item/State: No. of Items:		Pyranol					
Manufacture Status: Contents:		In-Use 54.00 L					
<u>21</u>	9 of 11	SE/22.4	79.8	GSW HEATING PRODUCTS DIVISION 281 BIRCH AVE.; BOX 526, STN. B HAMILTON ON L8L 7X6	NPCB		
Company Co Industry: Site Status: Transaction Inspection D	Date:	O0589 Other 9/20/1990 8/9/1989					
21	10 of 11	SE/22.4	79.8	GSW INC GSW HEATING PRODS CO. 281 BIRCH AVE HAMILTON ON L8L 7X6	SCT		
Established: Plant Size (ft Employment	t²):	1950 115000 170					
Details Description: SIC/NAICS C		HEATING EQUIPM 3433	ENT, EXCEPT EL	ECTRIC & WARM AIR FURNACES			
Description: SIC/NAICS C		SHEET METAL WO 3444	DRK				
21	11 of 11	SE/22.4	79.8	GSW HEATING PRODUCTS COMPANY 281 BIRCH AVENUE HAMILTON PLANT 281 BIRCH AVENUE HAMILTON CITY ON	SPL		
Ref NO: Contaminant Contaminant Incident Cau Incident Dt: Incident Rea Incident Sun MOE Reporte Environment	t Name: t Quantity: use:: uson:: uson:: umary:: ed Dt: tal Impact::	148315  OTHER CONTAINE 10/23/1997  VANDALISM GSW INC.: 17 45-6 10/23/1997  NOT ANTICIPATED	SALLON DRUMS	OF HYDRAILIC OIL SPILLED TO ASPHALT. FD.			
Nature of Impact:: Receiving Medium::		LAND					

Map Key Number of Direction/ Elevation Site DB
Records Distance (m) (m)

SAC Action Class: Sector Source Type:

Site Municipality: 16101

22 1 of 1 SW/25.3 79.8 ON BORE

Borehole ID:622444Type:BoreholeUse:Geotechnical/Geological InvestigationStatus::

Drill Method:: Power auger UTM Zone:: 17
Easting:: 594164 Northing:: 4790583
Location Accuracy:: 0rig. Ground Elev m:: 80.7

Location Accuracy::

Corig. Ground Elev m:: 80.7

Elev. Reliability Note::

Total Depth m:: 9.1

Primary Name::

Township:: Concession::

Lot::Municipality:Completion Date::JUN-1967Static Water Level::-999.9

Primary Water Use:: Not Used Sec. Water Use::

<u>--Details--</u> **Stratum ID:** 218425612 **Top Depth(m):** 0.0

Bottom Depth(m): 1.2 Stratum Desc: FILL,GRAVEL,SAND, CINDERS. MAN-

MADE,LOOSE,MIXED, AGE POST-GLACIAL.

 Stratum ID:
 218425613
 Top Depth(m):
 1.2

Bottom Depth(m): 5.2 Stratum Desc: TILL,SILT,CLAY.

GLACIAL, COMPACT, UNIFORM, AGE

GLACIAL.

**Stratum ID:** 218425614 **Top Depth(m):** 5.2

Bottom Depth(m): 8.7 Stratum Desc: SILT,CLAY,GRAVEL. LOOSE,UNIFORM,AGE

GLACIAL.

**Stratum ID:** 218425615 **Top Depth(m):** 8.7

Bottom Depth(m): 9.0 Stratum Desc: TILL,SILT,CLAY. GLACIAL,VERY

DENSE.UNIFORM. AGE GLACIAL.

**Stratum ID:** 218425616 **Top Depth(m):** 9.0

Bottom Depth(m): 9.1 Stratum Desc: BEDROCK, SHALE. VERY

DENSE,WEATHERED, AGE

UNDIFFERENTIATED. 021 036

Order No: 20161213053

010

23 1 of 5 N/25.6 79.8 GEORGE F. PETTINOS (CANADA) LTD.
70 BRANT STREET
HAMILTON ON L8L 4C8

PO Box Num: Status: Country:

Generator #: ON1898100

**Approval Yrs::** 94,95,96,97,98,99,00,01

**SIC Code:** 3599

SIC Description: OTHER NON-METAL PROD

--Details--

Waste Code: 241

Waste Description: HALOGENATED SOLVENTS

Мар Кеу	Number of Records	Direction/ Distance (m)	Elevation (m)	Site	DB
23	2 of 5	N/25.6	79.8	PECAL (AN AFFILIATE OF U.S. SI 70 BRANT ST HAMILTON ON L8L 4C8	SCT
Established	:	1939			
Plant Size (f		0			
Employmen	t:	35			
Details Description: SIC/NAICS (		All Other Miscellane 325999	eous Chemical Proc	luct Manufacturing	
Description: SIC/NAICS (		All Other Non-Meta 327990	llic Mineral Product	Manufacturing	
23	3 of 5	N/25.6	79.8	BEI/PECAL 70 Brant St Hamilton ON L8L 4C8	SCT
Established	:	1939			
Plant Size (f		0			
Employmen	t:	35			
Details					
Description: SIC/NAICS (		All Other Miscellane 325999	eous Chemical Prod	luct Manufacturing	
23	4 of 5	N/25.6	79.8	GEORGE F. PETTINOS CANADA LTD 70 BRANT ST HAMILTON ON L8L 4C8	SCT
Established		1939			
Plant Size (f		0			
Employmen		35			
Details Description: SIC/NAICS (		CHEMICALS AND 2899	CHEMICAL PREPA	RATIONS, NOT ELSEWHERE CLASSIFIED	
Description: SIC/NAICS (		MINERALS AND E	ARTHS, GROUND	OR OTHERWISE TREATED	
23	5 of 5	N/25.6	79.8	BEI Pecal - An Affiliate of U.S. Silica Company 70 Brant St Hamilton ON L8L 4C8	SCT
Established	:	1939			
Plant Size (f	t²):				
Employmen	t:	35			
Details					
Description:		Sand and Gravel M	ining and Quarrying	I	
SIC/NAICS (	code:	212323			

Number of Direction/ Elevation Site DB Map Key Records Distance (m) (m) NNE/27.1 79.8 24 1 of 1 **BORE** ON Borehole ID: 622344 Type: Borehole Use: Geotechnical/Geological Investigation Status:: Drill Method:: Power auger UTM Zone:: 17 594314 Northing:: 4790883 Easting:: Location Accuracy:: Orig. Ground Elev m:: 79.1 Elev. Reliability Note:: DEM Ground Elev m:: 81 Total Depth m:: 12.6 Primary Name:: Township:: Concession:: Municipality: Lot:: Completion Date:: DEC-1962 Static Water Level:: -999.9 Sec. Water Use:: Primary Water Use:: Not Used --Details--Stratum ID: 218425196 Top Depth(m): FILL, SILT, CLAY, ORGANIC. BROWN, MAN-Bottom Depth(m): 4.1 Stratum Desc: MADE, LOOSE, RUBBLY, AGE POST-GLACIAL. Stratum ID: 218425197 Top Depth(m): 4.1 Bottom Depth(m): Stratum Desc: CLAY(52), SILT(37), SAND(11). GREEN, LACUSTRINE, HARD, UNIFORM, AGE GLACIAL. Stratum ID: 218425198 Top Depth(m): Stratum Desc: Bottom Depth(m): CLAY(51), SILT(40), SAND(9). 9.2 GREEN, LACUSTRINE, VERY SOFT, UNIFORM, AGE GLACIAL. 218425199 Stratum ID: Top Depth(m): Bottom Depth(m): 12.6 Stratum Desc: CLAY(30), SILT(40), SAND(25). GREEN, LACUSTRINE, STIFF, UNIFORM, AGE GLACIAL. 018 02102

79.8 25 1 of 1 SSE/29.4 **WWIS** ON

Lot:

Zone::

Concession:

Concession Name:

Easting NAD83:: Northing NAD83::

UTM Reliability::

Order No: 20161213053

Well ID: 7188797

Construction Date:: Primary Water Use:: Sec. Water Use:: Final Well Status:: Specific Capacity::

HAMILTON CITY (BARTON) Municipality: County: WENTWORTH

Bore Hole Information

Bore Hole ID:

1004197743 DP2BR:

Code OB:

Code OB Description:

Open Hole: Date Completed:

28-MAY-12

Remarks: 17 Zone: East 83: 594349 North 83: 4790565 **UTMRC:** 

**UTMRC** Description: margin of error: 30 m - 100 m

Location Method: wwr Org CS: UTM83

DB Map Key Number of Direction/ Elevation Site Records Distance (m) (m)

Elevation: Elevrc:

Elevrc Description: Location Source Date: Source Revision Comment: Improvement Location Source: Improvement Location Method:

Supplier Comment: Spatial Status:

1 of 1 WNW/31.2 79.8 5 Hillyard Street, Hamilton 26 INC ON

Incident ID:

Incident Number: 432622

Attribute Category: FS-Perform L1 Incident Insp Status Code:

Incident Location:

5 Hillyard Street, Hamilton - 1 1/4" Pipeline Hit

Drainage System: Sub Surface Contam.: Aff. Prop. Use Water: Contam. Migrated: Contact Natural Env.: Near Body of Water: Approx. Quant. Rel.: **Equipment Model:** Serial No:

Residential App. Type: Commercial App. Type: Industrial App. Type: Institutional App. Type: Venting Type:

Vent Connector Mater.: Vent Chimney Mater.:

Notes:

Pipeline Type: Pipeline Involved: Pipe Material: Depth Ground Cover: Regulator Location:

Regulator Type: Operation Pressure: Occurence Narrative:

Liquid Prop Make: Liquid Prop Model:

Liquid Prop Serial No: **Equipment Type:** 

Cylinder Capacity: Cylinder Capac. Units: Cylinder Material Type:

Tank Capacity: Tank Material Type: Tank Storage Type: Tank Location Type:

Pump Flow Rate Capac .: **Liquid Prop Notes:** 

NULL

27 1 of 1 ENE/34.7 79.8 PSC Industrial Services Canada Inc. **CORNER OF BIRCH STREET AND BRANT** STREET, HAMILTON<UNOFFICIAL> Hamilton ON

SPL

Map Key Number of Direction/ Elevation Site DB Records Distance (m) (m)

**Ref NO:** 6284-67WQC6

Contaminant Code: 51

Contaminant Name: BARIUM 1.0
Contaminant Quantity: other - see incident description

Incident Cause:: Unknown Incident Dt: 12/22/2004

Incident Reason::

Incident Summary:: Hamilton: water/ice in contact with haz. waste

MOE Reported Dt: 12/22/2004
Environmental Impact:: Not Anticipated

Nature of Impact::

Receiving Medium::LandSAC Action Class:Spill to LandSector Source Type:Other Motor Vehicle

Site Municipality: Hamilton

28 1 of 4 WNW/37.6 79.8 886482 ONTARIO INC. 5 HILLYARD ST HAMILTON

ON L8L 6A9

**EASR** 

SCT

Order No: 20161213053

ON L8L (

Longitude: Latitude: Record Type: Pdf URL: CofA Number:

 CofA Number:
 R-001-1000000346

 Date:
 1/14/2012

 Status:
 Registered

Project Type: Automotive Refinishing

28 2 of 4 WNW/37.6 79.8 5 Hillyard Street Hamilton ON L8L 6A9

Postal Code: City: Address2: Address1: Provstate:

*Order No.:* 20040423008

Addit. Info Ordered::

Report Date: 5/3/04

Report Type: Complete Report

Search Radius (km): 0.25

28 3 of 4 WNW/37.6 79.8 T M Steel Fabrication 3-5 Hillyard St

Hamilton ON L8L 6A9

Established: 01-AUG-98

Plant Size (ft²): Employment:

--Details--

Description: Iron and Steel Mills and Ferro-Alloy Manufacturing

SIC/NAICS Code: 331110

**Description:** Steel Foundries

SIC/NAICS Code: 331514

Map Key	Number of Records	Direction/ Distance (m)	Elevation (m)	Site	DB
28	4 of 4	WNW/37.6	79.8	T M Steel Fabrication 3.5 Hillyard St Hamilton ON L8L 6A9	SCT
Established: Plant Size (fi Employment	t²):	9/1/1998			
Details Description: SIC/NAICS C		Steel Foundries 331514			
Description: SIC/NAICS C		Iron and Steel Mills 331110	and Ferro-Alloy M	anufacturing	
<u>29</u>	1 of 4	NE/41.8	79.3	GSW HEATING PRODUCTS COMPANY 281 BIRCH AVE. HAMILTON ON L8L 7X6	NPRI
Longitude: NPRI #: Year: Latitude:		-79.8359 0000002666 1996 43.2645			
Details Units: Air: Water:		tonnes 4.51			
Substances Land:	Released:	Xylene (mixed isom	ners)		
<u>29</u>	2 of 4	NE/41.8	79.3	GSW HEATING PRODUCTS COMPANY 281 BIRCH AVE. HAMILTON ON L8L 7X6	NPRI
Longitude: NPRI #: Year: Latitude:		-79.8359 0000002666 1994 43.2645			
Details Units: Air:		tonnes 10.426			
Water: Substances Land:	Released:	Xylene (mixed isom	ners)		
29	3 of 4	NE/41.8	79.3	GSW HEATING PRODUCTS COMPANY	NPRI
Longitude: NPRI #: Year: Latitude:		-79.8359 0000002666 1993 43.2645		Hamilton ON	

Мар Кеу	Number of Records	Direction/ Distance (m)	Elevation (m)	Site	DB
Details Units: Air: Water: Substances Land:	Released:	tonnes 9.45 0			
<u>29</u>	4 of 4	NE/41.8	79.3	GSW HEATING PRODUCTS COMPANY 281 BIRCH AVE. HAMILTON ON L8L 7X6	NPRI
Longitude: NPRI #: Year: Latitude:		-79.8359 0000002666 1995 43.2645			
Details Units: Air: Water: Substances Land:	Released:	tonnes 4.105 Xylene (mixed isom	ers)		
30	1 of 4	W/42.0	79.8	Niagara Paint 2 Hillyard St. Box 402, L.C.D. #1 Hamilton ON L8L 7W4	NPRI
Longitude: NPRI #: Year: Latitude:		-79.8412 0000000750 1995 43.2632			
Details Units: Air: Water: Substances Land:	Released:	tonnes 17 Toluene			
Units: Air: Water: Substances Land:	Released:	tonnes 2.75 Xylene (mixed isom	ers)		
Units: Air: Water: Substances Land:	Released:	tonnes 1.3 Isopropyl alcohol			
Units: Air: Water: Substances Land:	Released:	tonnes n-Butyl alcohol			
Units: Air: Water: Substances	Released:	tonnes Chromium (and its	compounds)		

Map Key	Number of Records	Direction/ Distance (m)	Elevation (m)	Site	DB
Land:					
Units: Air: Water:		tonnes			
Substances Land:	Released:	Lead (and its comp	ounds)		
<u>30</u>	2 of 4	W/42.0	79.8	Niagara Paint	NPRI
				Hamilton ON	
Longitude: NPRI #: Year: Latitude:		-79.8412 0000000750 1993 43.2632			
Details Units:		tonnes			
Air: Water:		0 0			
Substances Land:	Released:	0			
Units:		tonnes			
Air: Water:		0 0			
Substances Land:	Released:	0			
Units: Air:		tonnes 0			
Water:		0			
Substances Land:	Released:	0			
Units: Air:		tonnes 14.565			
Water:		0			
Substances Land:	Released:	0			
Units:		tonnes 2.122			
Air: Water:		0			
Substances Land:	Released:	0			
30	3 of 4	W/42.0	79.8	Niagara Paint INC. 2 Hillyard St. Box 402, L.C.D. #1 Hamilton ON L8L 7W4	NPRI
Longitude: NPRI #: Year: Latitude:		-79.8412 000000750 1996 43.2632			
Details Units: Air: Water:		tonnes 7.66			

DB Map Key Number of Direction/ Elevation Site Records Distance (m) (m) Substances Released: Toluene Land: Units: tonnes Air: 2.83 Water: Substances Released: Xylene (mixed isomers) Land: Units: tonnes Air: 1.4 Water: Substances Released: Isopropyl alcohol Land: Units: tonnes Air: Water: Substances Released: n-Butyl alcohol Land: Units: tonnes Air: Water: Substances Released: Chromium (and its compounds) Land: Units: tonnes Air: Water: Substances Released: Lead (and its compounds) Land: 30 4 of 4 W/42.0 79.8 Niagara Paint NPRI 2 Hillyard St. Box 402, L.C.D. #1 Hamilton ON L8L 7W4 Longitude: -79.8412 NPRI #: 000000750 1994 Year: Latitude: 43.2632 --Details--Units: tonnes Air: Water: Substances Released: Lead (and its compounds) Land: Units: tonnes Air: 15.9 Water: Substances Released: Toluene Land:

Units: tonnes Air: 2.59

Water: 2.59

**Substances Released:** Xylene (mixed isomers) **Land:** 

Units: tonnes Air: 1.3

Number of Direction/ Elevation Site DB Map Key Records Distance (m) (m)

Water:

Substances Released: Isopropyl alcohol

Land:

Units: tonnes

Air: Water:

Substances Released:

n-Butyl alcohol

Land:

Units: tonnes

Air: Water:

Substances Released: Chromium (and its compounds)

Land:

31 1 of 6 W/44.9 79.8 Unique Laminated Kitchens Ltd.

3 Hillyard Street Hamilton CITY OF HAMILTON

**EBR** 

**ECA** 

**FST** 

Order No: 20161213053

ON

Company Name:

2015 Year:

Notice Date: October 12, 2016 012-5595 EBR Registry No.: Ministry Ref. No.: 8014-9YUHKD Notice Type: Instrument Decision

Instrument Type: (EPA Part II.1-air) - Environmental Compliance Approval (project type: air)

Proposal Date: October 30, 2015

3 Hillyard Street Hamilton CITY OF HAMILTON Location: 3 Hillyard Street, Hamilton Ontario, Canada L8L 6A9 Proponent Address:

31 2 of 6 W/44.9 79.8 333678 Ontario Inc. operating as Unique Cabinet

> Concepts 3 Hillyard St Hamilton ON

Record Type:

https://www.accessenvironment.ene.gov.on.ca/instruments/8014-9YUHKD-14.pdf PDF URL:

Full Address:

7365-AE6KXN CofA Number: 9/30/2016 Date: Status: Approved Project Type: Air

31 3 of 6 W/44.9 79.8 **BOILER & PUMP MARINA WORKS LTD** 

3 HILLYARD ST **HAMILTON ON L8L 6A9** 

Instance Number: Cont Name:

FS Liquid Fuel Tank Instance Type:

Gasoline Fuel Type: Status: Active Capacity: 9092 Tank Material: Steel

**Corrosion Protection:** Impressed Current Single Wall UST Tank Type:

Install Year: 1981

Fuels Safety Private Fuel Outlet - Self Serve Parent Facility Type:

10777812

Facility Type: FS Liquid Fuel Tank

31 4 of 6 W/44.9 79.8 333678 Ontario Inc 3 hillyard Strret

Hamilton ON L8L 6A9

**GEN** 

Order No: 20161213053

PO Box Num:

Status:RegisteredCountry:CanadaGenerator #:ON9728336Approval Yrs::As of Sep 2016

SIC Code: SIC Description:

--Details--

Waste Code: 145 H

Waste Description: Wastes from the use of pigments, coatings and paints

Waste Code: 211 H

Waste Description: Aromatic solvents and residues

31 5 of 6 W/44.9 79.8 333678 Ontario Inc 3 hillyard Strret

PO Box Num: Status: Country:

Generator #: ON9728336
Approval Yrs:: As of May 2015

SIC Code: SIC Description:

--Details--

Waste Code: 211

Waste Description: Aromatic solvents and residues

Waste Code: 145

Waste Description: Wastes from the use of pigments, coatings and paints

31 6 of 6 W/44.9 79.8 Plaza Integrated Environments Ltd. SPL

Hamilton ON

Hamilton ON

**Ref NO:** 3627-63RHRU

Contaminant Code: 15

Contaminant Name: HYDRAULIC OIL

Contaminant Quantity: 220 L

Incident Cause:: Pipe Or Hose Leak

Incident Dt: 8/10/2004

Incident Reason:: Other - Reason not otherwise defined
Incident Summary:: Plaza Int - 220 L hydraulic oil to gnd. Cleaned.

MOE Reported Dt:8/11/2004Environmental Impact::Not AnticipatedNature of Impact::Soil Contamination

Receiving Medium:: Land Spill to Land

Sector Source Type:

Site Municipality: Hamilton

32 1 of 1 S/45.5 79.8 ON BORE

Borehole ID: 623490 Type: Borehole

Use:Geotechnical/Geological InvestigationStatus::Drill Method::Power augerUTM Zone::17Easting::594214Northing::4790463

 Easting::
 594214
 Northing::
 479046

 Location Accuracy::
 Orig. Ground Elev m::
 81.4

 Elev. Reliability Note::
 DEM Ground Elev m::
 80.2

 Total Depth m::
 6.6
 Primary Name::

Township:: Concession:: Lot:: Municipality:

Completion Date:: JUN-1967 Static Water Level:: -999.9

Primary Water Use:: Not Used Sec. Water Use::

<u>--Details--</u> **Stratum ID:** 218429689 **Top Depth(m):** 0.0

Bottom Depth(m): 0.9 Stratum Desc: FILL,BRICK,CINDERS, GRAVEL. MAN-MADE,LOOSE,MIXED, AGE POST-GLACIAL.

**Stratum ID:** 218429690 **Top Depth(m):** 0.9

Bottom Depth(m): 1.4 Stratum Desc: TILL,CLAY.

BROWN,GLACIAL,SOFT,WEATHERED, AGE

GLACIAL.

**Stratum ID:** 218429691 **Top Depth(m):** 1.4

Bottom Depth(m): 6.6 Stratum Desc: TILL,CLAY,SILT. VARI-COLOURED,GLACIAL,

VERY SOFT, FISSURED, AGE GLACIAL.

Order No: 20161213053

032 020

33 1 of 6 NNE/46.0 79.8 6 Mckinstry St Hamilton ON L8L6C1

Postal Code: City: Address2: Address1: Provstate:

*Order No.:* 20140925021

Addit. Info Ordered::

Report Date:26-SEP-14Report Type:Site ReportSearch Radius (km):.001

33 2 of 6 NNE/46.0 79.8 6 Mckinstry Street Hamilton ON

Postal Code: City: Address2: Address1:

Addit. Info Ordered::

 Provstate:
 20120508129

**Report Date:** 5/9/2012 4:14:25 PM

Report Type: Site Report
Search Radius (km): 0.25

Map Key	Number of Records	Direction/ Distance (m)	Elevation (m)	Site	DB
33	3 of 6	NNE/46.0	79.8	6 Mckinstry Street Hamilton ON	EHS
Postal Code City: Address2: Address1: Provstate: Order No.: Addit. Info C Report Date. Report Type Search Radi	Ordered:: : ::	20120521003 Fire Insur. Maps an 23-MAY-12 Standard Report .25	d/or Site Plans; To	opographic Maps; City Directory; Aerial Photos	
33	4 of 6	NNE/46.0	79.8	MORRISON ICE & SPRING WATER 6 MCKINSTRY ST HAMILTON ON L8L 6C1	SCT
Established: Plant Size (fi Employment	t²):	1929 5000 10			
Details Description: SIC/NAICS C		BOTTLED AND CA 2086	NNED SOFT DRII	NKS AND CARBONATED WATERS	
Description: SIC/NAICS C		MANUFACTURED 2097	ICE		
33	5 of 6	NNE/46.0	79.8	Arctic Glacier Premium Ice 6 McKinstry St Hamilton ON L8L 6C1	SCT
Established: Plant Size (fi Employment	t²):	01-AUG-29 5000			
Details Description: SIC/NAICS C		Soft Drink and Ice N 312110	Manufacturing		
33	6 of 6	NNE/46.0	79.8	ICECO 6 MCKINSTRY ST HAMILTON ON L8L 6C1	SCT
Established: Plant Size (fi Employment	t²):	1929 5000 10			
Details Description: SIC/NAICS C		Soft Drink and Ice N 312110	Manufacturing		
34	1 of 1	W/48.0	79.8	All Racking & Conveyors Sols 1 Hillyard St Hamilton ON L8L 6A9	SCT

Established: 01-AUG-97
Plant Size (ft²): 35000

Employment:

--Details--

Description: Industrial Machinery, Equipment and Supplies Wholesaler-Distributors

SIC/NAICS Code: 417230

Description: All Other Miscellaneous Fabricated Metal Product Manufacturing

SIC/NAICS Code: 332999

**Description:** Showcase, Partition, Shelving and Locker Manufacturing

SIC/NAICS Code: 337215

**Description:** Material Handling Equipment Manufacturing

SIC/NAICS Code: 333920

**Description:** All Other Plastic Product Manufacturing

SIC/NAICS Code: 326198

Description: Industrial Machinery, Equipment and Supplies Wholesaler-Distributors

SIC/NAICS Code: 417230

**Description:** Other Home Furnishings Wholesaler-Distributors

SIC/NAICS Code: 414390

Description: Other Ornamental and Architectural Metal Product Manufacturing

SIC/NAICS Code: 332329

35 1 of 2 N/48.3 79.8 SUNOPTA NPRI

70 Brant Street Hamilton ON L8L 4C8

 Longitude:
 -79.8381

 NPRI #:
 0000010170

 Year:
 2003

 Latitude:
 43.265

--Details--

Units: tonnes Air: 4.723

Water:

Substances Released: Chromium (and its compounds)

Land:

Units: tonnes Air: 4.969

Water:

**Substances Released:** PM10 - Particulate Matter <= 10 Microns

Land:

Units: tonnes Air: 2.573

Water:

**Substances Released:** PM2.5 - Particulate Matter <= 2.5 Microns

Land:

35 2 of 2 N/48.3 79.8 STAKE TECHNOLOGY LTD.

70 Brant Street Hamilton ON L8L 4C8

Order No: 20161213053

NPRI

Number of Direction/ Elevation Site DB Map Key Records Distance (m) (m)

Longitude: -79.8381 NPRI #: 0000010170 Year: 2002 Latitude: 43.265

--Details--

tonnes Units:

Air: Water:

Substances Released: Chromium (and its compounds)

Land:

Units: tonnes 1.655 Air:

Water:

Substances Released: PM10 - Particulate Matter <= 10 Microns

Land:

Units: tonnes .71 Air:

Water:

Substances Released: PM2.5 - Particulate Matter <= 2.5 Microns

Land:

36 1 of 1 N/50.5 79.8 HAMILTON HYDRO & ENGINEERING D

BRANT ST,3 POLES EAST OF MCKENSTRY ST.

-999.9

Order No: 20161213053

SPL

**TRANSFORMER HAMILTON CITY ON** 

Ref NO: 108593

Contaminant Code: Contaminant Name: Contaminant Quantity:

Incident Cause:: COOLING SYSTEM LEAK

LAND

Incident Dt: 12/27/1994

Incident Reason:: **EQUIPMENT FAILURE** 

Incident Summary:: HAMILTON HYDRO-0.5 L NON PCB TRANSFORMER TO GROUNDCLEAN-UP ONGOING.

MOE Reported Dt: 12/27/1994 Environmental Impact:: **POSSIBLE** Soil contamination Nature of Impact::

Receiving Medium::

SAC Action Class: Sector Source Type:

Site Municipality: 16101

> 37 1 of 1 S/52.6 79.8 **BORE** ON

> > Primary Name::

Concession::

623489 Borehole Borehole ID: Type:

Use: Geotechnical/Geological Investigation Status:: Drill Method:: Power auger UTM Zone:: 17 594254 Northing:: 4790443 Easting:: Location Accuracy:: Orig. Ground Elev m:: 81.4 80 Elev. Reliability Note:: DEM Ground Elev m::

Total Depth m:: 6.3

Township::

Lot:: Completion Date::

Municipality: JUN-1967 Static Water Level::

Primary Water Use:: Not Used Sec. Water Use::

Мар Кеу	Numbe Record		Direction/ Distance (m)	Elevation (m)	Site	DB
Details Stratum ID: Bottom Dept	th(m):	218429685 1.0			Top Depth(m): Stratum Desc:	0.0 FILL,BRICK,GRAVEL. MAN- MADE,LOOSE,MIXED, AGE POST-GLACIAL.
Stratum ID: Bottom Dept	th(m):	218429686 1.4			Top Depth(m): Stratum Desc:	1.0 SILT,CLAY. BROWN,SOFT,MIXED,AGE GLACIAL.
Stratum ID: Bottom Dept	th(m):	218429687 5.5			Top Depth(m): Stratum Desc:	1.4 TILL,SILT,CLAY, GRAVEL. BROWN,GLACIAL,HARD,LAYERED, AGE GLACIAL.
Stratum ID: Bottom Dept	th(m):	218429688 6.3			Top Depth(m): Stratum Desc:	5.5 TILL,CLAY,SILT,SHALERED,GLACIAL,HARD, AGE GLACIAL. 025 018 005 00000
38	1 of 33		SW/56.5	80.0	City of Hamilton 330 Wentworth St N Hamilton ON L8L 5W2	CA
Certificate #: Application V Issue Date: Approval Typ Status: Application V Client Name: Client Addre Client City:: Client Postal Project Desc Contaminant Emission Co	Year:  pe: Type: :: ess:: I Code:: cription:: ts::	2 1 A	943-7XFL79 009 1/25/2009 ir pproved			
38	2 of 33		SW/56.5	80.0	City of Hamilton 330 Wentworth Street Hamilton ON L8L 5W2	
Certificate #: Application V Issue Date: Approval Typ Status: Application V Client Name: Client Addre Client City:: Client Postal Project Desc Contaminant Emission Co	Year:  pe: Type: :: ess:: I Code:: cription:: ts::	2 9 V	.130151 005 /13/2005 Vaste Managemen mended	t Systems		
38	3 of 33		SW/56.5	80.0	CITY OF HAMILTON D SERVICES 330 WENTWORTH ST HAMILTON ON L8L 5W	N
License Issu	ıe Date:	5.	/25/2001			

Number of Direction/ Elevation Site DB Map Key Records Distance (m) (m)

Tank Status: Licensed Tank Status As Of: August 2007 Private Fuel Outlet Operation Type:

Gasoline Station - Self Serve Facility Type:

--Details--

Active Status: Year of Installation: 1988

**Corrosion Protection:** 

Capacity: 50000

Liquid Fuel Single Wall UST - Diesel Tank Fuel Type:

Status: Active Year of Installation: 1988

**Corrosion Protection:** 

50000 Capacity:

Tank Fuel Type: Liquid Fuel Single Wall UST - Diesel

Status: Active Year of Installation: 1988 **Corrosion Protection:** 

Capacity:

Liquid Fuel Single Wall UST - Diesel Tank Fuel Type:

Year of Installation: 1988 Active Status: **Corrosion Protection:** 

50000 Capacity:

Tank Fuel Type: Liquid Fuel Single Wall UST - Diesel

Active Status: Year of Installation: 1988

**Corrosion Protection:** 

25000 Capacity:

Tank Fuel Type: Liquid Fuel Single Wall UST - Gasoline

38 4 of 33 SW/56.5 80.0 CITY OF HAMILTON DIRECTOR, FLEET

> **SERVICES** 330 WENTWORTH ST N **HAMILTON ON L8L 5W2**

**FSTH** 

Order No: 20161213053

5/25/2001 License Issue Date: Tank Status: Licensed December 2008 Tank Status As Of: Private Fuel Outlet Operation Type:

Gasoline Station - Self Serve Facility Type:

--Details--

Status: Active Year of Installation: 1988

**Corrosion Protection:** 

Capacity: 50000

Liquid Fuel Single Wall UST - Diesel Tank Fuel Type:

Status: Active Year of Installation: 1988

**Corrosion Protection:** 

50000 Capacity:

Tank Fuel Type: Liquid Fuel Single Wall UST - Diesel

Status: Active Year of Installation: 1988

Map Key Number of Direction/ Elevation Site DB

**Corrosion Protection:** 

Capacity: 50000

Records

Tank Fuel Type: Liquid Fuel Single Wall UST - Diesel

Distance (m)

(m)

Status: Active Year of Installation: 1988

**Corrosion Protection:** 

Capacity: 50000

Tank Fuel Type: Liquid Fuel Single Wall UST - Diesel

Status: Active Year of Installation: 1988

**Corrosion Protection:** 

Capacity: 25000

Tank Fuel Type: Liquid Fuel Single Wall UST - Gasoline

38 5 of 33 SW/56.5 80.0 HAMILTON STREET RAILWAY COMPANY LIMITED

330 WENTWORTH STREET NORTH

HAMILTON ON L8L 5W2

Order No: 20161213053

PO Box Num: Status: Country:

 Generator #:
 ON0093703

 Approval Yrs::
 97,98,99

 SIC Code:
 4571

SIC Description: URBAN TRANSIT SYS.

--Details--

Waste Code: 211

Waste Description: AROMATIC SOLVENTS

Waste Code: 213

Waste Description: PETROLEUM DISTILLATES

Waste Code: 221

Waste Description: LIGHT FUELS

Waste Code: 222

Waste Description: HEAVY FUELS

Waste Code: 243
Waste Description: PCB'S

Waste Code: 251

Waste Description: OIL SKIMMINGS & SLUDGES

Waste Code: 252

Waste Description: WASTE OILS & LUBRICANTS

Waste Code: 262

Waste Description: DETERGENTS/SOAPS

Waste Code: 145

Waste Description: PAINT/PIGMENT/COATING RESIDUES

Waste Code: 146

Waste Description: OTHER SPECIFIED INORGANICS

Waste Code: 150

Waste Description: INERT INORGANIC WASTES

Map Key Number of Direction/ Elevation Site DB

Records Distance (m) (m)

38 6 of 33 SW/56.5 80.0 Disabled and Region Trasit System

330 Wentworth St. N. Hamilton ON L8L 5W2

**GEN** 

**GEN** 

Order No: 20161213053

PO Box Num: Status: Country:

 Generator #:
 ON2956660

 Approval Yrs::
 2011

 SIC Code:
 485990

SIC Description: Other Transit and Ground Passenger Transportation

--Details--

Waste Code: 251

Waste Description: OIL SKIMMINGS & SLUDGES

38 7 of 33 SW/56.5 80.0 CITY OF HAMILTON

330 WENTWORTH ST. NORTH HAMILTON ON L8L 5W2

PO Box Num: Status: Country:

 Generator #:
 ON0062441

 Approval Yrs::
 2012

 SIC Code:
 913150

SIC Description: Municipal Regulatory Services

--Details--

Waste Code: 242

Waste Description: HALOGENATED PESTICIDES

Waste Code: 262

Waste Description: DETERGENTS/SOAPS

Waste Code: 211

Waste Description: AROMATIC SOLVENTS

Waste Code: 331

Waste Description: WASTE COMPRESSED GASES

Waste Code: 150

Waste Description: INERT INORGANIC WASTES

Waste Code: 145

Waste Description: PAINT/PIGMENT/COATING RESIDUES

Waste Code: 312

Waste Description: PATHOLOGICAL WASTES

Waste Code: 111

Waste Description: SPENT PICKLE LIQUOR

Waste Code: 261

Waste Description: PHARMACEUTICALS

Waste Code: 114

Waste Description: OTHER INORGANIC ACID WASTES

Waste Code: 212

Waste Description: ALIPHATIC SOLVENTS

Waste Code: 148

Waste Description: INORGANIC LABORATORY CHEMICALS

Waste Code: 213

Waste Description: PETROLEUM DISTILLATES

Waste Code: 25

Waste Description: OIL SKIMMINGS & SLUDGES

Waste Code: 263

Waste Description: ORGANIC LABORATORY CHEMICALS

Waste Code: 243
Waste Description: PCBS

Waste Code: 221

Waste Description: LIGHT FUELS

Waste Code: 146

Waste Description: OTHER SPECIFIED INORGANICS

Waste Code: 252

Waste Description: WASTE OILS & LUBRICANTS

38 8 of 33 SW/56.5 80.0 HAMILTON (SEE&USE ON0093703)
320 WENTWORTH STREET NORTH GEN

330 WENTWORTH STREET NORTH

Order No: 20161213053

HAMILTON ON L8L 5W2

PO Box Num: Status: Country: Generator #:

 Generator #:
 ON0908800

 Approval Yrs::
 86,87,88,89,90

SIC Code: 0000

SIC Description: \*\*\* NOT DEFINED \*\*\*

38 9 of 33 SW/56.5 80.0 CITY OF HAMILTON 330 WENTWORTH ST. NORTH

HAMILTON ON L8L 5W2

PO Box Num: Status: Country:

 Generator #:
 ON0062441

 Approval Yrs::
 2011

 SIC Code:
 913150

SIC Description: Municipal Regulatory Services

--Details--

Waste Code: 221

Waste Description: LIGHT FUELS

Waste Code: 261

Waste Description: PHARMACEUTICALS

Waste Code: 145

Waste Description: PAINT/PIGMENT/COATING RESIDUES

Waste Code: 212

Waste Description: ALIPHATIC SOLVENTS

Waste Code: 243
Waste Description: PCBS

Waste Code: 252

Waste Description: WASTE OILS & LUBRICANTS

Waste Code: 213

Waste Description: PETROLEUM DISTILLATES

Waste Code: 150

Waste Description: INERT INORGANIC WASTES

Waste Code: 242

Waste Description: HALOGENATED PESTICIDES

Waste Code: 111

Waste Description: SPENT PICKLE LIQUOR

Waste Code: 114

Waste Description: OTHER INORGANIC ACID WASTES

Waste Code: 312

Waste Description: PATHOLOGICAL WASTES

Waste Code: 263

Waste Description: ORGANIC LABORATORY CHEMICALS

Waste Code: 211

Waste Description: AROMATIC SOLVENTS

Waste Code: 148

Waste Description: INORGANIC LABORATORY CHEMICALS

Waste Code: 331

Waste Description: WASTE COMPRESSED GASES

Waste Code: 146

Waste Description: OTHER SPECIFIED INORGANICS

Waste Code: 251

Waste Description: OIL SKIMMINGS & SLUDGES

Waste Code: 262

Waste Description: DETERGENTS/SOAPS

38 10 of 33 SW/56.5 80.0 HAMILTON (SEE&USE ON0093703) 19-269 GEN

330 WENTWORTH STREET NORTH

HAMILTON ON L8L 5W2

PO Box Num: Status: Country:

 Generator #:
 ON0908800

 Approval Yrs::
 92,93,94

 SIC Code:
 0000

SIC Description: \*\*\* NOT DEFINED \*\*\*

38 11 of 33 SW/56.5 80.0 Disabled and Region Trasit System 330 Wentworth St. N. GEN

Hamilton ON L8L 5W2

PO Box Num: Status: Country:

 Generator #:
 ON2956660

 Approval Yrs::
 2012

 SIC Code:
 485990

SIC Description: Other Transit and Ground Passenger Transportation

--Details--

Waste Code: 251

Waste Description: OIL SKIMMINGS & SLUDGES

38 12 of 33 SW/56.5 80.0 Disabled and Region Trasit System

330 Wentworth St. N. Hamilton ON L8L 5W2

PO Box Num: Status:

 Country:

 Generator #:
 ON2956660

 Approval Yrs::
 2010

 SIC Code:
 485990

SIC Description: Other Transit and Ground Passenger Transportation

--Details--

Waste Code: 251

Waste Description: OIL SKIMMINGS & SLUDGES

38 13 of 33 SW/56.5 80.0 CITY OF HAMILTON

330 WENTWORTH ST. NORTH 2ND FLOOR

GEN

**GEN** 

Order No: 20161213053

**HAMILTON ON L8L 5W2** 

PO Box Num:

Status: Country: Generator #:

 Generator #:
 ON0062441

 Approval Yrs::
 2009

 SIC Code:
 913150

SIC Description: Municipal Regulatory Services

--Details--

Waste Code: 111

Waste Description: SPENT PICKLE LIQUOR

Waste Code: 114

Waste Description: OTHER INORGANIC ACID WASTES

Waste Code: 145

Waste Description: PAINT/PIGMENT/COATING RESIDUES

Waste Code: 146

Waste Description: OTHER SPECIFIED INORGANICS

Waste Code: 148

Waste Description: INORGANIC LABORATORY CHEMICALS

Waste Code: 150

Waste Description: INERT INORGANIC WASTES

Waste Code: 211

Number of Site DB Map Key Direction/ Elevation Records Distance (m)

AROMATIC SOLVENTS Waste Description:

Waste Code: 212

ALIPHATIC SOLVENTS Waste Description:

Waste Code: 213

Waste Description: PETROLEUM DISTILLATES

Waste Code:

Waste Description: LIGHT FUELS

Waste Code: 242

HALOGENATED PESTICIDES Waste Description:

Waste Code: 243 **PCBS** Waste Description:

Waste Code:

**OIL SKIMMINGS & SLUDGES** Waste Description:

Waste Code: 252

Waste Description: WASTE OILS & LUBRICANTS

Waste Code:

Waste Description: **PHARMACEUTICALS** 

Waste Code:

Waste Description: **DETERGENTS/SOAPS** 

Waste Code: 263

Waste Description: ORGANIC LABORATORY CHEMICALS

Waste Code:

PATHOLOGICAL WASTES Waste Description:

Waste Code: 331

Waste Description: WASTE COMPRESSED GASES

14 of 33 SW/56.5 80.0 HAMILTON STREET RAILWAY COMPANY 38 **GEN** 

LIMITED 330 WENTHWORTH STREET NORTH

Order No: 20161213053

**HAMILTON ON L8L 5V2** 

PO Box Num: Status:

Country: Generator #:

ON0093703 Approval Yrs:: 88,89 4571 SIC Code:

SIC Description: URBAN TRANSIT SYS.

--Details--

Waste Code: 146

OTHER SPECIFIED INORGANICS Waste Description:

Waste Code: 221

Waste Description: LIGHT FUELS

Waste Code: 222

Waste Description: **HEAVY FUELS** 

Number of Direction/ Elevation Site DB Map Key Records Distance (m) (m) 38 15 of 33 SW/56.5

HAMILTON, CITY OF 80.0 330 WENTWORTH STREET NORTH

**HAMILTON ON L8L 5W2** 

**GEN** 

**GEN** 

Order No: 20161213053

PO Box Num: Status:

Country: ON0062435 Generator #: 99,00,01 Approval Yrs:: SIC Code: 8371

SIC Description: TRANSPORTATION ADMIN.

--Details--

Waste Code: 212

Waste Description: ALIPHATIC SOLVENTS

Waste Code: 213

PETROLEUM DISTILLATES Waste Description:

251 Waste Code:

Waste Description: **OIL SKIMMINGS & SLUDGES** 

Waste Code:

Waste Description: WASTE OILS & LUBRICANTS

38 16 of 33 SW/56.5 80.0 CITY OF HAMILTON

330 WENTWORTH ST. NORTH 2ND FLOOR

**HAMILTON ON L8L 5W2** 

PO Box Num:

Status: Country: Generator #:

ON0062441 Approval Yrs:: 2010 SIC Code: 913150

SIC Description: Municipal Regulatory Services

--Details--

263 Waste Code:

Waste Description: ORGANIC LABORATORY CHEMICALS

Waste Code:

OTHER SPECIFIED INORGANICS Waste Description:

Waste Code:

Waste Description: HALOGENATED PESTICIDES

243 Waste Code: Waste Description: **PCBS** 

312 Waste Code:

PATHOLOGICAL WASTES Waste Description:

Waste Code:

Waste Description: ALIPHATIC SOLVENTS

Waste Code:

Waste Description: PETROLEUM DISTILLATES

Waste Code:

SPENT PICKLE LIQUOR Waste Description:

Waste Code: 114

Waste Description: OTHER INORGANIC ACID WASTES

Waste Code: 148

Waste Description: INORGANIC LABORATORY CHEMICALS

Waste Code: 261

Waste Description: PHARMACEUTICALS

Waste Code: 221

Waste Description: LIGHT FUELS

Waste Code: 150

Waste Description: INERT INORGANIC WASTES

Waste Code: 262

Waste Description: DETERGENTS/SOAPS

Waste Code: 331

Waste Description: WASTE COMPRESSED GASES

Waste Code: 252

Waste Description: WASTE OILS & LUBRICANTS

Waste Code: 211

Waste Description: AROMATIC SOLVENTS

Waste Code: 145

Waste Description: PAINT/PIGMENT/COATING RESIDUES

Waste Code: 25°

Waste Description: OIL SKIMMINGS & SLUDGES

38 17 of 33 SW/56.5 80.0 HAMILTON, CORPORATION OF THE CITY OF GEN

330 WENTWORTH STREET NORTH FLEET

Order No: 20161213053

SERVICES SECTION HAMILTON ON L8L 5W2

PO Box Num: Status:

Country:
Generator #: ON0062441

Approval Yrs:: 01 SIC Code: 8371

SIC Description: TRANSPORTATION ADMIN.

--Details--

Waste Code: 145

Waste Description: PAINT/PIGMENT/COATING RESIDUES

Waste Code: 146

Waste Description: OTHER SPECIFIED INORGANICS

Waste Code: 150

Waste Description: INERT INORGANIC WASTES

Waste Code: 211

Waste Description: AROMATIC SOLVENTS

Waste Code: 212

Waste Description: ALIPHATIC SOLVENTS

Waste Code: 213

Map Key Number of Direction/ Elevation Site DB

Waste Description: PETROLEUM DISTILLATES

Distance (m)

Waste Code: 221

Records

Waste Description: LIGHT FUELS

Waste Code: 243
Waste Description: PCB'S

Waste Code: 251

Waste Description: OIL SKIMMINGS & SLUDGES

Waste Code: 252

Waste Description: WASTE OILS & LUBRICANTS

Waste Code: 262

Waste Description: DETERGENTS/SOAPS

38 18 of 33 SW/56.5 80.0 HAMILTON (SEE & USE ON0062441)Y LIMITED

330 WENTWORTH STREET NORTH HAMILTON ON L8L 5W2 **GEN** 

Order No: 20161213053

PO Box Num: Status:

Country:

 Generator #:
 ON0093703

 Approval Yrs::
 00,01

 SIC Code:
 4571

SIC Description: URBAN TRANSIT SYS.

--Details--

Waste Code: 251

Waste Description: OIL SKIMMINGS & SLUDGES

Waste Code: 252

Waste Description: WASTE OILS & LUBRICANTS

Waste Code: 262

Waste Description: DETERGENTS/SOAPS

Waste Code: 145

Waste Description: PAINT/PIGMENT/COATING RESIDUES

Waste Code: 146

Waste Description: OTHER SPECIFIED INORGANICS

Waste Code: 150

Waste Description: INERT INORGANIC WASTES

Waste Code: 211

Waste Description: AROMATIC SOLVENTS

Waste Code: 213

Waste Description: PETROLEUM DISTILLATES

Waste Code: 221

Waste Description: LIGHT FUELS

Waste Code: 222

Waste Description: HEAVY FUELS

Waste Code: 243
Waste Description: PCB'S

Number of Direction/ Elevation Site DB Map Key Records Distance (m) (m)

SW/56.5 80.0 HAMILTON, CORPORATION OF THE CITY OF 38 19 of 33

330 WENTWORTH STREET NORTH

GEN

GEN

Order No: 20161213053

**HAMILTON ON L8L 5W2** 

PO Box Num: Status: Country:

Generator #: ON0062441

Approval Yrs:: 00 SIC Code: 8371

TRANSPORTATION ADMIN. SIC Description:

--Details--

Waste Code: 145

Waste Description: PAINT/PIGMENT/COATING RESIDUES

Waste Code: 146

OTHER SPECIFIED INORGANICS Waste Description:

Waste Code: 150

Waste Description: **INERT INORGANIC WASTES** 

Waste Code: 211

AROMATIC SOLVENTS Waste Description:

Waste Code:

PETROLEUM DISTILLATES Waste Description:

Waste Code: 221

Waste Description: LIGHT FUELS

Waste Code: 222

**HEAVY FUELS** Waste Description:

243 Waste Code: Waste Description: PCB'S

Waste Code: 251

Waste Description: OIL SKIMMINGS & SLUDGES

Waste Code:

WASTE OILS & LUBRICANTS Waste Description:

Waste Code:

**DETERGENTS/SOAPS** Waste Description:

CITY OF HAMILTON 38 20 of 33 SW/56.5 80.0

330 WENTWORTH ST. NORTH 2ND FLOOR

**HAMILTON ON L8L 5W2** 

PO Box Num: Status:

Country:

Generator #: ON0062441

Approval Yrs:: 02,03,04,05,06,07,08

SIC Code: SIC Description:

--Details--Waste Code:

Waste Description: **PHARMACEUTICALS** 

Waste Code: 331

Waste Description: WASTE COMPRESSED GASES

Waste Code: 331

Waste Description: WASTE COMPRESSED GASES

Waste Code: 331

Waste Description: WASTE COMPRESSED GASES

Waste Code: 312

Waste Description: PATHOLOGICAL WASTES

Waste Code: 114

Waste Description: OTHER INORGANIC ACID WASTES

Waste Code: 114

Waste Description: OTHER INORGANIC ACID WASTES

Waste Code: 242

Waste Description: HALOGENATED PESTICIDES

Waste Code: 11

Waste Description: SPENT PICKLE LIQUOR

Waste Code: 263

Waste Description: ORGANIC LABORATORY CHEMICALS

Waste Code: 148

Waste Description: INORGANIC LABORATORY CHEMICALS

Waste Code: 243
Waste Description: PCB'S

Waste Code: 145

Waste Description: PAINT/PIGMENT/COATING RESIDUES

Waste Code: 146

Waste Description: OTHER SPECIFIED INORGANICS

Waste Code: 150

Waste Description: INERT INORGANIC WASTES

Waste Description: AROMATIC SOLVENTS

Waste Code: 211

Waste Code: 212

Waste Description: ALIPHATIC SOLVENTS

Waste Code: 213

Waste Description: PETROLEUM DISTILLATES

Waste Code: 221

Waste Description: LIGHT FUELS

Waste Code: 251

Waste Description: OIL SKIMMINGS & SLUDGES

Waste Code: 252

Waste Description: WASTE OILS & LUBRICANTS

Waste Code: 262

Waste Description: DETERGENTS/SOAPS

Map Key	Number of Records	Direction/ Distance (m)	Elevation (m)	Site	DB
38	21 of 33	SW/56.5	80.0	HAMILTON STREET RAILWAY 330 WENTWORTH ST. N. HAMILTON ON L8L 5W2	GEN
PO Box Num	n:				
Status:					
Country: Generator #:		ON093703			
Approval Yrs		86,87			
SIC Code:		0000			
SIC Descript	tion:	*** NOT DEFINED *	**		
<u>38</u>	22 of 33	SW/56.5	80.0	HAMILTON STREET RAILROAD 330 WENTWORTH ST. N. WENTWORTH ST. N. HAMILTON ON L8L 5W2	NPCB
Company Co Industry: Site Status: Transaction Inspection D	Date:	F0321			
Details Label: Serial No.: PCB Type/Co	ode:				
Location: Item/State: No. of Items:	_				
Manufacture					
Status: Contents:		In-Storage			
38	23 of 33	SW/56.5	80.0	HAMILTON STREET RAILROAD 330 WENTWORTH ST. N. HAMILTON ON L8L 5V1	NPCB
Company Co Industry:	ode:	F0326			
Site Status: Transaction Inspection D		1/29/1996			
Details Label: Serial No.: PCB Type/Co Location:	ode:	Low 50 - 10,000 pp	m		
Item/State: No. of Items: Manufacture Status:		Stored for Disposal			
Contents:		150.00 KG			
38	24 of 33	SW/56.5	80.0	HAMILTON STREET RAILROAD 330 WENTWORTH ST. N. HAMILTON ON L8L 5W2	NPCB
Company Co	ode:	F0316			

Industry: UNDEFINED

Site Status: Transaction Date: Inspection Date:

--Details--

**Label:** F031600

Serial No.:
PCB Type/Code: MINERAL OIL/UNKNOWN

Location:

Item/State: BARREL MINERAL OIL/FULL

No. of Items:

Manufacturer:

Status: STORED FOR DISPOSAL

Contents: 391664 KG

**Label:** F031601

Serial No.:

PCB Type/Code: MINERAL OIL/UNKNOWN
Location:
Item/State: TRANSFORMER/FULL
No. of Items: 5

Manufacturer:

Status: STORED FOR DISPOSAL

**Contents:** 325.221 KG

38 25 of 33 SW/56.5 80.0 HAMILTON STREET RAILROAD

330 WENTWORTH ST. N. HAMILTON ON L8L 5W2 **OPCB** 

Order No: 20161213053

 Year:
 2000

 Site Number:
 20190A006

Name Owner:

Additional Site Information:

--Details--

**Quantity:** 391.66

Address Site:

Description: Weight of Bulk Liquid with Low Level PCBs (< 1000 ppm) kg

**Quantity:** 325.22

Address Site:

Description: Weight of Liquid in Transformers with Low Level PCBs (< 1000 ppm) kg

Quantity: 5.00

Address Site:

**Description:** Number of Transformers with Low Level PCBs (< 1000 ppm) kg

38 26 of 33 SW/56.5 80.0 HAMILTON STREET RAILROAD 330 WENTWORTH ST. N. OPCB

HAMILTON ON L8L 5W2

 Year:
 1998

 Site Number:
 20190A006

Name Owner:

Additional Site Information:

<u>--Details--</u> **Quantity:** 391.66

Address Site:

Number of Direction/ Elevation Site DB Map Key Records Distance (m) (m) Weight of Bulk Liquid with Low Level PCBs (< 1000 ppm) kg Description: 325.22 Quantity: Address Site: Description: Weight of Liquid in Transformers with Low Level PCBs (< 1000 ppm) kg Quantity: 5.00 Address Site: Description: Number of Transformers with Low Level PCBs (< 1000 ppm) kg SW/56.5 80.0 HAMILTON STREET RAILROAD 38 27 of 33 **OPCB** 330 WENTWORTH ST. N. **HAMILTON ON L8L 5W2** 1995 Year: Site Number: 20190A006 Name Owner: Additional Site Information: --Details--Quantity: 3.00 Address Site: Number of Drums of Ballasts with High Level PCBs (>1000 ppm) Description: Quantity: 300.00 Address Site: Weight of Drums of Ballasts with High Level PCBs (>1000 ppm) kg Description: Quantity: 27.00 Address Site: Description: Number of Capacitors with High Level PCBs (>1000 ppm) Quantity: 200.00 Address Site: Weight of Capacitors with High Level PCBs (>1000 ppm) kg Description: Quantity: 509.00 Address Site: Description: Weight of Bulk Liquid with Low Level PCBs (< 1000 ppm) kg Quantity: 423.00 Address Site: Description: Weight of Liquid in Transformers with Low Level PCBs (< 1000 ppm) kg 5.00 Quantity: Address Site: Number of Transformers with Low Level PCBs (< 1000 ppm) kg Description: 38 28 of 33 SW/56.5 80.0 HAMILTON STREET RAILROAD **OPCB** 330 WENTWORTH ST. N. **HAMILTON ON L8L 5W2** 

Order No: 20161213053

 Year:
 1999

 Site Number:
 20190A006

Name Owner:

Additional Site Information:

--Details--

**Quantity:** 391.66

Address Site:

**Description:** Weight of Bulk Liquid with Low Level PCBs (< 1000 ppm) kg

Мар Кеу	Number of Records	Direction/ Distance (m)	Elevation (m)	Site	DB			
Quantity:		325.22						
Address Site: Description:		Weight of Liquid in	Weight of Liquid in Transformers with Low Level PCBs (< 1000 ppm) kg					
Quantity:		5.00						
Address Site: Description:		Number of Transfor	mers with Low Le	vel PCBs (< 1000 ppm) kg				
38	29 of 33	SW/56.5	80.0	HAMILTON STREET RAILWAY CO 330 WENTWORTH ST N HAMILTON ON L8L 5W2	PRT			
Location ID: Type:		23768 private						
Expiry Date: Capacity (L): Licence #:		225000.00 0001028412						
38	30 of 33	SW/56.5	80.0	HAMILTON STREET RAILROAD 330 WENTWORTH ST. NORTH HAMILTON ON L8L 5W2	REC			
Receiver #:: Facility Type: Approval Yrs:		201-90A006 TRANSFER STATIO 92,94,95,96,97,9	ON 98,99,00,01,02,03,0	04,05,06,07,08				
Details Waste Code: Waste Descrij	otion:	243 PCB'S						
38	31 of 33	SW/56.5	80.0	330 Wentworth Street North <unofficial> Hamilton ON L8L 5W2</unofficial>	SPL			
Ref NO:		0648-7HV6AZ						
Contaminant Contaminant	Name:	36 HYDROGEN CHLO	RIDE GAS (ANHY	(DROUS)				
Contaminant Incident Caus Incident Dt:	•	50 lb Other Discharges						
Incident Reas Incident Sumi		City of Hamilton: Hy	vdrogen chloride le	aking from cylinder				
MOE Reported	d Dt:	8/25/2008	rarogeri cilionae ie	aking nom cylinder				
Environmenta Nature of Impa Receiving Med	act::	Confirmed Soil Contamination						
SAC Action C	lass:	Land Spills						
Sector Source Site Municipa		Hamilton						
38	32 of 33	SW/56.5	80.0	DINEEN CONSTRUCTION 330 WENTWORTH AVE HAMILTON STREET RAILWAY SITE HAMILTON CITY ON	SPL			
Ref NO: Contaminant Contaminant		19424						

Number of Site DB Map Key Direction/ Elevation

Records

Contaminant Quantity: Incident Cause:: VALVE/FITTING LEAK OR FAILURE

Distance (m)

Incident Dt: 7/16/1988 VANDALISM Incident Reason::

Incident Summary:: BACKENTRY - DINEEN CONST 250 LTRS HYDRAULIC OIL FROM EQUIPMENT

(m)

MOE Reported Dt: 7/18/1988

Environmental Impact::

Nature of Impact::

Receiving Medium::

SAC Action Class:

Sector Source Type: Site Municipality:

LAND

16101

33 of 33 80.0 330 Wentworth N. CITY OF HAMITON, (WORKS 38 SW/56.5

YARD) < UNOFFICIAL>

SPL

**GEN** 

Order No: 20161213053

Hamilton ON

Ref NO: 5603-6TW4BF

Contaminant Code: 99 Contaminant Name: Unknown

Contaminant Quantity: Not Specified Not Specified

Incident Cause:: Discharge Or Bypass To A Watercourse

Incident Dt: 9/22/2006

Incident Reason:: Unknown - Reason not determined Incident Summary:: Hamilton: Discharge to onsite catch basin

MOE Reported Dt: 9/22/2006 Environmental Impact:: Possible

Nature of Impact:: Other Impact(s); Surface Water Pollution

Receiving Medium:: Water SAC Action Class: Sector Source Type: Other Site Municipality: Hamilton

39 1 of 15 NE/59.4 79.8 CANADIAN WASTE SERVICES INC.

77 BRANT STREET

**HAMILTON ON** 

PO Box Num: Status: Country:

ON2160000 Generator #: Approval Yrs:: 99,00,01,02 9999 SIC Code:

OTHER SERVICES SIC Description:

--Details--

Waste Code:

Waste Description: WASTE OILS & LUBRICANTS

Waste Code: 145

PAINT/PIGMENT/COATING RESIDUES Waste Description:

Waste Code:

OTHER SPECIFIED INORGANICS Waste Description:

243 Waste Code: Waste Description: PCB'S

Waste Code:

Waste Description: **OIL SKIMMINGS & SLUDGES** 

Map Key Number of Direction/ Elevation Site DB Records Distance (m) (m) 2 of 15 NE/59.4 79.8 PHILIP ENTERPRISES INC. 39 30-537 **GEN** 77 BRANT STREET C/O P.O. BOX 423 DEPOT 1 **HAMILTON ON L8L 7W2** PO Box Num: Status: Country: Generator #: ON0627203 Approval Yrs:: 94,95 9999 SIC Code: OTHER SERVICES SIC Description: --Details--145 Waste Code: Waste Description: PAINT/PIGMENT/COATING RESIDUES 146 Waste Code: Waste Description: OTHER SPECIFIED INORGANICS 243 Waste Code: Waste Description: PCB'S Waste Code: WASTE OILS & LUBRICANTS Waste Description: NE/59.4 39 3 of 15 79.8 WASTE MANAGEMENT OF CANADA **GEN CORPORATION** 77 BRANT STREET **HAMILTON ON** PO Box Num: Status: Country: Generator #: ON2160000 Approval Yrs:: 03,04,05 SIC Code: 562110 SIC Description: Waste Collection --Details--Waste Code: 145 Waste Description: PAINT/PIGMENT/COATING RESIDUES 251 Waste Code: Waste Description: **OIL SKIMMINGS & SLUDGES** 39 4 of 15 NE/59.4 79.8 PHILIP ENTERPRISES INC. **GEN** 77 BRANT STREET HAMILTON ON L8L 4C9 PO Box Num:

Order No: 20161213053

PO Box Num: Status: Country:

 Generator #:
 ON0627203

 Approval Yrs::
 88,89,90

 SIC Code:
 0000

SIC Description: \*\*\* NOT DEFINED \*\*\*

--Details--Waste Code

Waste Code: 146

Map Key	Number of Records	Direction/ Distance (m)	Elevation (m)	Site	DB
Waste Desc	ription:	OTHER SPECIFIED	NORGANICS		
<u>39</u>	5 of 15	NE/59.4	79.8	CANADIAN WASTE SERVICES OF ONTARIO INC. 77 BRANT STREET HAMILTON ON	GEN
PO Box Nun Status: Country: Generator #. Approval Yr. SIC Code: SIC Descript	: s::	ON2160000 96,97,98 9999 OTHER SERVICES			
Details Waste Code Waste Desc	=	145 PAINT/PIGMENT/C	OATING RESIDUES		
Waste Code Waste Desc		146 OTHER SPECIFIED	) INORGANICS		
Waste Code Waste Desc		243 PCB'S			
Waste Code Waste Desc		252 WASTE OILS & LUI	BRICANTS		
<u>39</u>	6 of 15	NE/59.4	79.8	PHILIP ENTERPRISES INC.(NON-HAZ.SOLID) 77 BRANT ST C/O P.O. BOX 423, STN. B HAMILTON ON L8L 7W2	GEN
PO Box Num Status: Country: Generator #. Approval Yr. SIC Code: SIC Descript	: s::	A130114 86 030			
39	7 of 15	NE/59.4	79.8	PHILIP (SEE & USE ON2160000) 30-537 77 BRANT STREET C/O P.O. BOX 423 DEPOT 1 HAMILTON ON L8L 7W2	GEN
PO Box Num Status: Country: Generator #. Approval Yr. SIC Code: SIC Descript	: s::	ON0627203 92,93,96,97,98 9999 OTHER SERVICES			
Details Waste Code Waste Desc		243 PCB'S			
Waste Code: Waste Description:		252 WASTE OILS & LUI	BRICANTS		

Мар Кеу	Number of Records	Direction/ Distance (m)	Elevation (m)	Site	DB
Waste Code: Waste Descr		146 OTHER SPECIFIE	D INORGANICS		
Waste Code: Waste Descr		145 PAINT/PIGMENT/COATING RESIDUES			
39	8 of 15	NE/59.4	79.8	CANADIAN WASTE SERVICES INC. 77 BRANT STREET HAMILTON ON L8L 7W2	REC
Receiver #:: Facility Type Approval Yrs		A100144 TRANSFER STAT 06,07,08	ION - PROCESSING		
<u>39</u>	9 of 15	NE/59.4	79.8	PHILIP ENTERPRISES INC. (NON-HAZ.) 77 BRANT STREET P.O. BOX 423 STATION B HAMILTON ON L8L 7W2	REC
Receiver #:: Facility Type Approval Yrs		A100144 TRANSFER STAT 90,92,93,94	ION		
Details Waste Code: Waste Descr		251 OIL SKIMMINGS 8	& SLUDGES		
Waste Code: Waste Descr		270 OTHER SPECIFIE	D ORGANICS		
Waste Code: Waste Descr		146 OTHER SPECIFIE	D INORGANICS		
Waste Code: Waste Descr		148 INORGANIC LABO	DRATORY CHEMICAL	LS	
39	10 of 15	NE/59.4	79.8	PHILIP ENTERPRISES (SEE & USE A100144) 77 BRANT STREET HAMILTON ON	REC
Receiver #::		A130114			
Facility Type Approval Yrs		06,07,08			
39	11 of 15	NE/59.4	79.8	PHILIP ENTERPRISES INC.(NON-HAZ.SOLID) 77 BRANT ST C/O P.O. BOX 423, STN. B HAMILTON ON L8L 7W2	REC
Receiver #:: Facility Type Approval Yrs		A130114 TRANSFER STAT 86,87,88,89,90,92,			
Details Waste Code: Waste Descr		262 DETERGENTS/SC	)APS		
Waste Code: Waste Description:		221 LIGHT FUELS			

Number of Direction/ Elevation Site DB Map Key Records Distance (m) (m) Waste Code: 146 OTHER SPECIFIED INORGANICS Waste Description: Waste Code: **INERT INORGANIC WASTES** Waste Description: 12 of 15 NE/59.4 79.8 **PHILIP ENTERPRISES** 39 SPL 77 BRANT STREET TRANSPORT TRUCK (CARGO) **HAMILTON CITY ON** Ref NO: 57389 Contaminant Code: Contaminant Name: Contaminant Quantity: PIPE/HOSE LEAK Incident Cause:: Incident Dt: 9/16/1991 Incident Reason:: **ERROR** Incident Summary:: PHILIP ENTERPRISES TRUCK 250 L HYDRAULIC FLUID TO GROUND-CLEANED UP. MOE Reported Dt: 9/16/1991 NOT ANTICIPATED Environmental Impact:: Nature of Impact:: Soil Contamination Receiving Medium:: LAND SAC Action Class: Sector Source Type: 16101 Site Municipality: NE/59.4 79.8 39 13 of 15 Waste Management of Canada Corporation **WDS** 77 Brant Street Hamilton ON Certificate No.: A100144 1/12/2005 Issue Date: Status: Approved Application Status: Concession: Lot: Region/County: Proponent: Address: City: Facility Type: **District Office:** Municipalities Served: Total Area (ha): Landfill Capacity (m3): Landfill Monitoring: Landfill Control Type:

Order No: 20161213053

erisinfo.com | Environmental Risk Information Services

Est. Closure Date:
Transfer Area (ha):
Transfer Capacity (m³):
Transfer Sites Certificate No.:
Incinerator Area (ha):
Incinerator Capacity (t):
Processing Area (m³):
Processing Volume (m³):
Processing Feed (m³):
Mobile Units:
Mobile Description:

DB Number of Direction/ Elevation Site Map Key Records Distance (m) (m)

Mobile Unit Certificate No.:

Waste Type: Waste Type Other: Waste Class:

Other Approvals/Permits: Approval Description: Waste Description: Site Closing Description:

PDF URL: Record Type: Project Type:

> 14 of 15 NE/59.4 79.8 77 Brant Street 39 **WDS** Hamilton ON

Certificate No.: A100144 8/28/2001 Issue Date: Approved Status: **Application Status:** Notice

Concession:

Lot: Region/County:

Proponent: Canadian Waste Services Inc. 1275 North Service Road West Address:

City: Oakville Facility Type: Transfer

Hamilton - District **District Office:** Ontario

Municipalities Served: Total Area (ha): 0.0001 Landfill Capacity (m³):

Landfill Monitoring: Landfill Control Type: Est. Closure Date: Transfer Area (ha):

Transfer Capacity (m³): 16000 Transfer Sites Certificate No.: n/a

Incinerator Area (ha): Incinerator Capacity (t): Processing Area (m3): Processing Capacity (m³/d): Processing Volume (m³): Processing Feed (m³): Mobile Units:

Mobile Description: Mobile Capacity:

Mobile Unit Certificate No.:

Waste Type: Waste Type Other: Waste Class: Other Approvals/Permits:

Approval Description: Waste Description: Site Closing Description:

PDF URL: Record Type: Project Type:

> 39 15 of 15 NE/59.4 79.8 77 Brant Street **WDS** Hamilton ON

> > Order No: 20161213053

Certificate No.: A100144 Issue Date: 9/12/2002

Number of Direction/ Elevation Site DB Map Key Records Distance (m) (m)

Status: Application Status: Approved Notice

Concession:

Lot:

Region/County:

Proponent: Address: 5045 South Service Road, 3rd Floor

Burlington City: Facility Type: Transfer **District Office:** Hamilton - District Municipalities Served:

Total Area (ha): Landfill Capacity (m3): Landfill Monitoring:

Landfill Control Type: Est. Closure Date: Transfer Area (ha):

Transfer Capacity (m3): 16000 Transfer Sites Certificate No.: A100144

Incinerator Area (ha): Incinerator Capacity (t): Processing Area (m3): Processing Capacity (m³/d): Processing Volume (m³): Processing Feed (m³): Mobile Units: Mobile Description:

Mobile Unit Certificate No.:

Waste Type: Waste Type Other:

Mobile Capacity:

Waste Class: Other Approvals/Permits:

Approval Description: Waste Description: Site Closing Description:

1 of 10

PDF URL: Record Type: Project Type: Canadian Waste Services Inc.

Hamilton 0.00001

> WNW/65.7 79.8

JOHN KENYON LTD. 54 Munroe Street Hamilton ON

**GEN** 

Order No: 20161213053

PO Box Num: Status: Country:

40

ON1217600 Generator #: Approval Yrs:: 2013 SIC Code: 232340

SIC Description: METALLIC AND OTHER SIDING WORK

--Details--

Waste Code:

WASTE OILS & LUBRICANTS Waste Description:

Waste Code:

AROMATIC SOLVENTS Waste Description:

Waste Code:

PAINT/PIGMENT/COATING RESIDUES Waste Description:

232 Waste Code:

Number of Direction/ Elevation Site DB Map Key Records Distance (m) (m) Waste Description: POLYMERIC RESINS 40 2 of 10 WNW/65.7 79.8 JOHN KENYON LTD. **GEN** 54 Munroe Street Hamilton ON L8L 3V7 PO Box Num: Status: Country: Generator #: ON1217600 Approval Yrs:: 2009 232340 SIC Code: SIC Description: --Details--Waste Code: 145 PAINT/PIGMENT/COATING RESIDUES Waste Description: Waste Code: Waste Description: AROMATIC SOLVENTS 232 Waste Code: POLYMERIC RESINS Waste Description: Waste Code: 252 WASTE OILS & LUBRICANTS Waste Description: 40 3 of 10 WNW/65.7 79.8 JOHN KENYON LTD. GEN **54 MUNROE AVENUE HAMILTON ON L8L 3V7** PO Box Num: Status: Country: ON1217600 Generator #: Approval Yrs:: 89,98,99,00,01 SIC Code: 3751 PAINT & VARNISH IND. SIC Description: --Details--145 Waste Code: Waste Description: PAINT/PIGMENT/COATING RESIDUES Waste Code: AROMATIC SOLVENTS Waste Description: Waste Code: POLYMERIC RESINS Waste Description: JOHN KENYON LTD. 40 4 of 10 WNW/65.7 79.8 **GEN** 54 Munroe Street Hamilton ON L8L 3V7

Order No: 20161213053

PO Box Num: Status: Country:

 Generator #:
 ON1217600

 Approval Yrs::
 As of May 2015

SIC Code:

erisinfo.com | Environmental Risk Information Services

Number of Direction/ Elevation Site DB Map Key

Records Distance (m) (m)

SIC Description:

--Details--

Waste Code: 145

Waste Description: Wastes from the use of pigments, coatings and paints

Waste Code:

Aromatic solvents and residues Waste Description:

Waste Code:

Polymeric resins Waste Description:

WNW/65.7 JOHN KENYON LTD. 40 5 of 10 79.8 **GEN** 54 Munroe Street

Hamilton ON L8L 3V7

PO Box Num: Status: Country:

ON1217600 Generator #: Approval Yrs:: 2010 232340 SIC Code:

SIC Description:

--Details--

Waste Code:

Waste Description: PAINT/PIGMENT/COATING RESIDUES

Waste Code:

AROMATIC SOLVENTS Waste Description:

Waste Code: 232

POLYMERIC RESINS Waste Description:

Waste Code: 252

Waste Description: WASTE OILS & LUBRICANTS

6 of 10 WNW/65.7 JOHN KENYON LTD. 40 79.8 GEN 54 Munroe Street

Order No: 20161213053

Hamilton ON L8L 3V7

PO Box Num: Status: Country:

ON1217600 Generator #:

Approval Yrs:: 02,03,04,05,06,07,08

SIC Code: SIC Description:

--Details--

252 Waste Code:

WASTE OILS & LUBRICANTS Waste Description:

Waste Code:

Waste Description: PAINT/PIGMENT/COATING RESIDUES

Waste Code:

AROMATIC SOLVENTS Waste Description:

Waste Code: 232

Number of Direction/ Elevation Site DB Map Key Records Distance (m) (m) Waste Description: POLYMERIC RESINS 40 7 of 10 WNW/65.7 79.8 JOHN KENYON LTD. 22-386 **GEN 54 MUNROE AVENUE HAMILTON ON L8L 3V7** PO Box Num: Status: Country: Generator #: ON1217600 Approval Yrs:: 92,93,94,95,96,97 SIC Code: 3751 SIC Description: PAINT & VARNISH IND. --Details--Waste Code: 145 PAINT/PIGMENT/COATING RESIDUES Waste Description: 211 Waste Code: Waste Description: AROMATIC SOLVENTS 232 Waste Code: POLYMERIC RESINS Waste Description: 8 of 10 WNW/65.7 79.8 JOHN KENYON LTD. 40 GEN 54 Munroe Street Hamilton ON L8L 3V7 PO Box Num: Status: Country: Generator #: ON1217600 Approval Yrs:: 2011 SIC Code: 232340 SIC Description: --Details--Waste Code: 145 PAINT/PIGMENT/COATING RESIDUES Waste Description: Waste Code: Waste Description: WASTE OILS & LUBRICANTS Waste Code: AROMATIC SOLVENTS Waste Description: Waste Code: POLYMERIC RESINS Waste Description: JOHN KENYON LTD. 40 9 of 10 WNW/65.7 79.8 **GEN** 54 Munroe Street Hamilton ON L8L 3V7 PO Box Num: Status:

Order No: 20161213053

Country:

ON1217600 Generator #: Approval Yrs:: 2012 SIC Code: 232340

SIC Description:

--Details--

Waste Code: 252

Waste Description: WASTE OILS & LUBRICANTS

Waste Code: 232

Waste Description: POLYMERIC RESINS

Waste Code: 211

Waste Description: AROMATIC SOLVENTS

Waste Code: 145

Waste Description: PAINT/PIGMENT/COATING RESIDUES

40 10 of 10 WNW/65.7 79.8 JOHN KENYON LTD. 54 Munroe Street

Hamilton ON L8L 3V7

PO Box Num:

Status:RegisteredCountry:CanadaGenerator #:ON1217600Approval Yrs::As of Sep 2016

SIC Code: SIC Description:

--Details--

Waste Code: 145 H

Waste Description: Wastes from the use of pigments, coatings and paints

Waste Code: 232 H

Waste Description: Polymeric resins

Waste Code: 211 H

Waste Description: Aromatic solvents and residues

41 1 of 24 NE/67.7 79.7 HOTZ FERROUS INC

171 BRANT ST HAMILTON ON L8L 4C9

Code: 01169400 Facility: SCRAP METALS

Description: List Name:

41 2 of 24 NE/67.7 79.7 HOTZ FERROUS INC 171 BRANT ST AUWR

HAMILTON ON L8L4C9

Code: 01169400
Facility: SCRAP METALS
Description:

Description: List Name:

> 41 3 of 24 NE/67.7 79.7 77-171 Brant St Hamilton ON L8L 4C9

Map Key	Number of Records	Direction/ Distance (m)	Elevation (m)	Site	DB
Postal Code: City: Address2: Address1: Provstate:	:				
Order No.:		20050921026			
Addit. Info O Report Date: Report Type: Search Radii	:	9/23/2005 Site Report 0.25			
41	4 of 24	NE/67.7	79.7	PHILIP ENTERPRISES INC 171 BRANT ST HAMILTON ON L8L 4C9	EXP
Instance ID: TSSA Progra Maximum Ha Facility Type Expired Date Instance Nur Instance Typ Status: Description:	azard Rank: e: e: mber: ne:	FS Liquid Fuel Tank 9/15/1990 10775705 FS Liquid Fuel Tank EXPIRED Fuels Safety Private	<	f Serve	
41	5 of 24	NE/67.7	79.7	PHILIP ENTERPRISES INC 171 BRANT ST HAMILTON ON L8L 4C9	EXP
Instance ID: TSSA Progra Maximum Ha Facility Type Expired Date Instance Nur Instance Typ Status: Description:	azard Rank: o: o: o: oe:	FS Liquid Fuel Tank 7/10/1990 10775687 FS Liquid Fuel Tank EXPIRED Fuels Safety Private	κ.	f Serve	
<u>41</u>	6 of 24	NE/67.7	79.7	PHILIP ENTERPRISES INC 171 BRANT ST HAMILTON ON	EXP
Instance ID: TSSA Progra Maximum Ha Facility Type Expired Date	azard Rank: e:	39010			
Instance Nur Instance Typ Status: Description:	mber: pe:	10775714 FS Piping EXPIRED FS Piping			
41	7 of 24	NE/67.7	79.7	PHILIP ENTERPRISES INC 171 BRANT ST HAMILTON ON	EXP
Instance ID:		37171			

Map Key	Number of Records	Direction/ Distance (m)	Elevation (m)	Site	DB
TSSA Progra Maximum Ha Facility Type Expired Date Instance Nur Instance Typ Status:	azard Rank: e: e: mber: pe:	10775705 FS Liquid Fuel Tank EXPIRED			
Description:		FS Liquid Fuel Tank			
<u>41</u>	8 of 24	NE/67.7	79.7	PHILIP ENTERPRISES INC 171 BRANT ST HAMILTON ON L8L 4C9	EXP
Instance ID: TSSA Progra Maximum Ha Facility Type Expired Date Instance Nur Instance Typ Status: Description:	azard Rank: e: e: mber: pe:	7/10/1990 10775687 FS Liquid Fuel Tank EXPIRED			
<u>41</u>	9 of 24	NE/67.7	79.7	PHILIP ENTERPRISES INC 171 BRANT ST HAMILTON ON	EXP
Instance ID: TSSA Progra Maximum Ha Facility Type Expired Date Instance Nur Instance Typ	azard Rank: n: n: mber:	37996 10775696 FS Piping			
Status: Description:		EXPIRED FS Piping			
<u>41</u>	10 of 24	NE/67.7	79.7	PHILIP ENTERPRISES INC 171 BRANT ST HAMILTON ON	EXP
Instance ID: TSSA Progra Maximum Ha Facility Type	azard Rank: e:	380736			
Expired Date Instance Nur Instance Typ Status: Description:	mber: pe:	9318030 FS Facility EXPIRED Fuels Safety Private	Fuel Outlet - Seli	f Serve	
<u>41</u>	11 of 24	NE/67.7	79.7	PHILIP ENTERPRISES INC 171 BRANT ST HAMILTON ON	EXP
Instance ID: TSSA Progra Maximum Ha Facility Type	azard Rank:	384039			

DB Number of Direction/ Elevation Site Map Key Records Distance (m) (m)

**Expired Date:** 

Instance Number: 9308990 Instance Type: FS Facility **EXPIRED** Status:

Description: Fuels Safety Private Fuel Outlet - Self Serve

41 12 of 24 NE/67.7 79.7 PHILIP ENTERPRISES INC

171 BRANT ST

**FST** 

Order No: 20161213053

**HAMILTON ON L8L 4C9** 

Instance Number: 11282572

Cont Name:

Instance Type: FS Liquid Fuel Tank

Gasoline Fuel Type: Active Status: Capacity: 45460 Tank Material: Steel

**Corrosion Protection:** Sacrificial anode Single Wall UST Tank Type:

Install Year: 1989

Parent Facility Type: Fuels Safety Private Fuel Outlet - Self Serve

FS Liquid Fuel Tank Facility Type:

NE/67.7 79.7 PHILIP ENTERPRISES INC 41 13 of 24 **FSTH** 

171 BRANT ST **HAMILTON ON L8L 4C9** 

8/16/1994 License Issue Date: Tank Status: Licensed December 2008 Tank Status As Of:

Operation Type: Private Fuel Outlet Facility Type: Gasoline Station - Self Serve

--Details--

Status: Active Year of Installation: 1989

**Corrosion Protection:** 

45460 Capacity:

Tank Fuel Type: Liquid Fuel Single Wall UST - Gasoline

PHILIP ENTERPRISES INC 14 of 24 NE/67.7 79.7 41 **FSTH** 171 BRANT ST

**HAMILTON ON L8L 4C9** 

License Issue Date: 8/16/1994

Tank Status: Licensed Tank Status As Of: August 2007 Operation Type: Private Fuel Outlet

Gasoline Station - Self Serve Facility Type:

--Details--

Status: Active Year of Installation: 1989

**Corrosion Protection:** 

Capacity:

Tank Fuel Type: Liquid Fuel Single Wall UST - Gasoline

Map Key Number of Direction/ Elevation Site DB Records Distance (m) (m) 15 of 24 NE/67.7 79.7 PHILIP (OUT OF BUS) 41 30-538 **GEN** 171 BRANT STREET **HAMILTON ON L8L 4C9** PO Box Num: Status: Country: Generator #: ON0627204 92,93,94,95,96,97,98 Approval Yrs:: SIC Code: 4561 SIC Description: GEN. FREIGHT TRUCK. --Details--212 Waste Code: ALIPHATIC SOLVENTS Waste Description: Waste Code: 213 PETROLEUM DISTILLATES Waste Description: Waste Code: 252 Waste Description: WASTE OILS & LUBRICANTS PHILIP ENTERPRISES INC. 41 16 of 24 NE/67.7 79.7 GEN 171 BRANT STREET **HAMILTON ON L8L 4C9** PO Box Num: Status: Country: ON0627204 Generator #: 88,89,90 Approval Yrs:: SIC Code: 0000 SIC Description: \*\*\* NOT DEFINED \*\*\* --Details--Waste Code: 213 Waste Description: PETROLEUM DISTILLATES Waste Code: Waste Description: WASTE OILS & LUBRICANTS 41 17 of 24 NE/67.7 79.7 WESTGLEN INTERNATIONAL SYSTEMS **GEN** WESTGLEN TRUCK SYSTEMS 171 BRANT ST. HAMILTON ON L8L 4C9 PO Box Num: Status: Country: Generator #: ON0721800 Approval Yrs:: 86,87,88,89,90 SIC Code: 4561 SIC Description: GEN. FREIGHT TRUCK. --Details--

Order No: 20161213053

PETROLEUM DISTILLATES

213

Waste Code:

Waste Description:

Map Key	Number of Records	Direction/ Distance (m)	Elevation (m)	Site	DB
41	18 of 24	NE/67.7	79.7	WESTGLEN (OUT OF BUS) WESTGLEN TRUCK SYSTEMS 171 BRANT ST. HAMILTON ON L8L 4C9	GEN
PO Box Num Status:	):				
Country:					
Generator #: Approval Yrs		ON0721800 97,98			
SIC Code:	·	4561			
SIC Descript	ion:	GEN. FREIGHT TR	RUCK.		
Details		040			
Waste Code: Waste Descr		213 PETROLEUM DIST	TILLATES		
44	40 of 24	NE/67.7	79.7	WESTOLEN INTERNATIONAL SVETEMS 42	
<u>41</u>	19 of 24	NE/07.7	79.7	WESTGLEN INTERNATIONAL SYSTEMS 42- 187	GEN
				WESTGLEN TRUCK SYSTEMS 171 BRANT ST. HAMILTON ON L8L 4C9	
PO Box Num Status:	n:				
Country:					
Generator #:		ON0721800			
Approval Yrs SIC Code:	S::	92,93,94,95,96 4561			
SIC Descript	ion:	GEN. FREIGHT TR	RUCK.		
Details Waste Code:		213			
Waste Descr		PETROLEUM DIST	TILLATES		
41	20 of 24	NE/67.7	79.7	PHILIP ENTERPRISES INC 171 BRANT ST HAMILTON ON L8L 4C9	PRT
Location ID:		5844			
Type:		retail			
Expiry Date: Capacity (L): Licence #:		50000 0001030844			
41	21 of 24	NE/67.7	79.7	PHILIP ENTERPRISES INC 171 BRANT ST HAMILTON ON L8L 4C9	PRT
Location ID: Type:		5844 private			
Expiry Date: Capacity (L): Licence #:		45460.00 0001028483			
41	22 of 24	NE/67.7	79.7	PHILIP ENTERPRISES INC R J HAWORTH 171 BRANT ST HAMILTON ON L8L 4C9	PRT

Number of Direction/ Elevation Site DB Map Key Records Distance (m) (m) 5844 Location ID: retail Type: Expiry Date: 45460 Capacity (L): Licence #: 0076427590 41 23 of 24 NE/67.7 79.7 PHILIP ENTERPRISES **SPL** FUEL YARD STATION 171 BRANT ST. HAMILTON WASTE DISPOSAL SITE. **HAMILTON CITY ON L8L 4C9** Ref NO: 65710 Contaminant Code: Contaminant Name: Contaminant Quantity: Incident Cause:: VALVE/FITTING LEAK OR FAILURE Incident Dt: 1/2/1992 Incident Reason:: **EQUIPMENT FAILURE** Incident Summary:: PHILIP ENTERPRISES - 45L DIESEL FUEL TO GROUND AT FUEL PUMP STATION. MOE Reported Dt: 1/2/1992 Environmental Impact:: **POSSIBLE** Soil Contamination Nature of Impact:: Receiving Medium:: LAND SAC Action Class: Sector Source Type: Site Municipality: 16101 79.7 PHILIP ENVIRONMENTAL INC. 41 24 of 24 NE/67.7 SPL 171 BRANT ST. MOTOR VEHICLE (OPERATING FLUID) **HAMILTON CITY ON L8L 4C9** Ref NO: 65171 Contaminant Code: Contaminant Name: Contaminant Quantity: Incident Cause:: PIPE/HOSE LEAK Incident Dt: 12/12/1991 Incident Reason:: **OTHER** PHILIP ENVIRONMENTAL-136LDIESEL FUEL TO THE GROUNDFROM TRUCK, REMOVED. Incident Summary:: 12/12/1991 MOE Reported Dt: Environmental Impact:: **NOT ANTICIPATED** Nature of Impact:: Receiving Medium:: LAND SAC Action Class:

Sector Source Type:

Site Municipality: 16101

42 1 of 1 SW/71.3 80.8 **BORE** ON

Order No: 20161213053

622445 Borehole Borehole ID: Type:

Geotechnical/Geological Investigation Status:: Use:

Drill Method:: Power auger UTM Zone:: 17 594124 4790503 Easting:: Northing:: Location Accuracy:: Orig. Ground Elev m:: 81.4 Elev. Reliability Note:: DEM Ground Elev m:: 80.6

Total Depth m:: 6.3 Primary Name:: Township:: Concession::

Lot:: Municipality:

Direction/ Site DB Map Key Number of Elevation Records Distance (m) (m) Static Water Level:: Completion Date:: JUN-1967 -999.9 Primary Water Use:: Not Used Sec. Water Use:: --Details--Stratum ID: 218425617 Top Depth(m): 0.0 Bottom Depth(m): Stratum Desc: FILL, GRAVEL, SAND. MAN-1.0 MADE, LOOSE, MIXED, AGE POST-GLACIAL. Stratum ID: 218425618 Top Depth(m): Bottom Depth(m): 1.4 Stratum Desc: SILT, CLAY. BROWN, UNIFORM, AGE GLACIAL. Stratum ID: 218425619 Top Depth(m): 14 Bottom Depth(m): Stratum Desc: TILL, SILT, CLAY. 5.5 BROWN, GLACIAL, DENSE, UNIFORM, AGE GLACIAL. 218425620 Top Depth(m): Stratum ID: 5.5 Bottom Depth(m): Stratum Desc: TILL,SILT,CLAY,SHALEBROWN,GLACIAL,VE 6.2 RY DENSE, UNIFORM, AGE GLACIAL. Stratum ID: 218425621 Top Depth(m): Bottom Depth(m): Stratum Desc: BEDROCK, SHALE. RED, WEATHERED, AGE UNDIFFERENTIATED. 020 025 00000006000450370 43 1 of 1 SW/72.4 80.9 City of Hamilton **ECA** 330 Wentworth Street North City of Hamilton ON L8L 5W2 Record Type: PDF URL: Full Address: 330 Wentworth Street North City of Hamilton L8L 5W2 2467-9GRRZP CofA Number:

28-FEB-14 Date: Status: Approved Project Type: Air/Noise

44 1 of 1 NNW/86.6 79.8 **BORE** ON

Type:

Borehole ID: 621355

Geotechnical/Geological Investigation Use:

Drill Method:: Power auger 594174 Northing:: Easting::

Location Accuracy:: Elev. Reliability Note:: 18 Total Depth m::

Township::

Lot::

Completion Date:: **DEC-1963** 

Primary Water Use:: Not Used

--Details--

Stratum ID: 218420536

Bottom Depth(m): 2.7

Stratum ID: 218420538 Bottom Depth(m): 16.8

Status:: UTM Zone::

17 4790893 Orig. Ground Elev m:: 79.2 DEM Ground Elev m:: 79.8 Primary Name::

Concession:: Municipality: Static Water Level::

-999.9

Sec. Water Use::

Top Depth(m):

Stratum Desc: FILL, SAND, CLAY, SILT. BROWN, MAN-

Borehole

MADE, LOOSE, AGE POST-GLACIAL.

Order No: 20161213053

Top Depth(m):

Stratum Desc: CLAY, GRAVEL. GREEN, SOFT, AGE

GLACIAL.

Map Key	Numbe Record		Direction/ Distance (m)	Elevation (m)	Site	DB
Stratum ID: Bottom Dept	th(m):	218420539 18.0			Top Depth(m): Stratum Desc:	16.8 TILL,CLAY. GREEN,GLACIAL,VERY HARD, AGE GLACIAL. 0000000900090012001800050055007000300
Stratum ID: Bottom Dept	th(m):	218420537 5.5			Top Depth(m): Stratum Desc:	2.7 CLAY,SILT. BROWN,STIFF,AGE GLACIAL.
45	1 of 1		W/87.3	79.8	ON	BORE
Borehole ID: Use: Drill Method: Easting:: Location Act Elev. Reliabi Total Depth I Township:: Lot:: Completion I Primary Wat	:: curacy:: llity Note:: m:: Date::	625589 Geotechnic Power auge 593994 9.5 JUL-1966 Not Used	al/Geological Inves	stigation	Type: Status:: UTM Zone:: Northing:: Orig. Ground Elev m:: PEM Ground Elev m:: Primary Name:: Concession:: Municipality: Static Water Level:: Sec. Water Use::	Borehole 17 4790743 79.3 80
Details Stratum ID: Bottom Dept	th(m):	218437272 3.1			Top Depth(m): Stratum Desc:	0.0 FILL,SAND,SILT. BROWN,DENSE.
Stratum ID: Bottom Dept	th(m):	218437273 4.3			Top Depth(m): Stratum Desc:	3.1 MUCK,ORGANIC. LOOSE, WATER STABLE AT 259.6 FEET.
Stratum ID: Bottom Dept	th(m):	218437274 6.2			Top Depth(m): Stratum Desc:	4.3 CLAY,SILT. GREEN,STIFF,LAYERED, AGE QUATERNARY.
Stratum ID: Bottom Dept	th(m):	218437275 9.5			Top Depth(m): Stratum Desc:	6.2 CLAY,TILL,SILT, GRAVEL. BROWN,STIFF,AGE QUATERNARY. 00000020001030100014001000205030
46 Detail Licens	1 of 3		N/91.0	79.8	TENNIER ABSORBEN 1 MCKINSTRY ST. HAMILTON	IT PRODUCTS LTD.  PES ON L8L 6C2
Licence Type						
46	2 of 3		N/91.0	79.8	TENNIER ABSORBEN 1 MCKINSTRY ST. HAMILTON	IT PRODUCTS LTD.  PES ON L8L 6C2
Detail Licence Licence Type		V	endor			
46	3 of 3		N/91.0	79.8	TENNIER ABSORBEN 1 MCKINSTRY ST HAMILTON ON L8L 60	SCI

 Established:
 1971

 Plant Size (ft²):
 10000

 Employment:
 17

--Details--

Description: INDUSTRIAL SUPPLIES

SIC/NAICS Code: 5085

**Description:** INDUSTRIAL AND PERSONAL SERVICE PAPER

SIC/NAICS Code: 5113

Description: CHEMICALS AND ALLIED PRODUCTS, NOT ELSEWHERE CLASSIFIED

SIC/NAICS Code: 5169

Description: NONDURABLE GOODS, NOT ELSEWHERE CLASSIFIED

SIC/NAICS Code: 5199

47 1 of 1 WSW/91.8 80.4 WWIS

UTM Reliability::

*Well ID*: 7208538 *Lot*:

Construction Date::

Primary Water Use::

Sec. Water Use::

Final Well Status::

Specific Capacity::

Concession:

Concession Name:

Easting NAD83::

Northing NAD83::

Zone::

Municipality: HAMILTON CITY

County: WENTWORTH

**Bore Hole Information** 

-

**Bore Hole ID:** 1004585605

DP2BR: Code OB:

Code OB Description:

Open Hole:

Date Completed: 12-JUN-13

Remarks:

**Zone:** 17 **East 83:** 594025 **North 83:** 4790583 **UTMRC:** 5

UTMRC Description: margin of error : 100 m - 300 m

Location Method: wwr Org CS: UTM83

Elevation: Elevrc:

Elevrc Description: Location Source Date: Source Revision Comment: Improvement Location Source: Improvement Location Method:

Supplier Comment: Spatial Status:

<u>.-</u> \_\_

48 1 of 15 NW/95.8 79.8 1036328 Ontario Inc.

9 Hillyard St Hamilton ON L8L 6B2 CA

Order No: 20161213053

Certificate #: 4332-7QUJPK

DB Number of Direction/ Elevation Site Map Key Records Distance (m) (m)

2010 Application Year: Issue Date: 5/31/2010 Approval Type: Air

Status: Revoked and/or Replaced

Application Type: Client Name:: Client Address:: Client City::

Client Postal Code:: Project Description:: Contaminants:: **Emission Control::** 

2 of 15 48

NW/95.8 79.8

1036328 Ontario Inc.

9 Hillyard St

Hamilton ON L8L 6B2

CA

**EBR** 

**EBR** 

Order No: 20161213053

Certificate #: 0090-894NMX Application Year: 2010 9/10/2010 Issue Date: Approval Type: Air Status: Approved Application Type:

Client Name:: Client Address:: Client City:: Client Postal Code::

Project Description:: Contaminants:: **Emission Control::** 

> NW/95.8 79.8 1036328 Ontario Inc.

9 Hillvard Street Hamilton ON L8L 6B2

Company Name:

48

Year: 2008

3 of 15

Notice Date: 010-5407 EBR Registry No.: Ministry Ref. No.: 8350-7M2RP6 Instrument Proposal Notice Type:

Instrument Type: (EPA s. 9) - Approval for discharge into the natural environment other than water (i.e. Air)

December 09, 2008 Proposal Date:

9 Hillyard Street Hamilton, ON L8L 6B2 Location:

Proponent Address: 9 Hillyard Street Hamilton Ontario Canada L8L 6B2

48 4 of 15 NW/95.8 79.8 Amcan Castings Limited

9 Hillyard Street **HAMILTON ON L8L 6B2** 

Company Name:

2002 Year:

Notice Date:

EBR Registry No.: IA02E1554 Ministry Ref. No.:

Notice Type: Instrument

EPA s. 9 - Approval for discharge into the natural environment other than water (i.e. Air) Instrument Type:

Proposal Date: 12/6/02

9 Hillyard Street, Hamilton, Ontario HAMILTON Location:

Amcan Castings Limited9 Hillyard Street, P.O. Box 446, LCD #1, Hamilton, Ontario, L8L 7X3 Proponent Address:

48 5 of 15 NW/95.8 79.8 AMCAN CASTINGS, A DIVISION OF 9 HILLYARD STREET

HAMILTON ON L8L 6B2

**GEN** 

Order No: 20161213053

PO Box Num: Status: Country:

Generator #: ON2559901

**Approval Yrs::** 00,01,02,03,04,05,06

SIC Code: 325°

SIC Description: VEHICLE ENGINE IND.

--Details--

Waste Code: 121

Waste Description: ALKALINE WASTES - HEAVY METALS

Waste Code: 252

Waste Description: WASTE OILS & LUBRICANTS

Waste Description: EMULSIFIED OILS

Waste Code: 253

Waste Code: 211

Waste Description: AROMATIC SOLVENTS

Waste Code: 212

Waste Description: ALIPHATIC SOLVENTS

Waste Code: 213

Waste Description: PETROLEUM DISTILLATES

Waste Code: 251

Waste Description: OIL SKIMMINGS & SLUDGES

48 6 of 15 NW/95.8 79.8 AMCAN CASTINGS LTD.

GEN

9 HILLYARD STREET HAMILTON ON L8L 6B2

PO Box Num: Status: Country:

 Generator #:
 ON0620002

 Approval Yrs::
 98

**SIC Code:** 3251

SIC Description: VEHICLE ENGINE IND.

--Details--

Waste Code: 211

Waste Description: AROMATIC SOLVENTS

Waste Code: 212

Waste Description: ALIPHATIC SOLVENTS

Waste Code: 213

Waste Description: PETROLEUM DISTILLATES

Waste Code: 251

Waste Description: OIL SKIMMINGS & SLUDGES

Waste Code: 252

Waste Description: WASTE OILS & LUBRICANTS

Waste Code: 253

Waste Description: EMULSIFIED OILS

48 7 of 15 NW/95.8 79.8 TRITECH (SEE & USE ON2559901)
9 HILL YARD STREET
GEN

HAMILTON ON L8L 6B2

PO Box Num: Status:

Country: Generator #:

ON2450001

Approval Yrs:: 00 SIC Code: 3251

SIC Description: VEHICLE ENGINE IND.

--Details--

Waste Code: 211

Waste Description: AROMATIC SOLVENTS

Waste Code: 212

Waste Description: ALIPHATIC SOLVENTS

Waste Code: 213

Waste Description: PETROLEUM DISTILLATES

Waste Code: 251

Waste Description: OIL SKIMMINGS & SLUDGES

Waste Code: 252

Waste Description: WASTE OILS & LUBRICANTS

Waste Code: 253

Waste Description: EMULSIFIED OILS

48 8 of 15 NW/95.8 79.8 AMCAN (SEE & USE ON2450001)
9 HILLYARD STREET

**HAMILTON ON L8L 6B2** 

Order No: 20161213053

PO Box Num: Status: Country:

 Generator #:
 ON0620002

 Approval Yrs::
 99,00

 SIC Code:
 3251

SIC Description: VEHICLE ENGINE IND.

--Details--

Waste Code: 21

Waste Description: AROMATIC SOLVENTS

Waste Code: 212

Waste Description: ALIPHATIC SOLVENTS

Waste Code: 213

Waste Description: PETROLEUM DISTILLATES

Waste Code: 251

Waste Description: OIL SKIMMINGS & SLUDGES

Waste Code: 252

Waste Description: WASTE OILS & LUBRICANTS

Waste Code: 253

Waste Description: EMULSIFIED OILS

48 9 of 15 NW/95.8 79.8 TRITECH PRECISION INC.
9 HILLYARD STREET

PO Box Num: Status: Country:

 Generator #:
 ON2450001

 Approval Yrs::
 99

 SIC Code:
 3251

SIC Description: VEHICLE ENGINE IND.

--Details--

Waste Code: 211

Waste Description: AROMATIC SOLVENTS

Waste Code: 212

Waste Description: ALIPHATIC SOLVENTS

Waste Code: 213

Waste Description: PETROLEUM DISTILLATES

Waste Code: 251

Waste Description: OIL SKIMMINGS & SLUDGES

Waste Code: 252

Waste Description: WASTE OILS & LUBRICANTS

Waste Code: 253

Waste Description: EMULSIFIED OILS

48 10 of 15 NW/95.8 79.8 Baresa Kitchens SCT

9 Hillyard St Hamilton ON L8L 6B2

Order No: 20161213053

**HAMILTON ON L8L 6B2** 

Established: 01-AUG-84
Plant Size (ft²): 10000

Employment:

--Details--

**Description:** Wood Kitchen Cabinet and Counter Top Manufacturing

SIC/NAICS Code: 337110

**Description:** All Other Non-Metallic Mineral Product Manufacturing

SIC/NAICS Code: 327990

**Description:** Wood Kitchen Cabinet and Counter Top Manufacturing

SIC/NAICS Code: 337110

**Description:** Showcase, Partition, Shelving and Locker Manufacturing

SIC/NAICS Code: 337215

Map Key	Number of Records	Direction/ Distance (m)	Elevation (m)	Site	DB
48	11 of 15	NW/95.8	79.8	AMCAN CASTINGS LIMITED 9 HILLYARD ST HAMILTON ON L8L 6B2	SCT
Established:	;	1942			
Plant Size (ft		0			
Employment	t:	0			
Details Description: SIC/NAICS C		Non-Ferrous Die-C 331523	asting Foundries		
48	12 of 15	NW/95.8	79.8	Amcan Castings Limited - Corporate Office 9 Hillyard St Hamilton ON L8L 6B2	SCT
Established: Plant Size (fi Employment	t²):	1942			
<u>48</u>	13 of 15	NW/95.8	79.8	Amcan Castings 9 Hillyard St Hamilton ON L8L 6B2	SCT
Established: Plant Size (fi		1942			
Employment		600			
Details Description: SIC/NAICS C		Non-Ferrous Die-C	asting Foundries		
Description: SIC/NAICS C		Non-Ferrous Found 331529	dries (except Die-Ca	asting)	
Description: SIC/NAICS C		Metal Tank (Heavy 332420	Gauge) Manufactu	ring	
Description: SIC/NAICS C		All Other Miscelland 332999	eous Fabricated Me	etal Product Manufacturing	
48	14 of 15	NW/95.8	79.8	Amcan Castings 9 Hillyard St Hamilton ON L8L 6B2	SCT
Established: Plant Size (fi Employment	t²):	1942 150000			
Details Description: SIC/NAICS C		Non-Ferrous Die-C 331523	asting Foundries		
Description: SIC/NAICS C	Code:	Metal Tank (Heavy 332420	Gauge) Manufactu	ring	
Description: SIC/NAICS C		Machine Shops 332710			

Description: All Other Miscellaneous Fabricated Metal Product Manufacturing

SIC/NAICS Code: 332999

48 15 of 15 NW/95.8 79.8 Amcan Castings Limited

9 Hillyard St

Hamilton ON L8L 6B2

SPL

Order No: 20161213053

**Ref NO:** 7026-6ZAU5K

Contaminant Code: 28

Contaminant Name: ALUMINUM N.O.S.

Contaminant Quantity: 8000 L

Incident Cause:: Incident Dt: Incident Reason:: Incident Summary::

ident Summary:: Amcan: Molten Aluminum to ground

MOE Reported Dt:3/14/2007Environmental Impact::Not AnticipatedNature of Impact::Soil Contamination

Receiving Medium:: Land

SAC Action Class:

Sector Source Type: Metal Casting (MISA)

Site Municipality: Hamilton

49 1 of 1 WNW/97.4 79.8 Pierce Pacific CTEC Inc.

46 Munroe St Hamilton ON L8L 3V7

Established: Plant Size (ft²): Employment:

--Details--

**Description:** Material Handling Equipment Manufacturing

SIC/NAICS Code: 333920

50 1 of 1 WSW/99.9 79.8 WW/S

Well ID: 7217138 Lot:

Construction Date:: Concession:
Primary Water Use:: Concession Name:
Sec. Water Use:: Easting NAD83::
Final Well Status:: Northing NAD83::
Specific Capacity:: Zone::

 Specific Capacity::
 Zone::

 Municipality:
 HAMILTON CITY (BARTON)

 UTM Reliability::

County: WENTWORTH

Bore Hole Information

•

**Bore Hole ID:** 1004716811

DP2BR: Code OB:

Code OB Description:

Open Hole:

Date Completed: 22-JUL-13

Remarks:

**Zone:** 17 **East 83:** 594007 **North 83:** 4790600

DB Map Key Number of Direction/ Elevation Site Records Distance (m) (m) UTMRC: **UTMRC** Description: margin of error: 30 m - 100 m Location Method: wwr UTM83 Org CS: Elevation: Elevrc: Elevrc Description: Location Source Date: Source Revision Comment: Improvement Location Source: Improvement Location Method: **Supplier Comment:** Spatial Status: 1 of 1 79.8 51 NW/105.9 9 Hillyard St **EHS** Hamilton ON L8L6B2 Postal Code: L8L6B2 Hamilton City: Address2: Address1: 9 Hillyard St Provstate: ON 20160111003 Order No.: Addit. Info Ordered:: Title Searches; City Directory; Aerial Photos Report Date: 11-JAN-16 Standard Express Report Report Type: Search Radius (km): .25 1 of 7 WNW/109.4 79.8 400 Wentworth Inc. c/o Marel Real Estate **52 GEN** 44 Munroe Hamilton ON L8L 3V7 PO Box Num: Status: Country: Generator #: ON2226171 03,04 Approval Yrs:: SIC Code: SIC Description: 52 2 of 7 WNW/109.4 79.8 LEC STEEL & WIRE INC. 24-930 **GEN** 44 MUNROE STREET, UNIT 9 **HAMILTON ON L8L 3V7** PO Box Num: Status: Country: Generator #: ON1564800 92,93,94,95,96,97,98 Approval Yrs:: SIC Code: 3059 OTHER WIRE PROD. SIC Description:

Order No: 20161213053

**EMULSIFIED OILS** 

253

--Details--Waste Code:

Waste Description:

Map Key	Number of Records	Direction/ Distance (m)	Elevation (m)	Site	DB
<u>52</u>	3 of 7	WNW/109.4	79.8	LEC STEEL & WIRE INC. 44 MUNROE STREET, UNIT 9 HAMILTON ON L8L 3V7	GEN
PO Box Nun	n:				
Status:					
Country: Generator #:	:	ON1564800			
Approval Yr		99,00,01			
SIC Code: SIC Descript	tion:	3059 OTHER WIRE PRO	חח		
SIC Descript	iion.	OTTIER WINE THE	<i>.</i>		
Details					
Waste Code		253 EMULSIFIED OILS			
Waste Desci	приоп:	EMOLSIFIED OILS			
<u>52</u>	4 of 7	WNW/109.4	79.8	IMCO Industrial & Marine Coatings Ltd. 44 Munroe St Hamilton ON L8L 3V7	SCT
Established:	:	1982			
Plant Size (f		10000			
Employment	<i>t:</i>	2			
52	5 of 7	WNW/109.4	79.8	IMCO INDUSTRIAL & MARINE COATI 44 Munroe St Hamilton ON L8L 3V7	SCT
Established:	•	1982			
Plant Size (fi Employment	t²):	10000 2			
Details					
Description: SIC/NAICS C		Asphalt Shingle and 324122	d Coating Material	Manufacturing	
December		Daint and Castina I	A - m . of - a to . min - n		
Description: SIC/NAICS C		Paint and Coating I 325510	vianuracturing		
Description:		Adhesive Manufact	urina		
SIC/NAICS C		325520	aring		
Description: SIC/NAICS C		All Other Miscelland 325999	eous Chemical Pro	oduct Manufacturing	
<u>52</u>	6 of 7	WNW/109.4	79.8	RAYBO CUTTING INC. 44 MUNROE ST HAMILTON ON L8L 3V7	SCT
Established:	:	1986			
Plant Size (fi	t²):	0			
Employment	t:	25			
Details					
Description:		FABRICATED PLA	TE WORK (BOILE	R SHOPS)	
SIC/NAICS C	.oae:	3443			

Map Key	Number of Records	Direction/ Distance (m)	Elevation (m)	Site	DB
<u>52</u>	7 of 7	WNW/109.4	79.8	JMC & B Technologies Inc. 44 Munroe St Hamilton ON L8L 3V7	SCT
Established: Plant Size (fi Employment	t²):	2001 10000 10			
Details Description: SIC/NAICS C		Asphalt Shingle and 324122	d Coating Material	Manufacturing	
Description: SIC/NAICS C		Paint and Coating I 325510	Manufacturing		
Description: SIC/NAICS C		All Other Miscelland 325999	eous Chemical Pro	oduct Manufacturing	
Description: SIC/NAICS C		Adhesive Manufact 325520	ruring		
53	1 of 1	NW/110.9	79.8	9 and 10 Hillyard St. Hamilton ON	EHS
Postal Code City: Address2: Address1: Provstate: Order No.: Addit. Info C Report Date. Report Type Search Radi	Ordered:: : ::	20030703008 Fire Insur. Maps an 7/7/03 Complete Report 0.30	nd/or Site Plans and	d/or Inspection Reports	
<u>54</u>	1 of 26	NW/111.7	79.8	Amcan Castings Limited 10 Hillyard Street Hamilton ON	CA
Certificate # Application Issue Date: Approval Ty Status: Application Client Name Client Addre Client City:: Client Posta Project Desc Contaminan Emission Co	Year:  pe: Type: :: ess:: I Code:: cription:: ts::	9412-5RPGNF 2003 10/5/2003 Air Amended			
<u>54</u>	2 of 26	NW/111.7	79.8	10 Hillyard Street Hamilton ON	CA
Certificate #		9156-54QLA2 01			

Application Year: 01
Issue Date: 12/4/01

Approval Type:Industrial airStatus:ApprovedApplication Type:Amended CofA

Client Name:: Amcan Castings Limited
Client Address:: 10 Hillyard Street

Client City:: Hamilton
Client Postal Code:: L8L 7X3

Project Description:: Amcan Castings Limited seeks approval for the addition of two cooling towers to the existing Certificate of Approval

8-2074-99-206. The cooling water from the current die cast process is to be fed to the cooling towers, where it will be cooled and then returned back to the die cast process. The company would like to add another general exhaust fan to the facility. The facility's existing air make-up unit will make up the air that is to be removed by this exhaust

fan. The applicant would also like to remove the aluminum melting/holding furnace from the site.

Contaminants:: Emission Control::

54 3 of 26 NW/111.7 79.8 Amcan Castings Limited

10 Hillyard Street HAMILTON ON L8L 7X3 **EBR** 

**EBR** 

Order No: 20161213053

Company Name:

**Year:** 2001

Notice Date: EBR Registry No.:

Ministry Ref. No.:
Notice Type: Instrument

Instrument Type: EPA s. 9 - Approval for discharge into the natural environment other than water (i.e. Air)

Proposal Date: 1/18/01

Location: 10 Hillyard Street, Hamilton, Ontario, L8L 7X3HAMILTON

IA01E0084

Proponent Address: Amcan Castings Limited Hillyard Street, P.O. Box 446, LCD #1, Hamilton, Ontario, L8L 7X3

54 4 of 26 NW/111.7 79.8 Amcan Castings Limited

10 Hillyard Street City of Hamilton ON

Company Name:

**Year:** 1999

Notice Date: EBR Registry No.: IA9E0461

EBR Registry No.: IA9E Ministry Ref. No.:

Notice Type: Instrument

Instrument Type: EPA s. 9 - Approval for discharge into the natural environment other than water (i.e. Air)

Proposal Date: 4/13/99

**Location:** City of Hamilton

Proponent Address: Amcan Castings LimitedP.O. Box 446, LCD #1, Hamilton, Ontario, L8L 7X3

 54
 5 of 26
 NW/111.7
 79.8
 Amcan Castings Limited

 10 Hillvard Street
 EBR

Hamilton ON L8L 7X3

Company Name:

Year: 2002 Notice Date:

EBR Registry No.:IA02E1545Ministry Ref. No.:7329-5GHJPLNotice Type:Instrument Decision

Instrument Type: Approval for discharge into the natural environment other than water (i.e. Air) - EPA s. 9

Proposal Date: 12/5/02

**Location:** 10 Hillyard Street Hamilton Ontario L8L 7X3

Proponent Address: 9 Hillyard Street, P.O. Box 446, LCD #1 Hamilton Ontario L8L 7X3

Site DB Map Key Number of Direction/ Elevation Records Distance (m) 6 of 26 NW/111.7 79.8 54 AMCAN CASTINGS, A DIV. OF **GEN** 10 HILLYARD STREET HAMILTON ON

PO Box Num: Status: Country:

Generator #: ON2559905

**Approval Yrs::** 01,02,03,04,05,06,07,08

SIC Code: 296

SIC Description: ALUMINUM ROLL., ETC.

--Details--

Waste Code: 331

Waste Description: WASTE COMPRESSED GASES

Waste Code: 112

Waste Description: ACID WASTE - HEAVY METALS

Waste Code: 148

Waste Description: INORGANIC LABORATORY CHEMICALS

Waste Code: 146

Waste Description: OTHER SPECIFIED INORGANICS

Waste Code: 211

Waste Description: AROMATIC SOLVENTS

Waste Code: 212

Waste Description: ALIPHATIC SOLVENTS

Waste Code: 213

Waste Description: PETROLEUM DISTILLATES

Waste Code: 242

Waste Description: HALOGENATED PESTICIDES

Waste Code: 251

Waste Description: OIL SKIMMINGS & SLUDGES

Waste Code: 252

Waste Description: WASTE OILS & LUBRICANTS

Waste Code: 253

Waste Description: EMULSIFIED OILS

Waste Code: 121

Waste Description: ALKALINE WASTES - HEAVY METALS

Waste Code: 131

Waste Description: NEUTRALIZED WASTES - HEAVY METALS

Waste Code: 145

Waste Description: PAINT/PIGMENT/COATING RESIDUES

Waste Code: 263

Waste Description: ORGANIC LABORATORY CHEMICALS

 54
 7 of 26
 NW/111.7
 79.8
 AMCAN CASTINGS , A DIV. OF 10 HILLYARD STREET HAMILTON ON L8L 6B1
 GEN

Direction/ Number of Elevation Site DB Map Key Distance (m) (m)

Records

PO Box Num:

Country: Generator #:

Status:

ON0620000

Approval Yrs:: 00

2961 SIC Code:

SIC Description: ALUMINUM ROLL., ETC.

--Details--

Waste Code:

**NEUTRALIZED WASTES - HEAVY METALS** Waste Description:

Waste Code: 211

Waste Description: AROMATIC SOLVENTS

Waste Code: 212

Waste Description: ALIPHATIC SOLVENTS

Waste Code: 213

Waste Description: PETROLEUM DISTILLATES

Waste Code: 251

Waste Description: **OIL SKIMMINGS & SLUDGES** 

Waste Code:

WASTE OILS & LUBRICANTS Waste Description:

Waste Code: 253

Waste Description: **EMULSIFIED OILS** 

NW/111.7 79.8 AMCAN CA(SEE & USE ON2559905) 54 8 of 26

10 HILLYARD STREET **HAMILTON ON L8L 6B1**  **GEN** 

Order No: 20161213053

PO Box Num:

Status:

Country: Generator #: ON0620000

Approval Yrs:: 01 2961 SIC Code:

SIC Description: ALUMINUM ROLL., ETC.

--Details--

Waste Code: 131

**NEUTRALIZED WASTES - HEAVY METALS** Waste Description:

211 Waste Code:

AROMATIC SOLVENTS Waste Description:

Waste Code:

ALIPHATIC SOLVENTS Waste Description:

Waste Code: 213

Waste Description: PETROLEUM DISTILLATES

Waste Code:

**OIL SKIMMINGS & SLUDGES** Waste Description:

Waste Code:

WASTE OILS & LUBRICANTS Waste Description:

Waste Code: 253

Number of Direction/ Elevation Site DB Map Key Records Distance (m) (m)

**EMULSIFIED OILS** Waste Description:

54 9 of 26 NW/111.7 79.8 AMCAN CASTINGS LTD.

P.O. BOX 446, STATION "B" 10 HILLYARD

**GEN** 

Order No: 20161213053

STREET

**HAMILTON ON L8L 7X3** 

PO Box Num: Status: Country:

Generator #: ON0620000 86,87,88,89,90 Approval Yrs::

SIC Code: 2961

ALUMINUM ROLL., ETC. SIC Description:

--Details--

Waste Code: 211

AROMATIC SOLVENTS Waste Description:

Waste Code:

Waste Description: ALIPHATIC SOLVENTS

Waste Code: 213

PETROLEUM DISTILLATES Waste Description:

Waste Code:

Waste Description: WASTE OILS & LUBRICANTS

Waste Code: 253

Waste Description: **EMULSIFIED OILS** 

10 of 26 NW/111.7 79.8 AMCAN CASTINGS LTD. 03-160 54 **GEN** 

10 HILLYARD STREET **HAMILTON ON L8L 7X3** 

PO Box Num: Status:

Country: Generator #:

ON0620000 Approval Yrs:: 92,93,96 2961 SIC Code:

SIC Description: ALUMINUM ROLL., ETC.

--Details--

Waste Code: 131

**NEUTRALIZED WASTES - HEAVY METALS** Waste Description:

Waste Code: 211

AROMATIC SOLVENTS Waste Description:

Waste Code: 212

ALIPHATIC SOLVENTS Waste Description:

Waste Code: 213

Waste Description: PETROLEUM DISTILLATES

243 Waste Code: PCB'S Waste Description:

Waste Code: 252

Waste Description: WASTE OILS & LUBRICANTS

Waste Code: 253

Waste Description: EMULSIFIED OILS

54 11 of 26 NW/111.7 79.8 AMCAN CASTINGS LTD. 03-160 GEN P.O. BOX 446, STATION "B" 10 HILLYARD

STREET

**HAMILTON ON L8L 7X3** 

PO Box Num: Status:

 Country:
 Generator #:
 ON0620000

 Approval Yrs::
 94,95

 SIC Code:
 2961

SIC Description: ALUMINUM ROLL., ETC.

--Details--

Waste Code: 211

Waste Description: AROMATIC SOLVENTS

Waste Code: 212

Waste Description: ALIPHATIC SOLVENTS

Waste Code: 213

Waste Description: PETROLEUM DISTILLATES

Waste Code: 243
Waste Description: PCB'S

Waste Code: 252

Waste Description: WASTE OILS & LUBRICANTS

Waste Code: 253

Waste Description: EMULSIFIED OILS

54 12 of 26 NW/111.7 79.8 AMCAN CASTINGS LTD
GEN

10 HILLYARD STREET HAMILTON ON L8L 7X3

Order No: 20161213053

PO Box Num:

Status: Country:

 Generator #:
 ON0620000

 Approval Yrs::
 97

 SIC Code:
 2961

SIC Description: ALUMINUM ROLL., ETC.

--Details--

Waste Code: 13

Waste Description: NEUTRALIZED WASTES - HEAVY METALS

Waste Code: 211

Waste Description: AROMATIC SOLVENTS

Waste Code: 212

Waste Description: ALIPHATIC SOLVENTS

Waste Code: 213

Waste Description: PETROLEUM DISTILLATES

Waste Code: 243
Waste Description: PCB'S

Waste Code: 252

Waste Description: WASTE OILS & LUBRICANTS

Waste Code: 253

Waste Description: EMULSIFIED OILS

 54
 13 of 26
 NW/111.7
 79.8
 AMCAN CASTINGS LIMITED

 10 HILLYARD STREET
 GEN

HAMILTON ON L8L 7X3

PO Box Num: Status:

Country:

 Generator #:
 ON0620000

 Approval Yrs::
 98,99

 SIC Code:
 2961

SIC Description: ALUMINUM ROLL., ETC.

--Details--

Waste Code: 131

Waste Description: NEUTRALIZED WASTES - HEAVY METALS

Waste Code: 211

Waste Description: AROMATIC SOLVENTS

Waste Code: 212

Waste Description: ALIPHATIC SOLVENTS

Waste Code: 213

Waste Description: PETROLEUM DISTILLATES

Waste Code: 243
Waste Description: PCB'S

Waste Code: 251

Waste Description: OIL SKIMMINGS & SLUDGES

Waste Code: 252

Waste Description: WASTE OILS & LUBRICANTS

Waste Code: 253

Waste Description: EMULSIFIED OILS

 54
 14 of 26
 NW/111.7
 79.8
 AMCAN CASTINGS LTD
 GEN

 10 HILLYARD STREET
 10 HILLYARD STREE

**HAMILTON ON L8L 6B1** 

Order No: 20161213053

PO Box Num: Status:

Country:

 Generator #:
 ON6313923

 Approval Yrs::
 07,08

**SIC Code:** 331317 332999

SIC Description: Aluminum Rolling Drawing Extruding and Alloying, All Other Miscellaneous Fabricated Metal Product

Manufacturing

--Details--

Waste Code: 252

Map Key	Number of Records	Direction/ Distance (m)	Elevation (m)	Site	DB
Waste Descr	iption:	WASTE OILS & LU	BRICANTS		
<u>54</u>	15 of 26	NW/111.7	79.8	AMCAN CASTINGS LIMITED PO BOX 446. LCD #1 10 HILLYARD SI HAMILTON ON L8L 7X3	NPCB
Company Co Industry: Site Status: Transaction Inspection D	Date:	O005001 OTHER NO MORE PCB'S (	ON THIS SITE		
<u>54</u>	16 of 26	NW/111.7	79.8	AMCAN CASTINGS LIMITED P.O. BOX 446 10 HILLYARDST HAMILTON ON L8L 7X3	NPCB
Company Co Industry: Site Status: Transaction Inspection D	Date:	F0328 UNDEFINED			
<u>54</u>	17 of 26	NW/111.7	79.8	AMCAN CASTINGS LIMITED 10 HILLYARD ST HAMILTON ON L8L 7X3	NPCE
Company Co Industry: Site Status: Transaction Inspection D	Date:	F0339 1/29/1996			
Details Label: Serial No.: PCB Type/Co Location: Item/State: No. of Items: Manufacture Status: Contents:	ode:	Askarel Stored for Disposal 0.00 KG			
Label: Serial No.: PCB Type/Co Location: Item/State: No. of Items: Manufacture Status: Contents:	;	Askarel Stored for Disposal 19.00 KG			
Label: Serial No.: PCB Type/Co Location: Item/State: No. of Items:	;	Unknown concentra	ation		

Manufacturer:

DB Number of Direction/ Elevation Site Map Key Records Distance (m) (m) Stored for Disposal Status: Contents: 135.00 KG Label: Serial No.: Unknown concentration PCB Type/Code: Location: Item/State: No. of Items: Manufacturer: Stored for Disposal Status: Contents: 202.00 KG Label: Serial No.: PCB Type/Code: Askarel Location: Item/State: No. of Items: Manufacturer: Stored for Disposal Status: Contents: 3400.00 KG 18 of 26 NW/111.7 79.8 AMCAN CASTINGS LIMITED 54 **OPCB** 10 HILLYARD ST **HAMILTON ON L8L 7X3** Year: 1998 Site Number: 20191A029 Name Owner: Additional Site Information: --Details--1.00 Quantity: Address Site: Description: Number of Drums of Ballasts with High Level PCBs (>1000 ppm) Quantity: 200.00 Address Site: Calculated Weight (Kg) of Drums of Ballasts with High Level PCBs (>1000 ppm) Description: 8.00 Quantity: Address Site: Description: Number of Capacitors with High Level PCBs (>1000 ppm) 19 of 26 NW/111.7 79.8 **AMCAN CASTINGS LIMITED** 54 **OPCB** 10 HILLYARD ST P.O. BOX 446 **HAMILTON ON L8L 7X3** 1999 Year: Site Number: 20191A029 Name Owner: Additional Site Information: 79.8 AMCAN CASTINGS LIMITED 54 20 of 26 NW/111.7 **OPCB** 10 HILLYARD ST **HAMILTON ON L8L 7X3** Year: 1995 Site Number: 20191A029

Number of Direction/ Elevation Site DB Map Key Records Distance (m) (m)

Name Owner:

Additional Site Information:

--Details--

Quantity: 1.00

Address Site:

Description: Number of Drums of Ballasts with High Level PCBs (>1000 ppm)

Quantity: Address Site: 200.00

Description:

Weight of Drums of Ballasts with High Level PCBs (>1000 ppm) kg

Quantity:

Address Site:

8.00

Description:

Number of Capacitors with High Level PCBs (>1000 ppm)

54

21 of 26

NW/111.7

79.8

AMCAN CASTINGS LIMITED 10 HILLYARD ST P.O. BOX 446

**OPCB** 

SCT

SCT

Order No: 20161213053

**HAMILTON ON L8L 7X3** 

Year: 2000 20191A029 Site Number:

Name Owner:

54

Additional Site Information:

22 of 26

NW/111.7

01-NOV-01

79.8

Scrapmen 10 Hill Yard

Hamilton ON L8L 4C8

Established:

Plant Size (ft2): Employment:

--Details--

Description: Wholesale Trade Agents and Brokers

SIC/NAICS Code: 419120

Description: Recyclable Metal Wholesaler-Distributors

1942

SIC/NAICS Code: 418110

23 of 26 54

NW/111.7

79.8

AMCAN CASTINGS LIMITED 10 HILLYARD ST

**HAMILTON ON L8L 6B1** 

Plant Size (ft2): 0 200 Employment:

--Details--

Established:

Description: **ALUMINUM DIE-CASTINGS** 

SIC/NAICS Code: 3363

Description: **ALUMINUM FOUNDRIES** 

SIC/NAICS Code: 3365

Description: Non-Ferrous Die-Casting Foundries

SIC/NAICS Code: 331523 Map Key Number of Direction/ Elevation Site DB

Records Distance (m) (m)

**Description:** Non-Ferrous Foundries (except Die-Casting)

SIC/NAICS Code: 331529

**Description:** Metal Tank (Heavy Gauge) Manufacturing

SIC/NAICS Code: 332420

**Description:** All Other Miscellaneous Fabricated Metal Product Manufacturing

SIC/NAICS Code: 332999

54 24 of 26 NW/111.7 79.8 10 Hillyard st. AMCAN <UNOFFICIAL> Hamilton ON

Ref NO: 7748-6VKQYP

**Contaminant Code:** 99 **Contaminant Name:** Sewage

Contaminant Quantity: Not Specified Not Specified

Incident Cause:: Other Discharges
Incident Dt: 11/15/2006

Incident Reason::Unknown - Reason not determinedIncident Summary::Hamilton: sewage sludge to road

MOE Reported Dt: 11/15/2006
Environmental Impact:: Possible

Nature of Impact:: Human Health/Safety; Other Impact(s)

Receiving Medium:: Land

SAC Action Class:

Sector Source Type: Other Site Municipality: Hamilton

54 25 of 26 NW/111.7 79.8 AMCAN CASTINGS

10 HILLARD ST. HAMILTON PLANT.

SPL

SPL

SPL

Order No: 20161213053

10 HILLARD ST. HAMILTON CITY ON

**Ref NO:** 150432

Contaminant Code: Contaminant Name: Contaminant Quantity:

Incident Cause:: OTHER CONTAINER LEAK

Incident Dt: 12/17/1997
Incident Reason:: UNKNOWN

Incident Summary:: AMCAN CASTINGS - 20L NITRIC ACID TO GROUND/ CATCH BASIN. WORKS.

MOE Reported Dt: 12/17/1997
Environmental Impact:: POSSIBLE

Nature of Impact:: Multi Media Pollution Receiving Medium:: LAND / WATER

SAC Action Class: Sector Source Type:

Site Municipality: 16101

54 26 of 26 NW/111.7 79.8 AMCAN CASTINGS

10 HILLYARD ST HAMILTON PLANT.

10 HILLARD ST. HAMILTON CITY ON

**Ref NO:** 226620

Contaminant Code: Contaminant Name: Contaminant Quantity:

Incident Cause:: PROCESS UPSET

*Incident Dt:* 5/29/2002

Incident Reason:: ERROR

Incident Summary:: AMCAN CASTINGS: 5 MINUTE EMISSION WITH BURNING RUBBER.

MOE Reported Dt: 5/29/2002
Environmental Impact:: POSSIBLE
Nature of Impact:: Air Pollution
Receiving Medium:: AIR

SAC Action Class: Sector Source Type:

Site Municipality: 16103

55 1 of 1 ENE/112.2 79.8 R.M. OF HAMILTON-WENTWORTH BIRCH AVE/BURLINGTON/BRANT STS

**HAMILTON CITY ON** 

Certificate #: 7-0574-97Application Year: 97
Issue Date: 7/4/1997
Approval Type: Municipal water
Status: Approved
Application Type:

Client Name:: Client Address:: Client City:: Client Postal Code:: Project Description:: Contaminants:: Emission Control::

56 1 of 1 SW/117.9 80.8
ON BORE

Borehole ID: 622446 Type: Borehole

Use: Geotechnical/Geological Investigation Status::

Drill Method:: Power auger UTM Zone:: 17
Easting:: 594064 Northing:: 4790523
Location Accuracy:: 0rig. Ground Elev m:: 81.4

Location Accuracy::Orig. Ground Elev m::81.4Elev. Reliability Note::DEM Ground Elev m::80.6Total Depth m::6.6Primary Name::

Township:: Concession::
Lot:: Municipality:

 Completion Date::
 JUN-1967
 Static Water Level::
 -999.9

 Primary Water Use::
 Not Used
 Sec. Water Use::

--Details--

 Stratum ID:
 218425622
 Top Depth(m):
 0.0

 Bottom Depth(m):
 0.9
 Stratum Desc:
 FILL,GRAVEL,CINDERS,SAND. MAN

MADE,LOOSE,MIXED, AGE POST-GLACIAL.

**Stratum ID:** 218425623 **Top Depth(m):** 0.9

Bottom Depth(m): 1.4 Stratum Desc: TILL,CLAY. BROWN,GLACIAL,UNIFORM,

AGE GLACIAL.

**Stratum ID:** 218425624 **Top Depth(m):** 1.4

Bottom Depth(m): 6.6 Stratum Desc: TILL,SILT,CLAY.

BROWN,GLACIAL,DENSE,UNIFORM, AGE GLACIAL. 032 020 00000004000

GLACIAL. 032 020 00000004000

 57
 1 of 7
 NNE/122.7
 79.8
 F BASS 16 McKINSTRY STREET
 GEN

**HAMILTON ON L8L 6C1** 

PO Box Num: Status: Country:

 Generator #:
 ON7104983

 Approval Yrs::
 2012

 SIC Code:
 321999

SIC Description: All Other Miscellaneous Wood Product Manufacturing

--Details--

Waste Code: 251

Waste Description: OIL SKIMMINGS & SLUDGES

Waste Code: 213

Waste Description: PETROLEUM DISTILLATES

57 2 of 7 NNE/122.7 79.8 F BASS

16 McKINSTRY STREET HAMILTON ON L8L 6C1 **GEN** 

Order No: 20161213053

PO Box Num: Status:

 Country:

 Generator #:
 ON7104983

 Approval Yrs::
 2011

 SIC Code:
 339990

SIC Description:

--Details--

Waste Code: 25°

Waste Description: OIL SKIMMINGS & SLUDGES

Waste Code: 213

Waste Description: PETROLEUM DISTILLATES

57 3 of 7 NNE/122.7 79.8 646667 Ontario Limited

GEN

16 McKinstry Street

Hamilton ON L8L 6C1

PO Box Num: Status:

 Country:
 Generator #:
 ON2076791

 Approval Yrs::
 04

 SIC Code:
 321999

SIC Description: All Other Miscellaneous Wood Product Manufacturing

57 4 of 7 NNE/122.7 79.8 F BASS
46 Makington STREET GEN

16 McKINSTRY STREET

HAMILTON ON

PO Box Num: Status:

Country: Generator

Generator #: ON7104983
Approval Yrs:: As of May 2015

SIC Code: SIC Description:

### PO Box Num:	Map Key	Number of Records	Direction/ Distance (m)	Elevation (m)	Site	DB
16 McKINSTRY STREET	Waste Code			3		
Status: Country: Generator #: ONT104983	<u>57</u>	5 of 7	NNE/122.7	79.8	16 McKINSTRY STREET	GEN
Generator #: ON7104983   Approval Yrs:: 2009   SIC Code: 339990   SIC Description: All Other Miscellaneous Manufacturing		1:				
Details:- Waste Code: Waste Code: Waste Code: Waste Code: Waste Description:  Description:  213 PETROLEUM DISTILLATES PETROLEUM DISTILLATES  251 Waste Code: Waste Code: Waste Code: Waste Description: Description:  TUBETRONIX 16 MCKINSTRY ST HAMILTON ON L8L 6C1  Plant Size (ft*): Description: SIC/NAICS Code:  1988 Plant Size (ft*): Petails:- Description: SIC/NAICS Code:  1988 Plant Size (ft*): Petails:- Description: SIC/NAICS Code:  1988 Plant Size (ft*): Petails:- Description: SIC/NAICS Code:  10 1-AUG-76 Plant Size (ft*): 3000  Pescription: SIC/NAICS Code:  All Other Miscellaneous Manufacturing SIC/NAICS Code: 339990  Pescription: SIC/NAICS Code: All Other Miscellaneous Manufacturing SIC/NAICS Code: 339990  SE PBASS 16 McKINSTRY STREET  GE	Generator #: Approval Yrs		2009			
Waste Code:         213           Waste Description:         PETROLEUM DISTILLATES           Waste Code:         251           Waste Description:         OIL SKIMMINGS & SLUDGES           57         6 of 7         NNE/122.7         79.8         TUBETRONIX 16 MCKINSTRY ST 16 MCKINSTRY ST 14 MMILTON ON L8L 6C1         SC           Established:         1988 Plant Size (ft?):         1500         Employment:         4           —Details:-         Description:         RADIO & TELEVISION BROADCASTING EQUIPMENT         SC           57         7 of 7         NNE/122.7         79.8         F. Bass Inc. 16 McKinstry St Hamilton ON L8L 6C1           Established:         01-AUG-76 Plant Size (ft?):         3000           Employment:         All Other Miscellaneous Manufacturing SIC/NAICS Code:         339990           Description:         All Other Miscellaneous Manufacturing SIC/NAICS Code:         339990           58         1 of 2         NNE/123.5         79.8         F BASS 16 McKINSTRY STREET	SIC Descript	tion:	All Other Miscellane	ous Manufacturing		
### Description: OIL SKIMMINGS & SLUDGES    57    6  of 7	Waste Code.			ILLATES		
1988   1 of 2   NNE/123.5   79.8   F BASS   1 of 2   NNE/123.5   79.8   F BASS   1 of 2   NNE/123.5   79.8   F BASS   1 of McKINSTRY STREET   SCC.   SCC.				SLUDGES		
Plant Size (ft²): Employment:         1500           -Details Description: SIC/NAICS Code:         RADIO & TELEVISION BROADCASTING EQUIPMENT 3663           57         7 of 7           NNE/122.7         79.8           F. Bass Inc. 16 McKinstry St Hamilton ON L8L 6C1           Established: Plant Size (ft²): 3000           Employment:           -Details Description: SIC/NAICS Code: 339990           All Other Miscellaneous Manufacturing SIC/NAICS Code: 339990           58         1 of 2           NNE/123.5         79.8           F BASS 16 McKINSTRY STREET         GET	<u>57</u>	6 of 7	NNE/122.7	79.8	16 MCKINSTRY ST	SCT
Description: SIC/NAICS Code:  RADIO & TELEVISION BROADCASTING EQUIPMENT 3663  57 7 of 7  NNE/122.7 79.8 F. Bass Inc. 16 McKinstry St Hamilton ON L8L 6C1  Established: Plant Size (ft²): Employment:  Description: SIC/NAICS Code:  All Other Miscellaneous Manufacturing SIC/NAICS Code:  339990  All Other Miscellaneous Manufacturing SIC/NAICS Code:  339990  58 1 of 2  NNE/123.5 79.8 F BASS 16 McKINSTRY STREET	Plant Size (fi	t²):	1500			
Established: 01-AUG-76 Plant Size (ft²): 3000  Employment:  -Details Description: All Other Miscellaneous Manufacturing SIC/NAICS Code: 339990  Description: All Other Miscellaneous Manufacturing SIC/NAICS Code: 339990  58 1 of 2 NNE/123.5 79.8 F BASS 16 McKINSTRY STREET	Description:			ON BROADCASTIN	IG EQUIPMENT	
Plant Size (ft²): 3000 Details Description: All Other Miscellaneous Manufacturing SIC/NAICS Code: 339990  Description: All Other Miscellaneous Manufacturing SIC/NAICS Code: 339990  58 1 of 2 NNE/123.5 79.8 F BASS 16 McKINSTRY STREET	<u>57</u>	7 of 7	NNE/122.7	79.8	16 McKinstry St	SCT
Description: SIC/NAICS Code:  All Other Miscellaneous Manufacturing 339990  Description: SIC/NAICS Code:  All Other Miscellaneous Manufacturing 339990  58 1 of 2 NNE/123.5 79.8 F BASS 16 McKINSTRY STREET	Plant Size (fi	t²):				
SIC/NAICS Code:       339990         58       1 of 2         NNE/123.5       79.8         F BASS       16 McKINSTRY STREET    GE	Description:			ous Manufacturing		
16 McKINSTRY STREET				ous Manufacturing		
	<u>58</u>	1 of 2	NNE/123.5	79.8	16 McKINSTRY STREET	GEN

Registered Status: Country: Canada ON7104983 Generator #: As of Sep 2016 Approval Yrs::

SIC Code: SIC Description:

--Details--

Waste Code: 213 I

Waste Description: Petroleum distillates

58 2 of 2 NNE/123.5 79.8 F BASS

16 McKINSTRY STREET **HAMILTON ON** 

**GEN** 

Order No: 20161213053

PO Box Num: Status: Country:

ON7104983 Generator #: Approval Yrs:: 2013 SIC Code: 321999

ALL OTHER MISCELLANEOUS WOOD PRODUCT MANUFACTURING SIC Description:

--Details--

251 Waste Code:

Waste Description: OIL SKIMMINGS & SLUDGES

Waste Code: 213

PETROLEUM DISTILLATES Waste Description:

1 of 1 SSW/124.1 80.8 59 **WWIS** HAMILTON ON

Concession:

Zone::

Concession Name:

Easting NAD83::

Northing NAD83::

UTM Reliability::

Well ID: 7240881 Lot:

Construction Date::

Test Hole Primary Water Use:: Sec. Water Use:: Monitoring Final Well Status:: Test Hole

Specific Capacity::

Municipality: HAMILTON CITY (BARTON)

WENTWORTH County:

**Bore Hole Information** 

1005337624 Bore Hole ID:

DP2BR: Code OB:

Code OB Description:

Open Hole:

Date Completed: 13-FEB-15

Remarks:

Zone: East 83: 594102 North 83: 4790434

**UTMRC**:

**UTMRC** Description: margin of error: 30 m - 100 m

Location Method: wwr UTM83 Org CS:

Elevation: Elevrc:

Elevrc Description:

Location Source Date: Source Revision Comment: Improvement Location Source: Improvement Location Method:

Supplier Comment: Spatial Status:

Overburden and Bedrock Materials Interval

Formation ID: 1005601696

Layer:

**BROWN** General Color: Most Common Material: SILT Other Materials: CLAY **DENSE** Other Materials: Formation Top Depth: Formation End Depth: 25 ft Formation End Depth UOM:

1005601697 Formation ID:

Layer: General Color: RED Most Common Material: SHALE Other Materials: HARD

Other Materials:

Formation Top Depth: 25 Formation End Depth: 37 Formation End Depth UOM: ft

Annular Space/Abandonment

Sealing Record

Plug ID: 1005601705

Layer: 0 Plug From: Plug To: .5 Plug Depth UOM: ft

Plug ID: 1005601706

2 Layer: .5 Plug From: 26.5 Plug To: Plug Depth UOM: ft

Plug ID: 1005601707

3 Layer: Plug From: 26.5 37 Plug To: Plug Depth UOM: ft

Method of Construction & Well

Use

1005601704 **Method Construction ID:** D

**Method Construction Code:** 

Method Construction: Direct Push

Other Method Construction:

Pipe Information

1005601695 Pipe ID:

Casing Number:

Comment: Alt Name:

ON

UTM Reliability::

Construction Record - Casing

**Casing ID:** 1005601700

Layer:

Open Hole or Material:PLASTICDepth From:0Depth To:27Casing Diameter:2Casing Diameter UOM:inchCasing Depth UOM:ft

Construction Record - Screen

**--**

**Screen ID:** 1005601701

 Layer:
 1

 Slot:
 10

 Screen Top Depth:
 27

 Screen End Depth:
 37

 Screen Material:
 5

 Screen Depth UOM:
 ft

 Screen Diameter UOM:
 inch

 Screen Diameter:
 2.25

Hole Diameter

 Hole ID:
 1005601698

 Diameter:
 3.75

 Depth From:
 0

 Depth To:
 37

 Hole Depth UOM:
 ft

 Hole Diameter UOM:
 inch

 - - 

60 1 of 1 SSW/127.5 80.7

7256319 **Lot**:

Construction Date::

Primary Water Use::

Sec. Water Use::

Final Well Status::

Specific Capacity::

Concession:

Concession Name:

Easting NAD83::

Northing NAD83::

Zone::

Municipality: HAMILTON CITY (BARTON)

County: WENTWORTH

Bore Hole Information

•

**Bore Hole ID:** 1005870850

DP2BR: Code OB:

Well ID:

Code OB Description:

Open Hole:

Date Completed: 05-JUN-14

Remarks:

Zone: 17
East 83: 594133
North 83: 4790405
UTMRC: 4

UTMRC Description: margin of error : 30 m - 100 m

Location Method: wwr Org CS: UTM83

Elevation: Elevrc:

173

**WWIS** 

DB Number of Direction/ Elevation Site Map Key Records Distance (m) (m)

Elevrc Description: Location Source Date: Source Revision Comment: Improvement Location Source: Improvement Location Method:

Supplier Comment: Spatial Status:

61 1 of 3 W/128.4 79.8 Nicayne Metal Processing Ltd. **GEN** 404 Wwntworth St. N.

Hamilton ON L8L 5W3

PO Box Num: Status:

Country:

ON7341123 Generator #: Approval Yrs:: 2010 SIC Code: 332999

SIC Description: All Other Miscellaneous Fabricated Metal Product Manufacturing

--Details--

145 Waste Code:

PAINT/PIGMENT/COATING RESIDUES Waste Description:

Waste Code:

WASTE OILS & LUBRICANTS Waste Description:

79.8 61 2 of 3 W/128.4 Nicayne Metal Processing Ltd. **GEN** 404 Wentworth St. N.

Hamilton ON

PO Box Num:

Status: Country:

ON7341123 Generator #: Approval Yrs:: 2013 332999 SIC Code:

SIC Description: ALL OTHER MISCELLANEOUS FABRICATED METAL PRODUCT MANUFACTURING

--Details--

Waste Code: 252

Waste Description: WASTE OILS & LUBRICANTS

Waste Code:

PAINT/PIGMENT/COATING RESIDUES Waste Description:

3 of 3 W/128.4 79.8 Nicayne Metal Processing Ltd. 61

404 Wentworth St N Hamilton ON L8L 5W3 SCT

Order No: 20161213053

01-AUG-99 Established:

Employment:

Plant Size (ft2): 27000

--Details--

Cold-Rolled Steel Shape Manufacturing Description:

SIC/NAICS Code:

Map Key	Number of Records	Direction/ Distance (m)	Elevation (m)	Site	DB
Description: SIC/NAICS (		All Other Miscelland 332999	eous Fabricated M	etal Product Manufacturing	
62	1 of 13	NW/140.9	79.8	AMCAN CASTINGS LIMITED	NPRI
				Hamilton ON	
Longitude: NPRI #: Year: Latitude:		-79.8414 0000002496 1993 43.265			
Details					
Units: Air:		tonnes 0			
Water:		0			
Substances Land:	Released:	0			
<u>62</u>	2 of 13	NW/140.9	79.8	AMCAN CASTINGS LIMITED 10 HILLYARD STREET HAMILTON ON L8L 6B1	NPRI
Longitude:		-79.8414			
NPRI #: Year:		0000002496 1994			
Latitude:		43.265			
Details Units: Air: Water:		tonnes			
Substances Land:	Released:	Copper (and its con	npounds)		
<u>62</u>	3 of 13	NW/140.9	79.8	AMCAN CASTINGS LIMITED 10 HILLYARD STREET HAMILTON ON L8L 6B1	NPRI
Longitude:		-79.8414			
NPRI #:		0000002496 1998			
Year: Latitude:		43.265			
Details					
Units: Air:		tonnes			
Water: Substances Land:	Released:	Copper (and its con 17.7	npounds)		
62	4 of 13	NW/140.9	79.8	AMCAN CASTINGS 10 HILLYARD Street HAMILTON ON L8L6B1	NPRI

Map Key Number of Direction/ Elevation Site DB Records Distance (m) (m)

 Longitude:
 -79.8414

 NPRI #:
 0000002496

 Year:
 2006

 Latitude:
 43.265

--Details--

Units: tonnes Air: 0

Water:

Substances Released: Copper (and its compounds)

Land:

Units: kg Air: .858

Water:

Substances Released: Lead (and its compounds)

Land:

Units: tonnes .022

Water:

Substances Released: Manganese (and its compounds)

Land:

Units: tonnes Air: .004

Water:

Substances Released: Nickel (and its compounds)

Land:

Units: tonnes Air: .009

Water:

Substances Released: Zinc (and its compounds)

Land:

Units: tonnes Air: 2.7

Water:

Substances Released: PM10 - Particulate Matter <= 10 Microns

Land:

Units: tonnes Air: 2.6

Water:

Substances Released: PM2.5 - Particulate Matter <= 2.5 Microns

Land:

62 5 of 13 NW/140.9 79.8 AMCAN CASTINGS

10 HILLYARD Street HAMILTON ON L8L6B1

 Longitude:
 -79.8414

 NPRI #:
 0000002496

 Year:
 2005

 Latitude:
 43.265

--Details--

Units: tonnes Air: 73.83

Water:

Substances Released: Carbon monoxide

DB Map Key Number of Direction/ Elevation Site Records Distance (m) (m)

Land:

Units: tonnes

Air: Water:

Copper (and its compounds) Substances Released:

Land:

Units: kg 1.39 Air:

Water:

Substances Released:

Lead (and its compounds)

Land:

Units: tonnes

Air: Water:

Substances Released: Manganese (and its compounds)

Land:

Units: tonnes

Air: Water:

Substances Released: Nickel (and its compounds)

Land:

Units: tonnes

Air: Water:

Substances Released:

Zinc (and its compounds)

Land:

Units: tonnes 5.493 Air:

Water:

Substances Released: PM10 - Particulate Matter <= 10 Microns

Land:

Units: tonnes Air: 5.493

Water:

PM2.5 - Particulate Matter <= 2.5 Microns Substances Released:

Land:

Units: tonnes 10.095 Air:

Water:

Substances Released: Volatile Organic Compounds (VOCs)

Land:

NW/140.9 79.8 AMCAN CASTINGS LIMITED 62 6 of 13 **NPRI** 10 HILLYARD Street

**HAMILTON ON L8L6B1** 

Longitude: -79.8414 NPRI #: 0000002496 Year: 2003 Latitude: 43.265

--Details--

Units: tonnes Air: 47.29

Water:

Map Key Number of Direction/ Elevation Site DB Records Distance (m) (m)

Substances Released:

Carbon monoxide

Land:

Units: tonnes

Air: Water:

Substances Released: Copper (and its compounds)

Land:

Units: kg Air: 1.2

Water:

Substances Released: Lead (and its compounds)

Land:

Units: tonnes

Air: Water:

Substances Released:

Manganese (and its compounds)

Land:

Units: tonnes

Air: Water:

Substances Released: Nickel (and its compounds)

Land:

Units: tonnes

Air: Water:

Substances Released: Zinc (and its compounds)

Land:

Units: tonnes Air: 5.168

Water:

**Substances Released:** PM10 - Particulate Matter <= 10 Microns

Land:

Units: tonnes Air: 5.168

Water:

Substances Released: PM2.5 - Particulate Matter <= 2.5 Microns

Land:

Units: tonnes Air: 23.964

Water:

Substances Released: Volatile Organic Compounds (VOCs)

-79.8414

Land:

62 7 of 13 NW/140.9 79.8 AMCAN CASTINGS LIMITED

10 HILLYARD STREET HAMILTON ON L8L 6B1

 NPRI #:
 0000002496

 Year:
 1999

 Latitude:
 43.265

--Details--

Longitude:

Units: tonnes

Air:

**NPRI** 

DB Map Key Number of Direction/ Elevation Site Records Distance (m)

Water:

Substances Released: Copper (and its compounds)

Land:

Units: tonnes

Air: Water:

Lead (and its compounds) Substances Released:

Land:

Units: tonnes

Air: Water:

Substances Released: Manganese (and its compounds)

Land:

Units: tonnes

Air: Water:

Substances Released: Nickel (and its compounds)

Land:

Units: tonnes

Air: Water:

Substances Released:

Zinc (and its compounds)

Land:

AMCAN CASTINGS LIMITED 8 of 13 NW/140.9 79.8 62 **NPRI** 

10 HILLYARD STREET **HAMILTON ON L8L 6B1** 

-79.8414 Longitude: NPRI #: 0000002496 2001 Year:

Latitude: 43.265

--Details--

Units: tonnes

Air: Water:

Copper (and its compounds) Substances Released:

Land:

Units: tonnes

Air: Water:

Manganese (and its compounds) Substances Released:

Land:

Units: tonnes

Air: Water:

Substances Released:

Nickel (and its compounds)

Land:

Units: tonnes Air: 8.067

Water:

Substances Released: Zinc (and its compounds)

Land:

DB Map Key Number of Direction/ Elevation Site Records Distance (m) AMCAN CASTINGS LIMITED 9 of 13 NW/140.9 79.8 62 **NPRI** 10 HILLYARD STREET **HAMILTON ON L8L 6B1** -79.8414 Longitude: NPRI #: 0000002496 2002 Year: Latitude: 43.265 --Details--Units: tonnes 23.7 Air: Water: Nitrogen oxides (expressed as NO2) Substances Released: Land: tonnes Units: Air: 56.48 Water: Carbon monoxide Substances Released: Land: Units: tonnes Air: Water: Substances Released: Sulphuric acid Land: Units: tonnes Air: Water: Substances Released: Copper (and its compounds) Land: kg .001 Units: Air: Water: Substances Released: Lead (and its compounds) Land: Units: tonnes Air: Water: Substances Released: Nickel (and its compounds) Land: Units: tonnes .012 Air: Water: Substances Released: Zinc (and its compounds) Land: Units: tonnes

Air: 6.64

Water:

Substances Released: PM10 - Particulate Matter <= 10 Microns Land:

Units: tonnes

6.64 Air: Water:

Substances Released: PM2.5 - Particulate Matter <= 2.5 Microns

Land:

DB Map Key Number of Direction/ Elevation Site Records Distance (m) (m) Units: tonnes Air: 24.723 Water: Volatile Organic Compounds (VOCs) Substances Released: Land: 62 10 of 13 NW/140.9 79.8 **AMCAN CASTINGS LIMITED NPRI** 10 HILLYARD STREET **HAMILTON ON L8L 6B1** -79.8414 Longitude: NPRI #: 0000002496 Year: 1996 43.265 Latitude: --Details--Units: tonnes Air: Water: Substances Released: Copper (and its compounds) Land: 62 11 of 13 NW/140.9 79.8 **AMCAN CASTINGS NPRI** 10 HILLYARD Street HAMILTON ON L8L6B1 Longitude: -79.8414 NPRI #: 0000002496 Year: 2004 43.265 Latitude: --Details--Units: tonnes Air: Water: Nitrous oxide Substances Released: Land: tonnes Units: Air: Water: Substances Released: Nitrogen oxides (expressed as NO2) Land: Units: tonnes Air: Water: Substances Released: Carbon dioxide Land: Units: tonnes 4.116 Air: Water: Substances Released: Ferric oxide Land: Units: tonnes 57.73 Air: Water: Substances Released: Carbon monoxide Land:

DB Map Key Number of Direction/ Elevation Site Records Distance (m) (m)

Units: tonnes Air: 16.638

Water:

Substances Released: MSG#2 - Hydrotreated heavy naphthenic distillate

Land:

Units: tonnes Air: 1.436 Water:

Substances Released: Iron (and its compounds)

Land:

tonnes Units: Air: .077

Water:

Substances Released: Tin (and its compounds)

Land:

Units: tonnes

Air:

Water:

Substances Released: Sulphur dioxide

Land:

Units: tonnes

Air: Water:

Methane Substances Released:

Land:

Units: tonnes

Air: Water:

Substances Released:

HFC-134a Hydrofluorocarbon

Land:

Units: tonnes

Air:

Water:

Substances Released: Copper (and its compounds)

Land:

Units: kg .47 Air:

Water:

Substances Released: Lead (and its compounds)

Land:

Units: tonnes

Air: Water:

Substances Released: Manganese (and its compounds)

Land:

Units: tonnes

Air: Water:

Substances Released: Nickel (and its compounds)

Land:

Units: tonnes

Air: Water:

Substances Released:

Zinc (and its compounds)

Land:

DB Map Key Number of Direction/ Elevation Site Records Distance (m) (m)

Units: tonnes

Air: Water:

Substances Released: PM - Total Particulate Matter

Land:

Units: tonnes Air: 5.642

Water:

Substances Released: PM10 - Particulate Matter <= 10 Microns

Land:

Units: tonnes Air: 5.642

Water:

Substances Released: PM2.5 - Particulate Matter <= 2.5 Microns

Land:

Units: tonnes Air: 23.777

Water:

Land:

Substances Released: Volatile Organic Compounds (VOCs)

62 12 of 13 NW/140.9 79.8 AMCAN CASTINGS LIMITED 10 HILLYARD STREET

HAMILTON ON L8L 6B1

**NPRI** 

-79.8414 Longitude: NPRI #: 0000002496 2000 Year: 43.265 Latitude:

--Details--

Units: tonnes

Air: Water:

Substances Released:

Copper (and its compounds)

Land:

tonnes Units: Air:

Water:

Substances Released:

Manganese (and its compounds)

Land:

Units: tonnes

Air:

Water:

Substances Released: Nickel (and its compounds)

Land:

Units: tonnes Air: 8.07

13 of 13

Water:

Zinc (and its compounds) Substances Released:

Land:

AMCAN CASTINGS LIMITED 10 HILLYARD STREET

**NPRI** 

Order No: 20161213053

NW/140.9

79.8

62

Map Key Number of Direction/ Elevation Site
Records Distance (m) (m)

HAMILTON ON L8L 6B1

 Longitude:
 -79.8414

 NPRI #:
 0000002496

 Year:
 1995

 Latitude:
 43.265

--Details--Units:

tonnes

Air: Water:

Substances Released:

Copper (and its compounds)

Land:

63 1 of 1 NE/147.0 79.8 680 Burlington St E Hamilton ON L8L4J8

Postal Code: City: Address2: Address1: Provstate:

*Order No.:* 20140321068

Addit. Info Ordered::

Report Date:25-MAR-14Report Type:Standard Report

Search Radius (km): 25

1 of 2 ENE/148.3 79.8 D'Angelo Auto Body and Painting Limited
1A Gerrard Street
Hamilton ON L8L 4E4

 Certificate #:
 9585-7AGHY8

 Application Year:
 2008

 Issue Date:
 1/22/2008

 Approval Type:
 Air

 Status:
 Approved

Client Name:: Client Address:: Client City:: Client Postal Code:: Project Description:: Contaminants:: Emission Control::

Application Type:

D'Angelo Auto Body and Painting Limited

1A Gerrard Street
Hamilton ON L8L 4E4

Order No: 20161213053

Company Name:

**Year:** 2006

2 of 2

Notice Date:

64

EBR Registry No.:IA06E0992Ministry Ref. No.:8977-6RZQBGNotice Type:Instrument Proposal

Instrument Type: Approval for discharge into the natural environment other than water (i.e. Air) - EPA s. 9

79.8

Proposal Date: August 08, 2006

**Location:** 1A Gerrard Street Hamilton Ontario L8L 4E4

ENE/148.3

Map Key Number of Direction/ Elevation Site DB Records Distance (m) (m)

Proponent Address:

1A Gerrard Street Hamilton Ontario L8L 4E4

65 1 of 1 SSW/157.8 80.8 **WWIS HAMILTON ON** 

Lot:

Zone::

Concession:

Concession Name:

Easting NAD83::

UTM Reliability::

Order No: 20161213053

Northing NAD83::

Well ID: 7240879

Construction Date:: Primary Water Use:: Test Hole Sec. Water Use:: Monitoring Final Well Status:: Test Hole

Specific Capacity::

HAMILTON CITY (BARTON) Municipality:

WENTWORTH County:

**Bore Hole Information** 

1005337588 Bore Hole ID:

DP2BR: Code OB:

Code OB Description:

Open Hole:

Date Completed: 13-FEB-15

Remarks:

17 Zone: East 83: 594073 North 83: 4790416

**UTMRC**:

**UTMRC** Description: margin of error: 30 m - 100 m

Location Method: wwr UTM83 Org CS:

Elevation: Elevrc:

Elevrc Description: Location Source Date: Source Revision Comment: Improvement Location Source: Improvement Location Method:

Supplier Comment: Spatial Status:

Overburden and Bedrock

Materials Interval

1005601356 Formation ID:

Layer:

General Color: **BROWN** Most Common Material: **GRAVEL** Other Materials: **FILL** Other Materials: SILT 0 Formation Top Depth: Formation End Depth: 8 Formation End Depth UOM: ft

Formation ID: 1005601357

Layer: General Color: RED Most Common Material: SHALE Other Materials: **HARD** 

Other Materials:

Formation Top Depth: 8 Formation End Depth: 25 Formation End Depth UOM: ft

Annular Space/Abandonment

Мар Кеу	Number of	Direction/	Elevation	Site DE	3
.,	Records	Distance (m)	(m)		
Sealing Recor	rd				_
 Plug ID: Layer: Plug From: Plug To: Plug Depth UG	DM:	 1005601365 1 0 1 ft			
 Plug ID: Layer: Plug From: Plug To: Plug Depth UC	DM:	1005601366 2 1 14 ft			
Plug ID: Layer: Plug From: Plug To: Plug Depth UC	DM:	 1005601367 3 14 25 ft			
Method of Col Use	nstruction & Well				
Method Const Method Const Method Const Other Method	ruction Code:	1005601364 2 Rotary (Convent.)			
 Pipe Informati	on				
Pipe ID: Casing Number Comment: Alt Name:	er:	1005601355 0			
Construction	Record - Casing				
Casing ID: Layer: Open Hole or Depth From: Depth To: Casing Diame Casing Depth	ter: ter UOM:	1005601360 1 PLASTIC 0 15 2 inch ft			
 Construction	Record - Screen	-			
Screen ID: Layer: Slot: Screen Top Do Screen End Do Screen Materi Screen Depth Screen Diame Screen Diame	epth: al: UOM: ter UOM:	1005601361 1 10 15 25 5 ft inch 2.25			

Order No: 20161213053

1005601358

Hole Diameter

Diameter:
Depth From:
Depth To:
Hole Depth UOM:

Hole ID:

Number of Direction/ Site DB Map Key Elevation Records Distance (m) (m)

Hole Diameter UOM: inch

66 1 of 1 WNW/159.4 80.0 Hamilton Habitat for Humanity RSC No Municipal address available

Date Submitted: 23-Apr-10

Date Acknowledg.:

Date Returned:

Certification Date: 6-Mar-09

RSC Type: Soil Type:

Restoration Type:

55913 Registration #::

Stratified (Y/N):: Criteria:: Consultant::

District Office:: HAMILTON CITY Intended Prop Use:: Residential Current Property Use:: Institutional No CPU Certificate Prop Use #::

Applicable Standards:: Full Depth Site Conditions Standard, with Nonpotable Ground Water, Medium/Fine Textured Soil, for

Residential/Parkland/Institutional property use

Property Municipal Address:: No Municipal address available

Part of Lots 15 to 23 (inclusive) and Part of Lot 25, Pl 409; being Part 1, Plan 62R18651; City of Hamilton Legal Description::

Prop. Identification #:: 17191-0162 (LT)

Entire legal prop. (y/n):: Yes

NAD83 17-593952-4790859 **UTM Coordinates::** 

Latitude & Longitude:: 43.26468630N 79.84235620W (converted from UTM)

Accuracy Estimate:: 0 to 1 meters Measurement Method:: Digitized from a map

CPU Issued Sect 1686::

67 1 of 1 NNW/160.5 79.8 **BORE** ON

Borehole ID: 621354 Type: Borehole

Geotechnical/Geological Investigation Status:: Use:

Drill Method:: 17 Power auger UTM Zone:: Easting:: 594124 Northing:: 4790953 Location Accuracy:: 79.2

Orig. Ground Elev m:: Elev. Reliability Note:: DEM Ground Elev m:: 79.9 Primary Name::

Total Depth m:: 9.4 Township::

Lot::

Completion Date:: APR-1965

Static Water Level:: -999.9 Primary Water Use:: Not Used Sec. Water Use::

--Details--

Stratum ID: 218420533 Top Depth(m):

Bottom Depth(m): 2.7 Stratum Desc: FILL, SLAG. MAN-MADE, LOOSE, AGE POST-

Concession::

Municipality:

GLACIAL.

218420534 Stratum ID: Top Depth(m): 27

Stratum Desc: CLAY, SILT. GREEN, STIFF, AGE GLACIAL. Bottom Depth(m): 7.0

Stratum ID: 218420535 Top Depth(m):

Bottom Depth(m): 9.4 Stratum Desc: CLAY. GREEN, SOFT, AGE GLACIAL.

00000002000900170023000500035-MEDIUM

Map Key Number of Direction/ Elevation Site DB Records Distance (m) (m) 1 of 1 ENE/160.5 79.3 UNION GAS LTD. 68 SPL **BIRCH RD AT CNR TRACKS** PIPELINE/COMPRESSOR STATION **HAMILTON CITY ON** 146204 Ref NO: Contaminant Code: Contaminant Name: Contaminant Quantity: PIPE/HOSE LEAK Incident Cause:: Incident Dt: 9/8/1997 Incident Reason:: **ERROR** Incident Summary:: UNION GAS-4 INCH GAS LINECUT FOR 37 MINS. NO EVAC-UATION. MOE Reported Dt: 9/8/1997 Environmental Impact:: **POSSIBLE** Nature of Impact:: Air Pollution Receiving Medium:: AIR SAC Action Class: Sector Source Type: Site Municipality: 16101 NNE/163.1 680 Burlington St E 1 of 19 79.8 69 **EHS** Hamilton ON L8L4J8 Postal Code: City: Address2: Address1: Provstate: 20140806041 Order No.: Addit. Info Ordered:: 07-AUG-14 Report Date: Report Type: Site Report Search Radius (km): .001 AIR LIQUIDE CANADA INC 69 2 of 19 NNE/163.1 79.8 **FST** 680 BURLINGTON ST E **HAMILTON ON L8L 4J8** Instance Number: 10775960 Cont Name: Instance Type: FS Liquid Fuel Tank Fuel Type: Diesel Active Status: 45460 Capacity: Fiberglass (FRP) Tank Material: Fiberglass **Corrosion Protection:** Tank Type: Single Wall UST Install Year: 1989 Parent Facility Type: Fuels Safety Private Fuel Outlet - Self Serve Facility Type: FS Liquid Fuel Tank 69 3 of 19 NNE/163.1 79.8 AIR LIQUIDE CANADA INC **FST** 680 BURLINGTON ST E HAMILTON ON L8L 4J8 Instance Number: 10775976 Cont Name: Instance Type: FS Liquid Fuel Tank Fuel Type: Gasoline

Map Key	Number of Records	Direction/ Distance (m)	Elevation (m)	Site	DB
Status: Capacity: Tank Material Corrosion Pro Tank Type: Install Year: Parent Facility Facility Type:	otection: y Type:	Active 9092 Fiberglass (FRP) Fiberglass Single Wall UST 1989 Fuels Safety Private FS Liquid Fuel Tanl	e Fuel Outlet - Self S	erve	
<u>69</u>	4 of 19	NNE/163.1	79.8	AIR LIQUIDE CANADA INC 680 BURLINGTON ST E HAMILTON ON L8L 4J8	FSTH
License Issue Tank Status: Tank Status A Operation Typ Facility Type:	As Of: pe:	7/5/1999 Licensed August 2007 Private Fuel Outlet Gasoline Station - S	Self Serve		
Details Status: Year of Install Corrosion Pro Capacity: Tank Fuel Typ	otection:	Active 1989 45460 Liquid Fuel Single V	Vall UST - Diesel		
Status: Year of Install Corrosion Pro Capacity: Tank Fuel Typ	otection:	Active 1989 9092 Liquid Fuel Single V	Vall UST - Gasoline		
<u>69</u>	5 of 19	NNE/163.1	79.8	AIR LIQUIDE CANADA INC 680 BURLINGTON ST E HAMILTON ON L8L 4J8	FSTH
License Issue Tank Status: Tank Status A Operation Type: Facility Type:	As Of: pe:	7/5/1999 Licensed December 2008 Private Fuel Outlet Gasoline Station - S	Self Serve		
Details Status: Year of Install Corrosion Pro Capacity: Tank Fuel Typ	otection:	Active 1989 45460 Liquid Fuel Single V	Vall UST - Diesel		
Status: Year of Instal Corrosion Pro Capacity: Tank Fuel Typ	otection:	Active 1989 9092 Liquid Fuel Single V	Vall UST - Gasoline		
69	6 of 19	NNE/163.1	79.8	AIR LIQUIDE CANADA INC. 680 BURLINGTON ST. HAMILTON ON L8L4J8	GEN

Number of Direction/ Elevation DB Map Key

Records

Distance (m)

(m)

Site

PO Box Num:

Status: Country: Generator #:

ON0047203 Approval Yrs:: As of May 2015

SIC Code: SIC Description:

--Details--

Waste Code:

Halogenated solvents and residues Waste Description:

Waste Code: 221 Waste Description: Light fuels

Waste Code: 262

Waste Description: Detergents and soaps

Waste Code:

Waste Description: Inert organic wastes

Waste Code: 252

Waste Description: Waste crankcase oils and lubricants

Waste Code:

Misc. waste organic chemicals Waste Description:

Waste Code: 251

Waste Description: Waste oils/sludges (petroleum based)

213 Waste Code:

Waste Description: Petroleum distillates

Waste Code:

Waste Description: Wastes from the use of pigments, coatings and paints

Waste Code:

Waste Description: Waste compressed gases including cylinders

Waste Code: 132

Neutralized solutions - containing other metals Waste Description:

AIR LIQUIDE CANADA INC. 69 7 of 19 NNE/163.1 79.8 **GEN** 

680 BURLINGTON ST. **HAMILTON ON L8L4J8** 

Order No: 20161213053

PO Box Num:

Status: Country:

ON0047203 Generator #:

02,03,04,05,06,07,08 Approval Yrs::

SIC Code: SIC Description:

--Details--

Waste Code: 221

LIGHT FUELS Waste Description:

Waste Code:

OTHER SPECIFIED INORGANICS Waste Description:

Waste Code: 122 Map Key Number of Direction/ Elevation Site DB

Records Distance (m) (m)

ALKALINE WASTES - OTHER METALS

Waste Code: 213

Waste Description:

Waste Description: PETROLEUM DISTILLATES

Waste Code: 251

Waste Description: OIL SKIMMINGS & SLUDGES

Waste Code: 252

Waste Description: WASTE OILS & LUBRICANTS

69 8 of 19 NNE/163.1 79.8 AIR LIQUIDE CANADA INC. 680 BURLINGTON ST. GEN

HAMILTON ON

PO Box Num:

Status: Country:

 Generator #:
 ON0047203

 Approval Yrs::
 2013

 SIC Code:
 484221

SIC Description: BULK LIQUIDS TRUCKING, LOCAL

--Details--

Waste Code: 251

Waste Description: OIL SKIMMINGS & SLUDGES

Waste Code: 263

Waste Description: ORGANIC LABORATORY CHEMICALS

Waste Code: 213

Waste Description: PETROLEUM DISTILLATES

Waste Code: 145

Waste Description: PAINT/PIGMENT/COATING RESIDUES

Waste Code: 122

Waste Description: ALKALINE WASTES - OTHER METALS

Waste Code: 221

Waste Description: LIGHT FUELS

Waste Code: 331

Waste Description: WASTE COMPRESSED GASES

Waste Code: 262

Waste Description: DETERGENTS/SOAPS

Waste Code: 252

Waste Description: WASTE OILS & LUBRICANTS

69 9 of 19 NNE/163.1 79.8 AIR LIQUIDE CANADA INC. 680 BURLINGTON ST.

**HAMILTON ON L8L4J8** 

Order No: 20161213053

PO Box Num:

Status:RegisteredCountry:CanadaGenerator #:ON0047203Approval Yrs::As of Sep 2016

SIC Code:

Map Key Number of Direction/ Elevation Site DB
Records Distance (m) (m)

SIC Description:

--Details--

Waste Code: 132 L

Waste Description: Neutralized solutions - containing other metals

Waste Code: 145 l

Waste Description: Wastes from the use of pigments, coatings and paints

Waste Code: 150 L

Waste Description: Inert organic wastes

Waste Code: 263 l

Waste Description: Misc. waste organic chemicals

Waste Code: 252 L

Waste Description: Waste crankcase oils and lubricants

Waste Code: 213 L

Waste Description: Petroleum distillates

Waste Code: 213 |

Waste Description: Petroleum distillates

Waste Code: 262 L

Waste Description: Detergents and soaps

Waste Code: 221 L
Waste Description: Light fuels

Waste Description: Waste oils/sludges (petroleum based)

Waste Code: 251 L

Waste Code: 241 H

Waste Description: Halogenated solvents and residues

Waste Code: 331 I

Waste Description: Waste compressed gases including cylinders

69 10 of 19 NNE/163.1 79.8 CANADIAN LIQUID AIR LTD. 08-656
GEN

680 BURLINGTON ST. EAST HAMILTON ON L8L 7X7

Order No: 20161213053

HAMILTON ON LOC 7X

PO Box Num: Status: Country:

 Generator #:
 ON0047203

 Approval Yrs::
 94,95,96

 SIC Code:
 3712

SIC Description: IND. ORGANIC CHEM.

--Details--

Waste Code: 213

Waste Description: PETROLEUM DISTILLATES

Waste Code: 252

Waste Description: WASTE OILS & LUBRICANTS

69 11 of 19 NNE/163.1 79.8 AIR LIQUIDE CANADA INC. 680 BURLINGTON ST.

Map Key Number of Direction/ Elevation Site DB Records Distance (m) (m)

HAMILTON ON

PO Box Num:

Status: Country: Generator #:

 Generator #:
 ON0047203

 Approval Yrs::
 2010

 SIC Code:
 484221

SIC Description: Bulk Liquids Trucking Local

--Details--

Waste Code: 122

Waste Description: ALKALINE WASTES - OTHER METALS

Waste Code: 252

Waste Description: WASTE OILS & LUBRICANTS

Waste Code: 213

Waste Description: PETROLEUM DISTILLATES

Waste Code: 221

Waste Description: LIGHT FUELS

Waste Code: 251

12 of 19

Waste Description: OIL SKIMMINGS & SLUDGES

79.8

HAMILTON ON

NNE/163.1

PO Box Num: Status:

Country:

69

 Generator #:
 ON0047203

 Approval Yrs::
 2011

 SIC Code:
 484221

SIC Description: Bulk Liquids Trucking Local

--Details--

Waste Code: 221

Waste Description: LIGHT FUELS

Waste Code: 251

Waste Description: OIL SKIMMINGS & SLUDGES

Waste Code: 213

Waste Description: PETROLEUM DISTILLATES

Waste Code: 252

Waste Description: WASTE OILS & LUBRICANTS

Waste Code: 122

Waste Description: ALKALINE WASTES - OTHER METALS

69 13 of 19 NNE/163.1 79.8 AIR LIQUIDE CANADA INC.

680 BURLINGTON ST. HAMILTON ON

AIR LIQUIDE CANADA INC.

680 BURLINGTON ST.

**GEN** 

Order No: 20161213053

HAMILTON

PO Box Num: Status:

Map Key Number of Direction/ Elevation Site DB Records Distance (m) (m)

 Country:
 Generator #:
 ON0047203

 Approval Yrs::
 2009

 SIC Code:
 484221

SIC Description: Bulk Liquids Trucking Local

--Details--

Waste Code: 122

Waste Description: ALKALINE WASTES - OTHER METALS

Waste Code: 213

Waste Description: PETROLEUM DISTILLATES

Waste Code: 221

Waste Description: LIGHT FUELS

Waste Code: 25°

Waste Description: OIL SKIMMINGS & SLUDGES

Waste Code: 252

Waste Description: WASTE OILS & LUBRICANTS

69 14 of 19 NNE/163.1 79.8 CANADIAN LIQUID AIR LTD. 680 BURLINGTON ST. EAST

HAMILTON ON L8L 7X7

**HAMILTON ON L8L4J8** 

Order No: 20161213053

PO Box Num: Status: Country: Generator #:

Generator #: ON0047203

 Approval Yrs::
 90

 SIC Code:
 3712

SIC Description: IND. ORGANIC CHEM.

--Details--

Waste Code: 213

Waste Description: PETROLEUM DISTILLATES

Waste Code: 252

Waste Description: WASTE OILS & LUBRICANTS

69 15 of 19 NNE/163.1 79.8 AIR LIQUIDE CANADA INC. GEN 680 BURLINGTON ST.

PO Box Num: Status: Country:

 Generator #:
 ON0047203

 Approval Yrs::
 2012

 SIC Code:
 484221

SIC Description: Bulk Liquids Trucking Local

--Details--

Waste Code: 252

Waste Description: WASTE OILS & LUBRICANTS

Waste Code: 221

Waste Description: LIGHT FUELS

Map Key	Number of Records	Direction/ Distance (m)	Elevation (m)	Site	DB
Waste Code: Waste Descr		213 PETROLEUM DIST	TILLATES		
Waste Code: Waste Descr		122 ALKALINE WASTE	S - OTHER METALS	8	
Waste Code: Waste Descr		251 OIL SKIMMINGS &	SLUDGES		
<u>69</u>	16 of 19	NNE/163.1	79.8	AIR LIQUIDE CANADA INC. 680 BURLINGTON STREET EAST HAMILTON ON L8L 4J8	GEN
PO Box Num Status: Country: Generator #: Approval Yrs SIC Code: SIC Descript	s::	ON0047203 92,93,97,98,99,00,0 3712 IND. ORGANIC CH			
Details Waste Code: Waste Descr		213 PETROLEUM DIST	TILLATES		
Waste Code: Waste Description:		252 WASTE OILS & LU	BRICANTS		
<u>69</u>	17 of 19	NNE/163.1	79.8	CANADIAN LIQUID AIR LTD 680 BURLINGTON ST E HAMILTON ON	PRT
Location ID: Type:		5857 private			
Expiry Date: Capacity (L): Licence #:		54552.00 0001015015			
69	18 of 19	NNE/163.1	79.8	Air Liquide Canada Inc. 680 Burlington St E Hamilton ON L8L 4J8	SCT
Established: Plant Size (ft Employment	<sup>2</sup> ):	01-SEP-45			
Details Description: SIC/NAICS Code:		Chemical (except Agricultural) and Allied Product Wholesaler-Distributors 418410			
Description: SIC/NAICS C		Chemical (except Agricultural) and Allied Product Wholesaler-Distributors 418410			
<u>69</u>	19 of 19	NNE/163.1	79.8	CANADIAN LIQUID AIR LIQUID AIR 680 BURLINGTON STREET EAST. HAMILTON PLANT 680 BURLINGTON STREET EAST	SPL

Number of Direction/ Elevation Site DB Map Key (m)

Records Distance (m)

HAMILTON CITY ON

Ref NO: 49870

Contaminant Code: Contaminant Name: Contaminant Quantity:

OTHER CONTAINER LEAK Incident Cause::

4/30/1991 Incident Dt: Incident Reason:: **ERROR** 

Incident Summary:: CANADIAN LIQUID AIR-80 LITRES GASOLINE TO STORM SEWER, F.D. ONSITE

MOE Reported Dt: 4/30/1991

NOT ANTICIPATED Environmental Impact::

Nature of Impact::

LAND / WATER Receiving Medium::

SAC Action Class: Sector Source Type:

16101 Site Municipality:

> 70 1 of 4 SE/164.0 79.8 Hamilton Specialty Bar (2007) Inc.

319 Sherman Street North Hamilton L8N 3R5

**EBR** 

**EBR** 

GEN

Order No: 20161213053

CITY OF HAMILTON

ON

Company Name:

Year: 2015

Notice Date: May 05, 2016 EBR Registry No.: 012-3951 9077-9SLSGB Ministry Ref. No.: Notice Type: Instrument Decision

Instrument Type: Hamilton Specialty Bar (2007) Inc. (EPA Part II.1-air) - Environmental Compliance Approval (project type: air)

Proposal Date: April 17, 2015

Location: 319 Sherman Street North Hamilton L8N 3R5 CITY OF HAMILTON Proponent Address: 319 Sherman avenue North, Hamilton Ontario, Canada L8N 3R5

70 2 of 4 SE/164.0 79.8 Hamilton Specialty Bar (2007) Inc.

319 Sherman Street North

Hamilton ON

Company Name:

2015 Year:

Notice Date:

012-5592 EBR Registry No.: Ministry Ref. No.: 5026-9XULX7 Instrument Proposal Notice Type:

Instrument Type: (EPA Part II.1-air) - Environmental Compliance Approval (project type: air)

Proposal Date: October 30, 2015

319 Sherman Street North Hamilton CITY OF HAMILTON Location: 319 Sherman avenue North, Hamilton Ontario, Canada L8N 3R5 Proponent Address:

**70** 3 of 4 SE/164.0 79.8 Hamilton Specialty Bar (2007) Inc

Hamilton Specialty Bar (2007) Inc 319 Sherman

**Avenue North** Hamilton ON L8N 3R5

PO Box Num:

Status: Registered Country: Canada Generator #: ON6564470 As of Sep 2016 Approval Yrs::

SIC Code:

Number of Site DB Map Key Direction/ Elevation Records Distance (m) (m)

SIC Description:

--Details--

Waste Code: 112 C

Waste Description: Acid solutions - containing heavy metals

Waste Code:

Residues from steel making Waste Description:

Waste Code:

Other inorganic acid wastes Waste Description:

Waste Code: 122 C

Waste Description: Alkaline slutions - containing other metals and non-metals (not cyanide)

Waste Code:

Waste Description: Wastes from the use of pigments, coatings and paints

Waste Code:

Waste Description: Misc. wastes and inorganic chemicals

Waste Code: 148 C

Waste Description: Misc. wastes and inorganic chemicals

Waste Code:

Waste crankcase oils and lubricants Waste Description:

Waste Code: 221 I Waste Description: Light fuels

212 L Waste Code:

Waste Description: Aliphatic solvents and residues

Waste Code:

Waste Description: Waste compressed gases including cylinders

**70** 4 of 4 SE/164.0 79.8 Hamilton Specialty Bar (2007) Inc

Hamilton Specialty Bar (2007) Inc 319 Sherman

**GEN** 

Order No: 20161213053

**Avenue North** 

Hamilton ON

PO Box Num:

Status:

Country:

ON6564470 Generator #: 2013 Approval Yrs::

SIC Code: 331110

IRON AND STEEL MILLS AND FERRO-ALLOY MANUFACTURING SIC Description:

--Details--

Waste Code: 143

Waste Description: STEEL MAKING RESIDUES

Waste Code:

LIGHT FUELS Waste Description:

Waste Code: 232

POLYMERIC RESINS Waste Description:

Waste Code:

OTHER SPECIFIED INORGANICS Waste Description:

Site DB Map Key Number of Direction/ Elevation Records Distance (m)

112 Waste Code:

Waste Description: ACID WASTE - HEAVY METALS

Waste Code:

Waste Description: PAINT/PIGMENT/COATING RESIDUES

Waste Code:

WASTE OILS & LUBRICANTS Waste Description:

Waste Code: 212

ALIPHATIC SOLVENTS Waste Description:

122 Waste Code:

ALKALINE WASTES - OTHER METALS Waste Description:

Waste Code:

Waste Description: **INORGANIC LABORATORY CHEMICALS** 

331 Waste Code:

Waste Description: WASTE COMPRESSED GASES

Waste Code:

Waste Description: OTHER INORGANIC ACID WASTES

Waste Code: 263

ORGANIC LABORATORY CHEMICALS Waste Description:

71 1 of 7 S/164.5 79.8 **MASTER PAINT & VARNISH** 25-109 **GEN** 

CO. (HAMILTON) LTD. 33 PRINCESS STREET

HAMILTON ON L8L 3K4

PO Box Num: Status:

Country: Generator #:

ON0456200 Approval Yrs:: 94,95,96 3751 SIC Code:

SIC Description: PAINT & VARNISH IND.

--Details--

Waste Code: 145

PAINT/PIGMENT/COATING RESIDUES Waste Description:

Waste Code:

PETROLEUM DISTILLATES Waste Description:

Waste Code: 233

OTHER POLYMERIC WASTES Waste Description:

79.8 **MASTER PAINT & VARNISH** 71 2 of 7 S/164.5

CO. (HAMILTON) LTD. 33 PRINCESS STREET

**GEN** 

Order No: 20161213053

HAMILTON ON L8L 3K4

PO Box Num:

Status: Country:

Generator #: ON0456200 Approval Yrs:: 86,87,88,89,90

3751 SIC Code:

SIC Description: PAINT & VARNISH IND.

Number of Direction/ Elevation Site DB Map Key Records Distance (m) (m) --Details--Waste Code: 145 PAINT/PIGMENT/COATING RESIDUES Waste Description: Waste Code: PETROLEUM DISTILLATES Waste Description: Waste Code: 233 OTHER POLYMERIC WASTES Waste Description: S/164.5 79.8 MASTER PAINT & VARNISH CO. HAMILTON 71 3 of 7 **GEN** LTD. 33 PRINCESS STREET HAMILTON ON L8L 3K4 PO Box Num: Status: Country: Generator #: ON0456200 Approval Yrs:: 99,00,01,02,03,04,06 SIC Code: PAINT & VARNISH IND. SIC Description: --Details--Waste Code: 145 Waste Description: PAINT/PIGMENT/COATING RESIDUES Waste Code: Waste Description: PETROLEUM DISTILLATES Waste Code: OTHER POLYMERIC WASTES Waste Description: 71 4 of 7 S/164.5 79.8 MASTER PAINT & VARNISHCO. HAMILTON LTD. **GEN** 33 PRINCESS STREET HAMILTON ON L8L 3K4 PO Box Num: Status: Country: ON0456200 Generator #: Approval Yrs:: 92,93,97,98 SIC Code: 3751 SIC Description: PAINT & VARNISH IND. --Details--Waste Code: Waste Description: PAINT/PIGMENT/COATING RESIDUES Waste Code: Waste Description: PETROLEUM DISTILLATES Waste Code: 233 OTHER POLYMERIC WASTES Waste Description: S/164.5 79.8 Master Paint & Varnish Co 71 5 of 7 SCT 33 Princess St

Hamilton ON L8L 3K4

DB Number of Direction/ Elevation Site Map Key Records Distance (m) (m)

01-SEP-54 Established:

Plant Size (ft2): Employment:

--Details--

Paint, Glass and Wallpaper Wholesaler-Distributors Description:

SIC/NAICS Code: 416340

Description: Paint, Glass and Wallpaper Wholesaler-Distributors

SIC/NAICS Code: 416340

Chemical (except Agricultural) and Allied Product Wholesaler-Distributors Description:

SIC/NAICS Code: 418410

71 6 of 7 S/164.5 79.8 Master Paint & Varnish Co. (Hamilton) Ltd.

33 Princess St

Hamilton ON L8L 3K4

SCT

**SPL** 

Order No: 20161213053

Established: 1954

Plant Size (ft2): Employment: 5

7 of 7 S/164.5 79.8 **UNKNOWN** 71

33 PRINCESS ROAD

HAMILTON CITY ON L8L 3K4

Ref NO: 58331

Contaminant Code: Contaminant Name:

**Contaminant Quantity:** 

Incident Cause:: OTHER CONTAINER LEAK

Incident Dt: 10/7/1991 **VANDALISM** Incident Reason::

Incident Summary:: 25 L OF GASOLINE DUMPED ON GROUND BESIDE BUILDINGBY UNKNOWN PARTY.

MOE Reported Dt: 10/7/1991 CONFIRMED Environmental Impact:: Nature of Impact:: Soil contamination LAND

Receiving Medium::

SAC Action Class: Sector Source Type:

16101 Site Municipality:

**72** 1 of 1 W/165.5 80.4 Russel Metals **NPRI** 

44 Munro Street Hamilton ON L8L 3V7

Longitude: -79.8428 NPRI #: 0000005767 1999 Year: Latitude: 43.2635

--Details--

Units: tonnes

Air: Water:

Substances Released:

Manganese (and its compounds)

Land:

Map Key	Number of Records	Direction/ Distance (m)	Elevation (m)	Site	DB
<u>73</u>	1 of 25	W/168.6	80.4	HT SCRAP METALS WORLD 350 WENTWORTH ST N UNIT 300 HAMILTON ON L8L5W3	AUWR
Code: Facility: Description: List Name:		01169400 SCRAP METALS			
<u>73</u>	2 of 25	W/168.6	80.4	HT SCRAP METALS WORLD APT 300 350 WENTWORTH ST N HAMILTON ON L8L 5W3	AUWR
Code: Facility: Description: List Name:		01169400 SCRAP METALS			
73	3 of 25	W/168.6	80.4	CURRIE PRODUCTS LIMITED 350 WENTWORTH STREET N. HAMILTON CITY ON L8L 5W3	CA
Certificate #: Application Year: Issue Date: Approval Type: Status: Application Type: Client Name:: Client Address:: Client City::		8-2134-87- 87 6/16/1987 Industrial air Approved			
Client Postal Code:: Project Description:: Contaminants:: Emission Control::		BATCH ASPHALT Nitrogen Oxides, C Thermal Incineration	dour/Fumes		
<u>73</u>	4 of 25	W/168.6	80.4	Biz Haulage 350 Wentworth North HAMILTON ON	CA
Certificate #: Application Year: Issue Date: Approval Type: Status: Application Type: Client Name:: Client Address:: Client City:: Client Postal Code:: Project Description:: Contaminants:: Emission Control::		2214-4H7KGZ 2000 3/20/2000 Waste Managemer Approved	nt Systems		
73	5 of 25	W/168.6	80.4	Protective Barriers Inc. 350 Wentworth North Hamilton ON	CA

DB Map Key Number of Direction/ Elevation Site Records Distance (m) (m)

8794-6NLHSM Certificate #:

Application Year: 2006 7/8/2006 Issue Date: Approval Type: Air Status: Approved Application Type:

Client Name:: Client Address:: Client City:: Client Postal Code:: Project Description:: Contaminants:: Emission Control::

73

6 of 25 W/168.6 80.4 Currie Products Ltd.

350 Wentworth St. N. at Rosemary Avenue

COAL

Order No: 20161213053

Hamilton ON L8L 5W3

Facility Type: Coal tar distillation plant

1-2 hectare Size: NTS Map Sheet: 30 M/5

Planned Land Use: Same as present

Present Land Use: Industrial, active coal tar processing plant

North - industrial/commercial (Swift Motors); east - vacant field; south - vacant field; west - residential/commercial Landuse Adj Property:

Underground Utilities: Sewers, gas, water and telephone along Rosemary Avenue

Soil Conditions: Unknown

Controlled - fenced Site Access: Operating Period: 1977-present (11 years) Surface Water: Hamilton Harbour Surface Water Prox: 800 m northeast of site

Surface Water Use: Industrial Unknown Groundwater Prox: Groundwater Use: None **Existing Wells Prox:** None reported

No maps available (recent operation ); 1984 air photo (NAPL A26888-51) Historical Map/Photo:

Currie Products Ltd. (1977-present) Operators:

Present Occupants: Currie Products Ltd., Marshall Currie Refractories

**Excavation History:** Unknown

Visible Wastes: Operating coal tar processing facility Operating coal tar processing facility Odour. None observed or reported

Water Pollution:

Site Investigations: None known

Comments/Remarks: Active coal tar plant, back property is reclaimed land from Coal Oil inlet of Hamilton Harbour

Site Description: Currie Products Ltd. relocated from the Caroline St. site to a site at 350 Wentworth St. in about 1978. The site is

located at Rosemary Avenue and Wentworth Street North and is occupied by Currie Products Ltd. and Marshall Currie Refractories. Tar tank storage and distilling/processing facilities are located at the rear of the existing

building. The rear of the site is fenced with controlled access. The site is located in a mixed

residential/commercial/industrial area with a car dealer located to the north, vacant land to the east and south and residences and a bar-restaurant to the west. The back of the property is reclaimed land from the Coal Oil inlet of Hamilton Harbour. There is no groundwater use in the area and the closest surface water is Hamilton Harbour at 800 m north east of the site. This is an active tar distillation/processing plant and was therefore not subject to assessment of potential environmental impact.

Hamilton ON L8L 5W3

Potenial Environ Impact: Offsite Disposal Areas:

**73** 7 of 25 W/168.6 80.4 Ontario Galvanizing Inc. **EBR** 350 Wentworth Street North

Company Name:

2011 Year:

Notice Date:

DB Number of Direction/ Elevation Site Map Key Records Distance (m) (m) EBR Registry No.: 011-4555 Ministry Ref. No.: 9502-8JYKJC Notice Type: Instrument Proposal (EPA s. 9) - Approval for discharge into the natural environment other than water (i.e. Air) Instrument Type: Proposal Date: September 01, 2011 350 Wentworth Street North Hamilton L8L 5W3 Location: Proponent Address: 350 Wentworth Street North Hamilton Ontario Canada L8L 5W3 W/168.6 80.4 **73** 8 of 25 Protective Barriers Inc. **EBR** 350 Wentworth North Hamilton ON Company Name: 2005 Year: Notice Date: EBR Registry No.: IA05E1210 Ministry Ref. No.: 3832-6EPJ72 Notice Type: Instrument Decision Instrument Type: Approval for discharge into the natural environment other than water (i.e. Air) - EPA s. 9 Proposal Date: Location: 350 Wentworth North Hamilton Ontario 350 Wentworth Street North Hamilton Ontario L8L 5W3 Proponent Address: W/168.6 80.4 **HEPWORTH REFRACTORIES 73** 9 of 25 **GEN** 350 WENTWORTH STREET NORTH **HAMILTON ON L8L 8B6** PO Box Num: Status: Country: ON2018900 Generator #: Approval Yrs:: 95,96,97,98 4243 SIC Code: SIC Description: WET HEAT. & AIR CON. --Details--Waste Code: 213 PETROLEUM DISTILLATES Waste Description: **73** 10 of 25 W/168.6 80.4 **CURRIE PRODUCTS LIMITED GEN** 350 WENTWORTH STREET NORTH **HAMILTON ON L8L 5W3** PO Box Num: Status: Country: Generator #: ON1150500 Approval Yrs:: 88,89 SIC Code: 3699 SIC Description: OTHER PETRO. & COAL --Details--Waste Code: 222 Waste Description: **HEAVY FUELS** 

80.4

**CURRIE PRODUCTS LIMITED** 

350 WENTWORTH STREET NORTH

08-408

**GEN** 

Order No: 20161213053

W/168.6

**73** 

11 of 25

Map Key Number of Direction/ Elevation Site DB

Records I

Distance (m) (m)

HAMILTON ON L8L 5W3

PO Box Num:

Status: Country: Generator #: Approval Yrs::

ON1150500

92,93,94,95,96,97,98

**SIC Code:** 3699

SIC Description: OTHER PETRO. & COAL

--Details--

Waste Code: 222

Waste Description: HEAVY FUELS

73 12 of 25

W/168.6

80.4

ARAMARK CANADA FACILITY SERVICES LTD.

**GEN** 

GEN

**GEN** 

Order No: 20161213053

350 WENTWORTH STREET NORTH

HAMILTON ON L8L 8B6

PO Box Num:

Status: Country: Generator #:

Approval Yrs:: SIC Code: ON2511700 99,00,01,02,03,04

9726

SIC Description: CARPET CLEANING

--Details--

Waste Code: 262

Waste Description: DETERGENTS/SOAPS

73 13 of 25

W/168.6

80.4

1352473 Ontario Inc. 350 Wentworth Street North

Hamilton ON L8L 5W3

PO Box Num:

Status: Country:

 Generator #:
 ON2734574

 Approval Yrs::
 2012

 SIC Code:
 236210

SIC Description: Industrial Building and Structure Construction

73 14 of 25

W/168.6 80.4

BRANDER TRUCKING LTD. 350 WENTWORTH STREET NORTH

HAMILTON ON L8L 5W3

PO Box Num:

Status: Country:

Generator #: ON2657700

Approval Yrs:: 01 SIC Code: 6351

SIC Description: GARAGES(GEN. REPAIR)

--Details--

Waste Code: 252

Waste Description: WASTE OILS & LUBRICANTS

Map Key Number of Direction/ Elevation Site DB
Records Distance (m) (m)

73 15 of 25 W/168.6 80.4 HEPWORTH RE(OUT OF BUSINESS)
350 WENTWORTH STREET NORTH

**HAMILTON ON L8L 8B6** 

PO Box Num: Status: Country:

 Generator #:
 ON2018900

 Approval Yrs::
 99,00

 SIC Code:
 4243

SIC Description: WET HEAT. & AIR CON.

--Details--

Waste Code: 213

Waste Description: PETROLEUM DISTILLATES

73 16 of 25 W/168.6 80.4 1352473 Ontario Inc.
350 Wentworth Street North

PO Box Num: Status: Country: Generator #:

 Generator #:
 ON2734574

 Approval Yrs::
 2011

 SIC Code:
 236210

SIC Description:

73 17 of 25 W/168.6 80.4 1125906 Ontario Inc.

350 Wentworth St N Hamilton ON L8L 5W3

Hamilton ON L8L 5W3

**Year:** 2010

Notice Date:

EBR Registry No.:011-0921Ministry Ref. No.:4062-87THW2Notice Type:Instrument Proposal

Instrument Type: (EPA s. 18) - Order for preventative measures. (EPA s. 43) - Order for removal of waste and restoration of site

Proposal Date: August 13, 2010

**Location:** 350 Wentworth Street North HAMILTON

Proponent Address: 24 Bow Valley Drive Hamilton Ontario Canada L8E 3L4

73 18 of 25 W/168.6 80.4 1125906 Ontario Inc.
350 Wentworth Street North

350 Wentworth Street North Hamilton ON L8L 5W3

Order No: 20161213053

**Year:** 2013

Notice Date:
EBR Registry No.:
Ministry Ref. No.:
Notice Type:

O11-9145
4806-96MHAW
Instrument Exception

Instrument Type: (EPA s. 18) - Order for preventative measures. (EPA s. 43) - Order for removal of waste and restoration of site

Proposal Date: May 15, 2013

Location: 350 Wentworth Street North, Hamilton, HAMILTON

Proponent Address:

Map Key Number of Direction/ Elevation Site DB Records Distance (m) (m)

**PINC** 

SCT

Order No: 20161213053

19 of 25 W/168.6 80.4 350 Wentworth St. North 73 ON

Incident ID:

RC Established Tank Status:

Attribute Category: FS-Perform P-line Inc Invest

4146515 Task Number:

Type: FS-Pipeline Incident

Incident Number: 924508

Status Code: Pipeline Damage Reason Est

350 Wentworth St. North - 2" Pipeline Hit Summary:

Spills Action Centre:

Reported By: Lawrence, Louise llawrence@uniongas.com

Affiliation:

Method Details: E-mail Fuel Category: Natural Gas

Fuel Occurrence Type: Date of Occurrence:

Occurrence Start Date: 2012/12/10

Health Impact: Occurrence Desc: Environment Impact: Property Damage:

Yes

Service Interupt: Fuel Type:

**Enforce Policy:** Yes

Operation Type:

Damage Reason: No notification made to the one call center

Public Relation: Pipeline System: Pipeline Type: Depth: Pipe Material:

Regualtor Location:

PSIG:

Regulator Type:

Notes:

73

W/168.6 80.4 IMCO Technologies Inc. 350 Wentworth St N

Hamilton ON L8L 5W3

Established: 2002 Plant Size (ft2): 15000

20 of 25

Employment:

--Details--

Asphalt Shingle and Coating Material Manufacturing Description:

SIC/NAICS Code: 324122

Paint and Coating Manufacturing Description:

SIC/NAICS Code: 325510

Description: Adhesive Manufacturing

SIC/NAICS Code: 325520

Description: All Other Miscellaneous Chemical Product Manufacturing

SIC/NAICS Code: 325999

Description: Other Concrete Product Manufacturing

SIC/NAICS Code: 327390

Мар Кеу	Number of Records	Direction/ Distance (m)	Elevation (m)	Site	DB	
73	21 of 25	W/168.6	80.4	PROTECTIVE BARRIERS INC. 350 Wentworth St N Hamilton ON L8L 5W3	SCT	
Established Plant Size (f Employmen	t²):	1997 0 8				
Details Description: SIC/NAICS (		Other Rubber Prod 326290	uct Manufacturing			
Description: SIC/NAICS (		All Other Non-Meta 327990	Ilic Mineral Produc	t Manufacturing		
Description: SIC/NAICS (		Other Ornamental a	and Architectural N	letal Products Manufacturing		
73	22 of 25	W/168.6	80.4	HEPWORTH REFRACTORIES CDA LTD 350 WENTWORTH ST N HAMILTON ON L8L 5W3	SCT	
Established Plant Size (f Employmen	t²):	1967 0 8				
Details Description: SIC/NAICS (		NONCLAY REFRA 3297	CTORIES			
73	23 of 25	W/168.6	80.4	PROTECTIVE BARRIERS INC 350 WENTWORTH ST N HAMILTON ON L8L 5W3	SCT	
Established Plant Size (f Employmen	t²):	1997 0 8				
Details Description: SIC/NAICS Code:		FABRICATED RUBBER PRODUCTS, NOT ELSEWHERE CLASSIFIED 3069				
Description: SIC/NAICS (		CUT STONE AND STONE PRODUCTS 3281				
Description: SIC/NAICS Code:		MINERALS AND EARTHS, GROUND OR OTHERWISE TREATED 3295				
Description: SIC/NAICS Code:		SHEET METAL WO	ORK			
Description: SIC/NAICS Code:		CONSTRUCTION   5039	MATERIAL, NOT E	ELSEWHERE CLASSIFIED		
73	24 of 25	W/168.6	80.4	CURRIE PRODUCTS IN FRONT OF 350 WENTWORTH NORTH	SPL	

DB Number of Direction/ Elevation Site Map Key

Records Distance (m) (m)

> HAMILTON PLANT 350 WENTWORTH STREET NORTH HAMILTON CITY ON

Ref NO: 2334

Contaminant Code: Contaminant Name: Contaminant Quantity:

OTHER TRANSPORTATION ACCIDENT Incident Cause::

Incident Dt: 4/11/1988

Incident Reason:: MATERIAL FAILURE

CURRIE PRODUCT - RIPPED SADDLE TANK FROM TRUCK 250 L. DIESEL F. GROUND Incident Summary::

MOE Reported Dt: 4/11/1988

Environmental Impact:: NOT ANTICIPATED

Nature of Impact::

Receiving Medium:: SAC Action Class:

LAND / WATER

Sector Source Type:

16101 Site Municipality:

73 25 of 25 W/168.6 80.4 Protective Barriers Inc.

350 Wentworth Street North Hamilton ON L8L 5W3

**SPL** 

NPRI

Order No: 20161213053

3072-5ZPJJR Ref NO:

Contaminant Code: 14 Contaminant Name: **TAR** 

Contaminant Quantity:

Incident Cause::

Incident Dt: 6/6/2004

Incident Reason::

Incident Summary:: Protective Barriers Inc. - 1000 gal. tar

MOE Reported Dt: 6/6/2004 Environmental Impact:: Possible

Soil Contamination Nature of Impact::

Land Receiving Medium:: SAC Action Class: Spills Other Plant Sector Source Type: Site Municipality: Hamilton

**74** 1 of 21 ESE/171.9 79.8 Slater Steels

319 Sherman Avenue North P.O. Box 2943

**HAMILTON ON L8N 3P9** 

Longitude: -79.8356 NPRI #: 0000002161 1996 Year: 43.2619 Latitude:

--Details--

Units: tonnes

Air:

Water:

Substances Released: Ethylene glycol

Land:

Units: tonnes

Air: Water:

Molybdenum trioxide Substances Released:

Land:

DB Map Key Number of Direction/ Elevation Site Records Distance (m) (m)

Units: tonnes

Air: Water:

Arsenic (and its compounds) Substances Released:

Land:

Units: tonnes Water: Air: 6.769

Substances Released: Zinc (and its compounds)

Land:

tonnes Units:

Air: Water:

Substances Released: Cadmium (and its compounds)

.1

Land:

Units: tonnes

Air:

Water:

Substances Released: Chromium (and its compounds)

Land:

Units: tonnes

Air: Water:

Substances Released:

Copper (and its compounds)

Land:

Units: tonnes 1.959 Air:

Water:

Substances Released: Lead (and its compounds)

Land:

Units: tonnes

Air: Water:

Substances Released:

Manganese (and its compounds)

Land:

Units: tonnes

Air: Water:

Substances Released:

Nickel (and its compounds)

Land:

79.8 2 of 21 ESE/171.9 HAMILTON SPECIALTY BAR (2007) INC. 74

319 Sherman Avenue North Hamilton ON L8N3R5

Longitude: -79.8356 NPRI #: 0000002161 2008 Year: 43.2619 Latitude:

--Details--

Units: tonnes 66.5 Air: Water:

Nitrogen oxides (expressed as NO2) Substances Released:

Land:

209

**NPRI** 

Units: grams 4.649 Air:

Water:

Substances Released: Hexachlorobenzene

Land:

tonnes Units: Air: .002

Water:

Substances Released: Molybdenum trioxide

Land:

Units: kg

Air: Water:

Substances Released: Acenaphthylene - PAH

Land:

Units: tonnes 363 Air:

Water:

Substances Released: Carbon monoxide

Land:

Units: tonnes

Air: Water:

Sulphur dioxide Substances Released:

Land:

kg .754 Units: Air:

Water:

Substances Released: Arsenic (and its compounds)

Land:

kg 1.374 Units: Air:

Water:

Substances Released: Cadmium (and its compounds)

Land:

Units: tonnes .06 Air: Water:

Substances Released: Chromium (and its compounds)

Land:

Units: tonnes Air: .034

Water:

Substances Released: Copper (and its compounds)

Land:

Units: kg 280.624 Air: Water:

Substances Released: Lead (and its compounds)

Land:

Units: tonnes

Air: Water:

Substances Released:

Manganese (and its compounds)

Land:

Units: kg

Air: Water:

Substances Released: Mercury (and its compounds)

Land:

Units: tonnes Air: .003

Water:

Substances Released: Nickel (and its compounds)

Land:

Units: tonnes Air: 2.315

Water:

Substances Released: Zinc (and its compounds)

Land:

Units: g TEQ(ET) Air: .412792 Water:

Substances Released:

Dioxins and furans - total

Land:

Units: tonnes 20 Air:

Water:

PM - Total Particulate Matter Substances Released:

Land:

Units: tonnes Air: 16

Water:

Substances Released: PM10 - Particulate Matter <= 10 Microns

Land:

Units: tonnes 11.549 Air:

Water:

Substances Released: PM2.5 - Particulate Matter <= 2.5 Microns

Land:

Units: tonnes

Air: Water:

Substances Released: Volatile Organic Compounds (VOCs)

Land:

74 3 of 21 ESE/171.9 79.8 Slater Steels

319 Sherman Avenue North P.O. Box 2943

**NPRI** 

Order No: 20161213053

**HAMILTON ON L8N 3P9** 

Longitude: -79.8356 NPRI #: 0000002161 Year: 1997 Latitude: 43.2619

--Details--

Units: tonnes

Air:

Water:

Substances Released: Ethylene glycol

Land:

Units: tonnes Air:

Water:

Molybdenum trioxide Substances Released:

Land:

Units: tonnes

Air: Water:

Substances Released: Arsenic (and its compounds)

Land:

Units: tonnes

Air: Water:

Substances Released: Cadmium (and its compounds)

Land:

Units: tonnes

Air: Water:

Substances Released: Chromium (and its compounds)

Land:

Units: tonnes

Air: Water:

Substances Released: Copper (and its compounds)

Land:

Units: tonnes 1.955 Air:

Water:

Substances Released: Lead (and its compounds)

Land:

Units: tonnes Air:

Water:

Manganese (and its compounds) Substances Released:

Land:

Units: tonnes

Air: Water:

Substances Released:

Nickel (and its compounds)

Land:

Units: tonnes 6.766 Air:

Water:

Zinc (and its compounds) Substances Released:

Land: .1

> 4 of 21 79.8 **74** ESE/171.9

HAMILTON SPECIALTY BAR CORPORATION 319 Sherman Avenue North

Hamilton ON L8N3R5

Longitude: -79.8356 NPRI #: 0000002161 Year: 2010 Latitude: 43.2619

Order No: 20161213053

NPRI

--Details--

Units: tonnes Air: 40.4

Water:

Substances Released: Nitrogen oxides (expressed as NO2)

Land:

Units: grams Air: 4.7

Water:

Substances Released: Hexachlorobenzene

Land:

Units: tonnes

Air:

Water:

Substances Released: Molybdenum trioxide

Land:

Units: kg

Air: Water:

Substances Released: Acenaphthylene - PAH

Land:

Units: tonnes Air: 176

Water:

Substances Released: Carbon monoxide

Land:

Units: tonnes

Air: Water:

Substances Released: Vanadium (except when in an alloy) and its compounds

Land:

Units: tonnes

Air:

Water:

Substances Released: Sulphur dioxide Land:

Units: tonnes

Air: Water:

Substances Released: Calcium fluoride

Land:

Units: kg Air: 8.2

Water:

Substances Released: Arsenic (and its compounds)

Land:

**Units:** kg **Air:** 6.6

Water:

Substances Released: Cadmium (and its compounds)

Land:

Units: tonnes Air: .006

Water:

DB Number of Direction/ Elevation Site Map Key Records Distance (m)

Substances Released:

Chromium (and its compounds)

Land:

Units: tonnes Air: .034

Water:

Substances Released: Copper (and its compounds)

Land:

kg 433.8 Units: Air:

Water:

Lead (and its compounds) Substances Released:

Land:

Units: tonnes 1.1082 Air:

Water:

Manganese (and its compounds) Substances Released:

Land:

Units: kg

Air: Water:

Substances Released:

Mercury (and its compounds)

Land:

Units: tonnes Air: .012

Water:

Substances Released: Nickel (and its compounds)

Land:

Units: tonnes 1.4204 Air:

Water:

Substances Released: Zinc (and its compounds)

Land:

g TEQ(ET) Units: Air: .417

Water:

Substances Released: Dioxins and furans - total

Land:

Units: tonnes 40.406 Air:

Water:

PM - Total Particulate Matter Substances Released:

Land:

Units: tonnes Air: 37.303

Water:

PM10 - Particulate Matter <= 10 Microns Substances Released:

Land:

Units: tonnes Air: 27.3

Water:

PM2.5 - Particulate Matter <= 2.5 Microns Substances Released:

Land:

Units: tonnes

Air: Water:

Substances Released:

Volatile Organic Compounds (VOCs)

Land:

Hamilton Specialty Bar Corporation **74** 5 of 21 ESE/171.9 79.8 **NPRI** 319 Sherman Avenue North

Hamilton ON L8N3R5

Order No: 20161213053

Longitude: -79.8356 NPRI #: 0000002161 Year: 2014 Latitude: 43.2619

--Details--

Units: g TEQ(ET) Air: .1375 Water:

Dioxins and furans - total Substances Released:

Land:

Units: tonnes Air: 15.43

Water:

PM2.5 - Particulate Matter <= 2.5 Microns Substances Released:

Land:

Units: tonnes

Air: Water:

Substances Released: Copper (and its compounds)

Land:

Units: tonnes

Air: Water:

Substances Released: Vanadium (except when in an alloy) and its compounds

Land:

Units: tonnes Air: 21.376

Water:

Substances Released: PM10 - Particulate Matter <= 10 Microns

Land:

Units: tonnes

Air: Water:

Substances Released: Manganese (and its compounds)

Land:

Units: tonnes

Air: Water:

Substances Released: Cobalt (and its compounds)

Land:

Units: kg 3.37 Air:

Water:

Substances Released: Cadmium (and its compounds)

Land:

Units: tonnes

Air:

Water:

Substances Released: Nickel (and its compounds)

Land:

Units: tonnes Air: 489.59

Water:

Substances Released: Carbon monoxide

Land:

Units: tonnes

Air: Water:

Substances Released: Phosphorus (yellow or white)

Land:

**Units:** kg Air: 29.15

Water:

Substances Released: Lead (and its compounds)

Land:

Units: tonnes Air: 20.29

Water:

Substances Released: Nitrogen oxides (expressed as NO2)

Land:

Units: tonnes

Air:

Water:

Substances Released: Phosphorus (total)

Land:

Units: tonnes Air: 30.098

Water:

Substances Released: PM - Total Particulate Matter

Land:

Units: tonnes

Air:

Water:

Substances Released: Aluminum oxide (fibrous forms)

Land:

Units: tonnes

Air: Water:

Substances Released: Chromium (and its compounds)

Land:

Units: tonnes

Air:

Water:

Substances Released: Calcium fluoride

Land:

**Units:** kg .0123

Water:

Substances Released: Mercury (and its compounds)

Land:

Units: tonnes Air: .546

Water:

Substances Released: Zinc (and its compounds)

Land:

Units: grams
Air: 5.495

Water:

Substances Released: Hexachlorobenzene

Land:

Units: tonnes Air: 14.47

Water:

Substances Released: Sulphur dioxide

Land:

74 6 of 21 ESE/171.9 79.8 Slater Steels Inc.
319 Sherman Avenue North

HAMILTON ON L8N 3R9

 Longitude:
 -79.8356

 NPRI #:
 0000002161

 Year:
 2001

 Latitude:
 43.2619

--Details--Units:

Units: grams Air: 12.17

Water:

Substances Released: Hexachlorobenzene

Land:

Units: tonnes .011

Water:

Substances Released: Molybdenum trioxide

Land:

Units: tonnes

Air: Water:

Substances Released: Calcium fluoride

Land:

Units: tonnes Air: .049

Water:

Substances Released: Nickel (and its compounds)

Land:

Units: tonnes Air: 1.835

Water:

Substances Released: Zinc (and its compounds)

Land:

 Units:
 g TEQ(ET)

 Air:
 .174

Water:

Substances Released: Polychlorinated dibenzo-p-dioxins and polychlorinated dibenzofurans

Land:

Units: tonnes

DB Map Key Number of Direction/ Elevation Site Records Distance (m) (m) .011 Air: Water: Substances Released: Arsenic (and its compounds) Land: tonnes Units: Air: .005 Water: Substances Released: Cadmium (and its compounds) Land: Units: tonnes Air: .073 Water: Substances Released: Chromium (and its compounds) Land: Units: tonnes .001 Air: Water: Copper (and its compounds) Substances Released: Land: Units: tonnes Air: .076 Water: Substances Released: Lead (and its compounds) Land: Units: tonnes Air: .661 Water: Substances Released: Manganese (and its compounds) Land: Units: kg Air: .034 Water: Mercury (and its compounds) Substances Released: Land: **74** 7 of 21 ESE/171.9 79.8 Slater Steels, H.S.B. Division **NPRI** 319 Sherman Avenue North P.O. Box 2943 **HAMILTON ON L8N 3R5** Longitude: -79.8356 NPRI #: 0000002161 Year: 1995 Latitude: 43.2619 --Details--Units: tonnes 1.549 Air: Water:

Order No: 20161213053

Lead (and its compounds) Substances Released:

Land: .1

Units: tonnes Air: 1.2 Water:

Substances Released:

Manganese (and its compounds)

Units: tonnes

Air:

Water:

Substances Released: Nickel (and its compounds)

Land:

Units: tonnes Air: 6.755

Water:

Substances Released: Zinc (and its compounds)

Land:

Units: tonnes

Air: Water:

Substances Released:

Molybdenum trioxide

Land:

Units: tonnes

Air:

Water:

Substances Released: Chromium (and its compounds)

Land:

<u>74</u> 8 of 21 ESE/171.9 79.8 Slater Steels, H.S.B. Division 319 Sherman Avenue North P.O. Box 2943

**HAMILTON ON L8N 3P9** 

Longitude: -79.8356 NPRI #: 0000002161

 Year:
 1994

 Latitude:
 43.2619

--Details--

Units: tonnes

Air:

Water:

Substances Released: Molybdenum trioxide

Land:

Units: tonnes

Air: Water:

Substances Released: Chromium (and its compounds)

Land:

Units: tonnes Air: 1.206

Water:

Substances Released: Lead (and its compounds)

**Land:** .13

Units: tonnes Air: 1.099

Water:

Substances Released: Manganese (and its compounds)

**Land:** .13

Units: tonnes

Air: Water:

Substances Released: Nickel (and its compounds)

Land:

Units: tonnes Air: 7.1

Water:

Substances Released: Zinc (and its compounds)

Land:

9 of 21 ESE/171.9 79.8 HAMILTON SPECIALTY BAR (2007) INC. 74

319 Sherman Avenue North Hamilton ON L8N3R5

**NPRI** 

Order No: 20161213053

Longitude: -79.8356 NPRI #: 0000002161 2009 Year: 43.2619 Latitude:

--Details--

Units: tonnes Air: 67.2

Water:

Substances Released: Nitrogen oxides (expressed as NO2)

Land:

Units: grams Air: 4.698

Water:

Substances Released: Hexachlorobenzene

Land:

Units: tonnes Air: .002

Water:

Substances Released: Molybdenum trioxide

Land:

Units: kg

Air: Water:

Acenaphthylene - PAH Substances Released:

Land:

tonnes Units: 366 Air:

Water:

Substances Released: Carbon monoxide

Land:

Units: tonnes

Air:

Water:

Substances Released: Sulphur dioxide

Land:

kg .762 Units: Air:

Water:

Substances Released: Arsenic (and its compounds)

Land:

Units: kg Air: 1.389

Water:

Cadmium (and its compounds) Substances Released:

Land:

Units: tonnes .006 Air:

Water:

Chromium (and its compounds) Substances Released:

Land:

Units: tonnes Air: .034 Water:

Substances Released: Copper (and its compounds)

Land:

kg 283.61 Units: Air:

Water:

Substances Released: Lead (and its compounds)

Land:

Units: tonnes

Air: Water:

Substances Released: Manganese (and its compounds)

Land:

Units: kg

Air: Water:

Substances Released: Mercury (and its compounds)

Land:

Units: tonnes .003 Air:

Water:

Substances Released: Nickel (and its compounds)

Land:

Units: tonnes Air: 2.335

Water:

Substances Released: Zinc (and its compounds)

Land:

Units: g TEQ(ET) .417008 Air:

Water:

Substances Released: Dioxins and furans - total

Land:

Units: tonnes 20.099 Air:

Water:

Substances Released: PM - Total Particulate Matter

Land:

Units: tonnes Air: 16.255

Water:

Substances Released: PM10 - Particulate Matter <= 10 Microns

Land:

Units: tonnes Air: 11.673

Water:

Substances Released: PM2.5 - Particulate Matter <= 2.5 Microns

Order No: 20161213053

Land:

Units: tonnes

Air: Water:

Substances Released:

Land:

Volatile Organic Compounds (VOCs)

74 10 of 21 ESE/171.9 79.8

HAMILTON SPECIALTY BAR (2007) INC.

319 Sherman Avenue North Hamilton ON L8N3R5

**NPRI** 

Order No: 20161213053

Longitude: -79.8356 NPRI #: 0000002161 2007 Year: Latitude: 43.2619

--Details--

tonnes Units:

Land:

Substances Released: Nitrogen oxides (expressed as NO2)

Water:

38.9 Air:

Units: grams Land:

Substances Released: Hexachlorobenzene

Water: Air: 2.7

Units: tonnes

Land:

Substances Released: Molybdenum trioxide

Water: Air:

Units: kg

Land:

Substances Released:

Water:

Air:

Units: tonnes

Land:

Substances Released: Carbon monoxide

Water:

212 Air:

Units: tonnes

Land:

Substances Released: Sulphur dioxide

Water: Air:

Units: kg

Land:

Substances Released: Arsenic (and its compounds)

Water: Air:

.447 Units: kg

Land:

Cadmium (and its compounds) Substances Released:

Acenaphthylene - PAH

DB Map Key Number of Direction/ Elevation Site Records Distance (m) (m) Water: Air: .807 Units: tonnes Land: Chromium (and its compounds) Substances Released: Water: .035 Air: Units: tonnes Land: Substances Released: Copper (and its compounds) Water: .02 Air: Units: kg Land: Substances Released: Lead (and its compounds) Water: Air: 164.191 Units: tonnes Land: Substances Released: Manganese (and its compounds) Water: Air: Units: kg Land: Substances Released: Mercury (and its compounds) Water: Air: Units: tonnes Land: Substances Released: Zinc (and its compounds) Water: Air: 1.357 Units: g TEQ(ET) Land: Dioxins and furans - total Substances Released: Water: .241548 Air: Land: Substances Released: PM - Total Particulate Matter Water: 48.91 Air: Units: tonnes tonnes Units:

Air: 11.633

Water:

Substances Released: PM10 - Particulate Matter <= 10 Microns

Land:

Units: tonnes Air: 6.757

Water:

**Substances Released:** PM2.5 - Particulate Matter <= 2.5 Microns

Land:

Units: tonnes

Air: Water:

DB Map Key Number of Direction/ Elevation Site Records Distance (m) Substances Released: Volatile Organic Compounds (VOCs) Land: Units: tonnes Air: .002 Water: Substances Released: Nickel (and its compounds) Land: 74 11 of 21 ESE/171.9 79.8 HAMILTON SPECIALTY BAR **NPRI** 319 Sherman Avenue North Hamilton ON L8N3R5 -79.8356 Longitude: NPRI #: 0000002161 Year: 2004 43.2619 Latitude: --Details--Units: tonnes Air: Water: Nitrous oxide Substances Released: Land: Units: tonnes Air: 76.094 Water: Substances Released: Nitrogen oxides (expressed as NO2) Land: Units: grams 16.05 Air: Water: Substances Released: Hexachlorobenzene Land: Units: tonnes Air: Water:

Order No: 20161213053

Substances Released:

Carbon dioxide

Land:

Units: tonnes

Air: Water:

Substances Released: Molybdenum trioxide

Land:

Units: kg

Air:

Water: Substances Released:

Acenaphthylene - PAH

Land:

Units: tonnes Air: 451.9

Water:

Substances Released: Carbon monoxide

Land:

Units: tonnes

Air:

Water:

Substances Released: Sulphur dioxide

Land:

Units: tonnes

Air: Water:

Substances Released: Methane

Land:

Units: tonnes Air:

Water:

Substances Released:

HFC-134a Hydrofluorocarbon

Land:

kg 5.31 Units: Air:

Water:

Substances Released: Arsenic (and its compounds)

Land:

Units: kg 2.49 Air:

Water:

Cadmium (and its compounds) Substances Released:

Land:

tonnes Units: Air: .438

Water:

Substances Released: Chromium (and its compounds)

Land:

Units: tonnes Air: .063

Water:

Substances Released: Copper (and its compounds)

Land:

kg 45.74 Units: Air:

Water:

Substances Released: Lead (and its compounds)

Land:

Units: tonnes Air: .444

Water:

Substances Released: Manganese (and its compounds)

Land:

Units: kg

Air:

Water:

Substances Released: Mercury (and its compounds)

Land:

Units: tonnes

Air: Water:

Substances Released: Nickel (and its compounds)

Land:

Units: tonnes Air: 1.148

DB Map Key Number of Direction/ Elevation Site Records Distance (m) Water: Substances Released: Zinc (and its compounds) Land: Units: g TEQ(ET) .17 Air: Water: Dioxins and furans - total Substances Released: Land: Units: tonnes Air: 50.702 Water: Substances Released: PM - Total Particulate Matter Land: Units: tonnes Air: 23.615 Water: Substances Released: PM10 - Particulate Matter <= 10 Microns Land: Units: tonnes 16.687 Air: Water: Substances Released: PM2.5 - Particulate Matter <= 2.5 Microns Land: tonnes Units: Air: Water: Substances Released: Volatile Organic Compounds (VOCs) Land: 74 12 of 21 ESE/171.9 79.8 Slater Steels, H.S.B. Division **NPRI HAMILTON ON** Longitude: -79.8356 NPRI #: 0000002161 Year: 1993 43.2619 Latitude: --Details-tonnes Units: Air: 0 Water: 0 Substances Released: 0 Land: Units: tonnes Air: 0 Water: 0 Substances Released: 0 Land: Units: tonnes Air: 1.099 Water: Substances Released:

Order No: 20161213053

.13

tonnes

Land: Units:

Map Key	Number of Records	Direction/ Distance (m)	Elevation (m)	Site	DB		
Air:		7.051					
Water:		0					
Substances	Released:						
Land:		.13					
Units:		tonnes					
Air:		1.185					
Water:	Delegeed	0					
Substances Land:	Releasea:	.13					
Lanu.		. 13					
Units:		tonnes					
Air:		0					
Water:		0					
Substances	Released:						
Land:		0					
<u>74</u>	13 of 21	ESE/171.9	79.8	HAMILTON SPECIALTY BAR CORPORATION 319 Sherman Avenue North Hamilton ON L8N3R5	NPRI		
Longitude:		-79.8356					
NPRI #:		0000002161					
Year:		2012					
Latitude:		43.2619					
Details Units:		tonnes					
Air: Water:		100.77					
Substances Land:	Released:	Nitrogen oxides (ex	pressed as NO2)				
Units: Air: Water:		grams					
Substances Land:	Released:	Hexachlorobenzene	;				
Units: Air: Water:		tonnes					
Substances Land:	Released:	Aluminum oxide (fibrous forms)					
Units:		tonnes					
Air:		201.128					
Water:							
Substances Land:	Released:	Carbon monoxide					
Units: Air:		tonnes					
Water: Substances Land:	Released:	Vanadium (except when in an alloy) and its compounds					
Units: Air: Water:		tonnes 40.517					
water: Substances Land:	Released:	Sulphur dioxide					

Order No: 20161213053

Units: tonnes

Air:

Water:

Phosphorus (yellow or white) Substances Released:

Land:

Units: tonnes

Air:

Water:

Substances Released: Calcium fluoride

Land:

Units: kg

Air: Water:

Arsenic (and its compounds) Substances Released:

Land:

Units: kg

Air:

Water:

Substances Released: Cadmium (and its compounds)

Land:

Units: tonnes

Air: Water:

Substances Released:

Chromium (and its compounds)

Land:

Units: tonnes

Air:

Water:

Substances Released: Cobalt (and its compounds)

Land:

Units: tonnes

Air: Water:

Substances Released: Copper (and its compounds)

Land:

kg 65 Units:

Air: Water:

Substances Released:

Lead (and its compounds)

Land:

tonnes Units: Air: .0585

Water:

Substances Released: Manganese (and its compounds)

Land:

Units: kg 11.2 Air:

Water:

Substances Released: Mercury (and its compounds)

Land:

Units: tonnes

Air: Water:

Substances Released: Nickel (and its compounds)

Land:

228

DB Map Key Number of Direction/ Elevation Site Records Distance (m) (m) Units: tonnes Air: Water: Zinc (and its compounds) Substances Released:

Units: tonnes

Air: Water:

Land:

Substances Released:

Phosphorus (total) Land:

g TEQ(ET) Units: Air: .1188

Water:

Substances Released: Dioxins and furans - total

Land:

Units: tonnes Air: 40.005

Water:

Substances Released: PM - Total Particulate Matter

Land:

Units: tonnes 36.923 Air:

Water:

Substances Released: PM10 - Particulate Matter <= 10 Microns

Land:

Units: tonnes Air: 33.522

Water:

Substances Released:

PM2.5 - Particulate Matter <= 2.5 Microns

Land:

HAMILTON SPECIALTY BAR (2007) INC. **74** 14 of 21 ESE/171.9 79.8 **NPRI** 319 Sherman Avenue North

Hamilton ON L8N3R5

Order No: 20161213053

Longitude: -79.8356 NPRI #: 0000002161 2006 Year: Latitude: 43.2619

--Details--

tonnes Units: 83.62 Air:

Water:

Substances Released: Nitrogen oxides (expressed as NO2)

Land:

Units: grams Air: 7.3

Water:

Substances Released: Hexachlorobenzene

Land:

Units: tonnes

Air: Water:

Substances Released: Molybdenum trioxide

Land:

kg 11.6 Units: Air:

Water:

Substances Released: Acenaphthylene - PAH

Land:

tonnes Units: Air: 478

Water:

Substances Released: Carbon monoxide

Land:

Units: tonnes Air: 17.84

Water:

Substances Released: Sulphur dioxide

Land:

Units: kg 6.49 Air:

Water:

Substances Released: Arsenic (and its compounds)

Land:

Units: kg 3.1 Air:

Water:

Cadmium (and its compounds) Substances Released:

Land:

Units: tonnes Air: .44

Water:

Substances Released: Chromium (and its compounds)

Land:

Units: tonnes Air: .06

Water:

Substances Released: Copper (and its compounds)

Land:

Units: kg 46.19 Air: Water:

Substances Released: Lead (and its compounds)

Land:

Units: tonnes Air: .394

Water:

Substances Released: Manganese (and its compounds)

Land:

Units: kg

Air:

Water:

Substances Released: Mercury (and its compounds)

Land:

Units: tonnes Air: .029

Water:

Nickel (and its compounds) Substances Released:

Land:

Units: tonnes

Water: Air:

1.166

Substances Released:

Zinc (and its compounds)

Land:

 Units:
 g TEQ(ET)

 Air:
 .165

Water:

Substances Released: Dioxins and furans - total

Land:

Units: tonnes Air: 48.91

Water:

Substances Released: PM - Total Particulate Matter

Land:

Units: tonnes
Air: 28.42
Water:

Substances Released:

PM10 - Particulate Matter <= 10 Microns

Land:

Units: tonnes Air: 19.998

Water:

Substances Released: PM2.5 - Particulate Matter <= 2.5 Microns

Land:

Units: tonnes Air:

Water:

Substances Released: Volatile Organic Compounds (VOCs)

Land:

74 15 of 21 ESE/171.9 79.8 HAMILTON SPECIALTY BAR CORPORATION

319 Sherman Avenue North Hamilton ON L8N3R5 **NPRI** 

Order No: 20161213053

 Longitude:
 -79.8356

 NPRI #:
 0000002161

 Year:
 2011

 Latitude:
 43.2619

--Details--

 Units:
 tonnes

 Air:
 99.826

 Water:
 0

Substances Released: Nitrogen oxides (expressed as NO2)

Land:

 Units:
 grams

 Air:
 0

 Water:
 0

Substances Released: Hexachlorobenzene

Land:

 Units:
 tonnes

 Air:
 195.033

 Water:
 0

Substances Released: Carbon monoxide

Land: 0

 Units:
 tonnes

 Air:
 .0007

 Water:
 0

Substances Released: Vanadium (except when in an alloy) and its compounds

Land: 0

 Units:
 kg

 Air:
 .6446

 Water:
 0

Substances Released: Arsenic (and its compounds)

Land:

 Units:
 kg

 Air:
 1.7252

 Water:
 0

Substances Released: Cadmium (and its compounds)

Land: 0

 Units:
 tonnes

 Air:
 .0046

 Water:
 0

Substances Released: Chromium (and its compounds)

Land:

 Units:
 tonnes

 Air:
 .0038

 Water:
 0

Substances Released: Copper (and its compounds)

Land: 0

 Units:
 kg

 Air:
 62.974

 Water:
 0

Substances Released: Lead (and its compounds)

Land: 0

 Units:
 tonnes

 Air:
 0

 Water:
 0

Substances Released: Manganese (and its compounds)

Land: 0

 Units:
 kg

 Air:
 10.7577

 Water:
 0

Substances Released: Mercury (and its compounds)

Land:

 Units:
 tonnes

 Air:
 .0111

 Water:
 0

Substances Released: Nickel (and its compounds)

Land: 0

 Units:
 tonnes

 Air:
 .1379

 Water:
 0

Substances Released: Zinc (and its compounds)

Land:

 Units:
 g TEQ(ET)

 Air:
 .1145

 Water:
 0

Substances Released: Dioxins and furans - total

0 Land:

Units: tonnes 39.157 Air: Water:

PM - Total Particulate Matter Substances Released:

Land:

Units: tonnes Air: 36.167 0 Water:

Substances Released: PM10 - Particulate Matter <= 10 Microns

Land:

Units: tonnes Air: 32.763 Water:

Substances Released: PM2.5 - Particulate Matter <= 2.5 Microns

Land:

ESE/171.9 74 16 of 21 79.8 Hamilton Specialty Bar Corporation **NPRI** 319 Sherman Avenue North

Hamilton ON L8N3R5

Longitude: -79.8356 NPRI #: 0000002161 2013 Year: Latitude: 43.2619

--Details--

Units: tonnes Air: 94.9

Water:

Nitrogen oxides (expressed as NO2) Substances Released:

Land:

Units: grams

Air: Water:

Substances Released:

Hexachlorobenzene

Land:

Units: tonnes

Air: Water:

Substances Released: Aluminum oxide (fibrous forms)

Land:

Units: tonnes 184.6 Air:

Water:

Substances Released: Carbon monoxide

Land:

Units: tonnes

Air:

Water:

Substances Released: Vanadium (except when in an alloy) and its compounds

Land:

tonnes Units: Air: 37.285

Water:

Substances Released:

Land: Units:

tonnes

Sulphur dioxide

Air: .0173 Water: Substances Released: Phosphorus (yellow or white)

Land:

Units: tonnes

Air: Water:

Calcium fluoride Substances Released:

Land:

Units: kg

Air: Water:

Substances Released: Cadmium (and its compounds)

Land:

Units: tonnes

Air: Water:

Substances Released: Chromium (and its compounds)

Land:

Units: tonnes

Air: Water:

Substances Released: Cobalt (and its compounds)

Land:

Units: tonnes Air:

Water:

Substances Released:

Copper (and its compounds)

Land:

Units: kg 60.5 Air:

Water:

Lead (and its compounds) Substances Released:

Land:

Units: tonnes Air: .0561

Water:

Manganese (and its compounds) Substances Released:

Land:

Units: kg 10.3 Air:

Water:

Substances Released: Mercury (and its compounds)

Land:

Units: tonnes

Air: Water:

Substances Released:

Nickel (and its compounds)

Land:

Units: tonnes Air: .1379

Water:

Substances Released:

Zinc (and its compounds)

Land:

Units: tonnes

Air: Water:

Substances Released: Phosphorus (total)

Land:

 Units:
 g TEQ(ET)

 Air:
 .0307

Water:

Substances Released: Dioxins and furans - total

Land:

Units: tonnes Air: 38.056

Water:

Substances Released: PM - Total Particulate Matter

Land:

Units: tonnes 34.974

Water:

Substances Released: PM10 - Particulate Matter <= 10 Microns

Land:

Units: tonnes Air: 31.357

Water:

Substances Released: PM2.5 - Particulate Matter <= 2.5 Microns

Land:

74 17 of 21 ESE/171.9 79.8 SLATER STEELS INC NPRI

319 Sherman Avenue North Hamilton ON L8N 3R9

Order No: 20161213053

 Longitude:
 -79.8356

 NPRI #:
 0000002161

 Year:
 2002

 Latitude:
 43.2619

--Details--

Units: tonnes Air: 139.62

Water:

Substances Released: Nitrogen oxides (expressed as NO2)

Land:

Units: grams Air: 21.4

Water:

Substances Released: Hexachlorobenzene

Land:

Units: tonnes Air: .008

Water:

Substances Released: Molybdenum trioxide

Land:

Units: tonnes Air: 625.42

Water:

Substances Released: Carbon monoxide

Land:

Units: tonnes Air: 19.65

Water:

Substances Released: Sulphur dioxide

Land:

**Units:** kg **Air:** 10.87

Water:

Substances Released: Arsenic (and its compounds)

Land:

**Units:** kg **Air:** 4.93

Water:

**Substances Released:** Cadmium (and its compounds)

Land:

Units: tonnes Air: .073

Water:

Substances Released: Chromium (and its compounds)

Land:

Units: tonnes Air: .095

Water:

Substances Released: Copper (and its compounds)

Land:

**Units:** kg **Air:** 158.98

Water:

Substances Released: Lead (and its compounds)

Land:

Units: tonnes Air: .605

Water:

Substances Released: Manganese (and its compounds)

Land:

**Units:** kg Air: .03

Water:

Substances Released: Mercury (and its compounds)

Land:

Units: tonnes Air: .05

Water:

Substances Released: Nickel (and its compounds)

Land:

Units: tonnes Air: 1.496

Water:

Substances Released: Zinc (and its compounds)

Land:

 Units:
 g TEQ(ET)

 Air:
 .175

Water:

Substances Released: Dioxins and furans - total

Land:

Units: tonnes Air: 59.98

Water:

PM - Total Particulate Matter Substances Released:

Land:

Units: tonnes Air: 31.22

Water:

Substances Released: PM10 - Particulate Matter <= 10 Microns

Land:

Units: tonnes Air: 22.15

Water:

Substances Released: PM2.5 - Particulate Matter <= 2.5 Microns

Land:

Units: tonnes .24 Air:

Water:

Substances Released: Volatile Organic Compounds (VOCs)

Land:

18 of 21 ESE/171.9 79.8 74 Slater Steels **NPRI** 

319 Sherman Avenue North P.O. Box 2943 **HAMILTON ON L8N 3P9** 

-79.8356 Longitude: NPRI #: 0000002161 1998 Year: Latitude: 43.2619

--Details--

Units: tonnes

Air: Water:

Nickel (and its compounds) Substances Released:

Land:

Units: tonnes Air:

Water:

Zinc (and its compounds) Substances Released:

Land:

Units: tonnes

Air: Water:

Substances Released: Molybdenum trioxide

Land:

Units: tonnes

Air:

Water:

Substances Released: Arsenic (and its compounds)

Land:

Units: tonnes

Air: Water:

Substances Released: Cadmium (and its compounds)

Land:

tonnes Units:

Air: Water:

Substances Released: Chromium (and its compounds)

Land:

Units: tonnes

Air: Water:

Substances Released:

Copper (and its compounds)

Land:

Units: tonnes 1.485 Air:

Water:

Lead (and its compounds) Substances Released: Land: .1

Units: tonnes Air: 2.768

Water:

Substances Released: Manganese (and its compounds)

Land:

74 19 of 21 ESE/171.9 79.8 HAMILTON SPECIALTY BAR

319 Sherman Avenue North Hamilton ON L8N3R5

Longitude: -79.8356 NPRI #: 0000002161 Year: 2005 43.2619 Latitude:

--Details--

Units: tonnes Air: 91.042

Water:

Substances Released: Nitrogen oxides (expressed as NO2)

Land:

grams Units: Air: 8

Water:

Substances Released: Hexachlorobenzene

Land:

Units: tonnes

Air: Water:

Substances Released: Molybdenum trioxide

Land:

Units: kg 12.88 Air:

Water: Substances Released:

Acenaphthylene - PAH

**NPRI** 

Units: tonnes Air: 518

Water:

Carbon monoxide Substances Released:

Land:

Units: tonnes Air: 19.447

Water:

Substances Released: Sulphur dioxide

Land:

kg 7.07 Units: Air:

Water:

Arsenic (and its compounds) Substances Released:

Land:

Units: kg Air: 3.4

Water:

Substances Released: Cadmium (and its compounds)

Land:

Units: tonnes .065 Air:

Water:

Substances Released: Copper (and its compounds)

Land:

Units: kg 50.3 Air:

Water:

Substances Released: Lead (and its compounds)

Land:

Units: tonnes Air: .441

Water:

Substances Released: Manganese (and its compounds)

Land:

Units: kg

Air: Water:

Substances Released: Mercury (and its compounds)

Land:

Units: tonnes

Air: Water:

Substances Released: Nickel (and its compounds)

Land:

Units: tonnes Air: 1.266 Water:

Substances Released:

Zinc (and its compounds)

Land:

g TEQ(ET) Units: .18 Air:

Water:

Substances Released: Dioxins and furans - total

Land:

DB Map Key Number of Direction/ Elevation Site Records Distance (m) (m) Units: tonnes Air: 52.27 Water: PM - Total Particulate Matter Substances Released: Land: Units: tonnes 30.67 Air: Water: Substances Released: PM10 - Particulate Matter <= 10 Microns Land: tonnes Units: Air: 21.852 Water: PM2.5 - Particulate Matter <= 2.5 Microns Substances Released: Land: Units: tonnes Air: Water: Substances Released: Volatile Organic Compounds (VOCs) Land: Units: tonnes .474 Air: Water: Substances Released: Chromium (and its compounds) Land: ESE/171.9 79.8 Slater Steels Inc. 74 20 of 21 **NPRI** 319 Sherman Avenue North **HAMILTON ON L8N 3R9** Longitude: -79.8356 NPRI #: 0000002161 2000 Year: Latitude: 43.2619 --Details--Units: grams Air: Water: Substances Released: Hexachlorobenzene Land: Units: tonnes .025 Air: Water: Substances Released: Molybdenum trioxide Land: Units: kg Air: .186 Water:

Order No: 20161213053

tonnes .012

Mercury (and its compounds)

Nickel (and its compounds)

Land: Units:

Air: Water:

Land:

Substances Released:

Substances Released:

Units: tonnes Air: 11.197

Water:

Substances Released: Zinc (and its compounds)

Land:

g TEQ(ET) Units: Air: .454 Water:

Substances Released:

Polychlorinated dibenzo-p-dioxins and polychlorinated dibenzofurans

Land:

Units: tonnes

Air: Water:

Substances Released:

Calcium fluoride

Land:

Units: tonnes Air: .007

Water:

Substances Released: Arsenic (and its compounds)

Land:

tonnes Units: .005 Air:

Water:

Cadmium (and its compounds) Substances Released:

Land:

Units: tonnes Air: .29

Water:

Land:

Substances Released: Chromium (and its compounds)

Units: tonnes Air: .136

Water:

Substances Released: Copper (and its compounds)

Land:

Units: tonnes .723 Air:

Water:

Substances Released: Lead (and its compounds)

Land:

Units: tonnes Air: 5.206

Water:

Substances Released: Manganese (and its compounds)

Land:

21 of 21 79.8 74 ESE/171.9 Slater Steels Inc.

319 Sherman Avenue North **HAMILTON ON L8N 3R9** 

Longitude: -79.8356 NPRI #: 0000002161 Year: 1999 43.2619 Latitude:

NPRI

--Details--

Units: tonnes

Air: Water:

Substances Released: Cadmium (and its compounds)

Land:

Units: tonnes Air:

Water:

Chromium (and its compounds) Substances Released:

Land:

Units: tonnes

Air: Water:

Substances Released: Copper (and its compounds)

Land:

Units: tonnes .756 Air:

Water:

Lead (and its compounds) Substances Released:

Land:

Units: tonnes 4.149 Air:

Water:

Substances Released: Manganese (and its compounds)

Land:

Units: tonnes

Air: Water:

Substances Released: Nickel (and its compounds)

Land:

Units: tonnes 11.828 Air:

Water:

Substances Released: Zinc (and its compounds)

Land:

tonnes Units: Air:

Water:

Substances Released: Molybdenum trioxide

Land:

Units: tonnes

Air:

Water:

Substances Released: Calcium fluoride

Land:

Units: tonnes

Air: Water:

Arsenic (and its compounds) Substances Released:

Land:

R. DENNINGER LTD. 1 of 6 NNW/174.9 79.8 **75** 55 Brant Street

GEN

DB Map Key Number of Direction/ Elevation Site Records

Distance (m) (m)

PO Box Num:

Status: Country:

Generator #: ON1963400 2010 Approval Yrs:: SIC Code: 311990

SIC Description: All Other Food Manufacturing

--Details--

Waste Code: 252

Waste Description: WASTE OILS & LUBRICANTS

R. DENNINGER LTD. **75** 2 of 6 NNW/174.9 79.8

55 BRANT STREET **HAMILTON ON L8L 4C7**  **GEN** 

Order No: 20161213053

Hamilton ON L8L 4C7

PO Box Num:

Status: Country:

Generator #: ON1963400

Approval Yrs:: 94,95,96,97,98,99,00,01,02,03,04

SIC Code: 1011

SIC Description: MEAT & MEAT PRODUCTS

--Details--

Waste Code: 252

WASTE OILS & LUBRICANTS Waste Description:

NNW/174.9 R. DENNINGER LTD. 3 of 6 79.8 **75** GEN

55 Brant Street Hamilton ON L8L 4C7

PO Box Num:

Status: Country:

Generator #: ON1963400 Approval Yrs:: 2011 311990 SIC Code:

SIC Description: All Other Food Manufacturing

--Details--

Waste Code: 252

Waste Description: WASTE OILS & LUBRICANTS

R. DENNINGER LTD. 4 of 6 NNW/174.9 79.8 **75** GEN

55 Brant Street Hamilton ON L8L 4C7

PO Box Num:

Status: Country:

ON1963400 Generator #: As of May 2015 Approval Yrs::

SIC Code: SIC Description:

--Details--

Waste Code: 252

Waste Description: Waste crankcase oils and lubricants

75 5 of 6 NNW/174.9 79.8 R. DENNINGER LTD.
55 Brant Street GEN

PO Box Num: Status:

 Country:
 Generator #:
 ON1963400

 Approval Yrs::
 2012

 SIC Code:
 311990

SIC Description: All Other Food Manufacturing

--Details--

Waste Code: 252

Waste Description: WASTE OILS & LUBRICANTS

75 6 of 6 NNW/174.9 79.8 Denninger Ltd. 55 Brant St

Hamilton ON L8L 4C7

Hamilton ON L8L 6C2

**GEN** 

Order No: 20161213053

Hamilton ON L8L 4C7

Established: 01-AUG-54

Plant Size (ft²): Employment:

--Details-
Description: Animal (except Poultry) Slaughtering

SIC/NAICS Code: 311611

**Description:** All Other Food Manufacturing

SIC/NAICS Code: 311990

**Description:** Rendering and Meat Processing from Carcasses

SIC/NAICS Code: 311614

1 of 1

N/174.9 79.8 Holaco Installations Ltd. 17 McKinstry St

PO Box Num:

76

Status: Country: Generator #:

 Generator #:
 ON9922862

 Approval Yrs::
 05

 SIC Code:
 238299

SIC Description: All Other Building Equipment Contractors

--Details--

Waste Code: 251

Waste Description: OIL SKIMMINGS & SLUDGES

Map Key	Number of	Direction/	Elevation	Site	DB
	Records	Distance (m)	(m)		

79.8 77 1 of 1 NNE/177.6 **WWIS** ON

Well ID: 6804326

Construction Date:: Primary Water Use:: Domestic Sec. Water Use::

Final Well Status:: Water Supply Specific Capacity:: Municipality: HAMILTON CITY County: WENTWORTH

**Bore Hole Information** 

Bore Hole ID: 10481787 DP2BR: 10 Code OB: Code OB Description: Bedrock

Open Hole:

Date Completed: 21-JUN-60

Remarks: Zone: East 83: 594377.3 North 83: 4791046 **UTMRC**:

**UTMRC** Description: margin of error: 100 m - 300 m

Location Method:

Org CS:

80.08 Elevation:

Elevrc: Elevrc Description: Location Source Date:

**Source Revision Comment:** Improvement Location Source: Improvement Location Method:

Supplier Comment: Spatial Status:

Overburden and Bedrock

Materials Interval

932676139 Formation ID: Layer: General Color: **BROWN** Most Common Material: CLAY

Other Materials: Other Materials:

0 Formation Top Depth: Formation End Depth: 10 Formation End Depth UOM: ft

Formation ID: 932676140

Layer:

General Color:

LIMESTONE Most Common Material:

Other Materials: Other Materials:

Formation Top Depth: 10 Formation End Depth: 24 Formation End Depth UOM: ft

Method of Construction & Well

Use

966804326 **Method Construction ID: Method Construction Code:** 

Lot:

Concession: Concession Name: Easting NAD83:: Northing NAD83:: Zone:: UTM Reliability::

Order No: 20161213053

Map Key	Number of Records	Direction/ Distance (m)	Elevation (m)	Site	DB
Method Cons Other Method	truction:   Construction:	Cable Tool			
 Pipe Informat	ion				
Pipe ID: Casing Numb Comment: Alt Name:	er:	 11030357 1			
Construction	Record - Casing				
Casing ID: Layer: Open Hole or	Material:	930787220 1 STEEL			
Depth From: Depth To: Casing Diame Casing Diame	eter UOM:	10 6 inch			
Casing Depth  Casing ID: Layer:	UOM:	ft  930787221 2			
Open Hole or Depth From: Depth To:	Material:	OPEN HOLE			
Casing Diame Casing Diame Casing Depth	eter UOM:	6 inch ft 			
Well Yield Te	sting				
Pump Test ID Pump Set At:		996804326			
	fter Pumping: ed Pump Depth:	14 15			
Pumping Rate Flowing Rate Recommende		5 3			
Levels UOM: Rate UOM:	After Test Code:	ft GPM 1			
Water State A Pumping Tes Pumping Dur	fter Test: t Method:	CLEAR 1 1			
Pumping Dur Flowing: 	ation MIN:	0 N 			
Water Details					
Water ID: Layer: Kind Code:		933972933 1 1			
Kind: Water Found Water Found		FRESH 24 ft 			
<u>78</u>	1 of 13	NW/180.1	79.8	Ontario Orthotic Lab Inc. 42 Niagara St Hamilton ON L8L 6A2	EBR

Company Name:

Map Key	Number of Records	Direction/ Distance (m)	Elevation (m)	Site	DB
Year: Notice Date: EBR Registry		2012			
Ministry Ref.	No.:	0139-8P5SUE			
Notice Type:		Instrument Proposa		noo Approval (project type: cir)	
Instrument T Proposal Date		January 10, 2012	nronmental Compila	nce Approval (project type: air)	
Location:		42 Niagara Street H			
Proponent A	ddress:	42 Niagara Street H	amilton Ontario Can	ada L8L 6A2	
<u>78</u>	2 of 13	NW/180.1	79.8	Ontario Orthotic Lab Inc. 42 Niagara Street Hamilton ON L8L 6A2	EBR
Company Na	ame:				
Year:		2007			
Notice Date: EBR Registry		010-1365			
Ministry Ref.		0336-74RJGR			
Notice Type:		Instrument Proposa	l		
Instrument T		Approval for dischar	ge into the natural e	nvironment other than water (i.e. Air) - EPA s. 9	
Proposal Date Location:	te:	42 Niagara Street H	amilton I 8I 6A2		
Proponent A	ddress:		amilton Ontario Car	nada L8L 6A2	
<u>78</u>	3 of 13	NW/180.1	79.8	Ontario Orthotic Lab Inc. 42 Niagara Street Hamilton ON	ECA
Record Type	):				
Full Address	s:	42 Niagara Street H	amilton, Ontario		
CofA Numbe	er:	5470-9EWMTG			
Date: Status:		12/3/14 Approved			
Project Type	:	Air/Noise			
<u>78</u>	4 of 13	NW/180.1	79.8	42 Niagara Street	EHS
				Hamilton ON L8L 6A2	2.70
Postal Code: City: Address2: Address1: Provstate:	:				
Order No.:		20100517031			
Addit. Info O			d/or Site Plans; Aeria	al Photos; City Directory; Topographic Maps	
Report Date:		5/27/2010 Standard Report			
Report Type: Search Radio		0.25			
<u>78</u>	5 of 13	NW/180.1	79.8	ONTARIO ORTHOTIC LAB INC.	GEN
				42 NIAGARA ST (rear dock door) HAMILTON ON L8L 6A2	
PO Box Num	):				
Status:					
Country: Generator #:		ON3163409			
Generator #:		ON3163498			

Order No: 20161213053

Number of Direction/ Elevation Site DB Map Key

Approval Yrs:: As of May 2015

SIC Code: SIC Description:

--Details--

213 Waste Code:

Records

Waste Description: Petroleum distillates

Waste Code: 146

Waste Description: Other specified inorganic sludges, slurries or solids

Distance (m)

(m)

Waste Code:

Waste Description: Aromatic solvents and residues

Waste Code: 265

Waste Description: Graphic arts wastes

78 6 of 13 NW/180.1 79.8 ONTARIO ORTHOTIC LAB INC. **GEN** 42 NIAGARA ST (rear dock door)

**HAMILTON ON L8L 6A2** 

PO Box Num:

Status:

Country:

Generator #: ON3163498 Approval Yrs:: 2011 339110 SIC Code:

SIC Description: Medical Equipment and Supplies Manufacturing

--Details--

Waste Code: 241

HALOGENATED SOLVENTS Waste Description:

Waste Code:

OTHER SPECIFIED INORGANICS Waste Description:

Waste Code: 213

Waste Description: PETROLEUM DISTILLATES

Waste Code: 211

Waste Description: AROMATIC SOLVENTS

78 7 of 13 NW/180.1 79.8 ONTARIO ORTHOTIC LAB INC. **GEN** 42 NIAGARA ST (rear dock door)

**HAMILTON ON L'8L6A2** 

Order No: 20161213053

PO Box Num:

Registered Status: Country: Canada ON3163498 Generator #: Approval Yrs:: As of Sep 2016

SIC Code: SIC Description:

--Details--

Waste Code:

Other specified inorganic sludges, slurries or solids Waste Description:

213 L Waste Code:

Waste Description: Petroleum distillates Map Key Number of Direction/ Elevation Site DB
Records Distance (m) (m)

Waste Code: 213 I

Waste Description: Petroleum distillates

Waste Code: 211 H

Waste Description: Aromatic solvents and residues

Waste Code: 265 L

Waste Description: Graphic arts wastes

Waste Code: 265 l

Waste Description: Graphic arts wastes

 78
 8 of 13
 NW/180.1
 79.8
 ONTARIO ORTHOTIC LAB INC.
 GEN

 42 NIAGARA ST (rear dock door)
 42 NIAGARA ST (rear dock door)
 GEN

**HAMILTON ON L8L 6A2** 

PO Box Num: Status:

Status: Country:

 Generator #:
 ON3163498

 Approval Yrs::
 2009

 SIC Code:
 339110

SIC Description: Medical Equipment and Supplies Manufacturing

--Details--

Waste Code: 211

Waste Description: AROMATIC SOLVENTS

Waste Code: 213

Waste Description: PETROLEUM DISTILLATES

Waste Code: 241

Waste Description: HALOGENATED SOLVENTS

78 9 of 13 NW/180.1 79.8 ONTARIO ORTHOTIC LAB INC.

42 NIAGARA ST (rear dock door)

**GEN** 

Order No: 20161213053

HAMILTON ON L8L 6A2

PO Box Num:

Status:

Country:

 Generator #:
 ON3163498

 Approval Yrs::
 2010

 SIC Code:
 339110

SIC Description: Medical Equipment and Supplies Manufacturing

--Details--

Waste Code: 146

Waste Description: OTHER SPECIFIED INORGANICS

Waste Code: 211

Waste Description: AROMATIC SOLVENTS

Waste Code: 213

Waste Description: PETROLEUM DISTILLATES

Waste Code: 241

Waste Description: HALOGENATED SOLVENTS

Map Key Number of Direction/ Elevation Site DB Records Distance (m) (m) 10 of 13 NW/180.1 79.8 ONTARIO ORTHOTIC LAB INC. 78 **GEN** 42 NIAGARA ST (rear dock door)

**HAMILTON ON L8L 6A2** 

PO Box Num: Status:

 Country:

 Generator #:
 ON3163498

 Approval Yrs::
 06,07,08

 SIC Code:
 339110

SIC Description: Medical Equipment and Supplies Manufacturing

--Details--

Waste Code: 211

Waste Description: AROMATIC SOLVENTS

Waste Code: 213

Waste Description: PETROLEUM DISTILLATES

Waste Code: 241

Waste Description: HALOGENATED SOLVENTS

78 11 of 13 NW/180.1 79.8 ONTARIO ORTHOTIC LAB INC.
42 NIAGARA ST (rear dock door)

HAMILTON ON

PO Box Num: Status: Country:

 Generator #:
 ON3163498

 Approval Yrs::
 2013

 SIC Code:
 339110

SIC Description: MEDICAL EQUIPMENT AND SUPPLIES MANUFACTURING

--Details--

Waste Code: 265

Waste Description: GRAPHIC ART WASTES

Waste Code: 146

Waste Description: OTHER SPECIFIED INORGANICS

Waste Code: 211

Waste Description: AROMATIC SOLVENTS

Waste Code: 241

Waste Description: HALOGENATED SOLVENTS

Waste Code: 213

Waste Description: PETROLEUM DISTILLATES

78 12 of 13 NW/180.1 79.8 ONTARIO ORTHOTIC LAB INC.
42 NIAGARA ST (rear dock door)

HAMILTON ON L8L 6A2

Order No: 20161213053

PO Box Num: Status: Country:

 Generator #:
 ON3163498

 Approval Yrs::
 2012

 SIC Code:
 339110

Map Key Number of Direction/ Elevation Site DB Records Distance (m) (m)

SIC Description: Medical Equipment and Supplies Manufacturing

--Details--

Waste Code: 211

Waste Description: AROMATIC SOLVENTS

Waste Code: 24

Waste Description: HALOGENATED SOLVENTS

Waste Code: 146

Waste Description: OTHER SPECIFIED INORGANICS

Waste Code: 213

Waste Description: PETROLEUM DISTILLATES

78 13 of 13 NW/180.1 79.8 GENERAL CABLE CORPORATION

42 NIAGARA ST HAMILTON ON L8L 6A2 VAR

Order No: 20161213053

Incident Number:009533770-001Status:Variance ApprovedTask Name:FS-Variance Review

Attribute: Abandon UST

79 1 of 2 NNW/180.9 79.8 R. DENNINGER LTD.
55 Brant Street GEN

Hamilton ON L8L 4C7

PO Box Num:

Status:RegisteredCountry:CanadaGenerator #:ON1963400Approval Yrs::As of Sep 2016

SIC Code: SIC Description:

<u>--Details--</u> Waste Code: 252 L

Waste Description: Waste crankcase oils and lubricants

79 2 of 2 NNW/180.9 79.8 R. DENNINGER LTD. 55 Brant Street GEN

Hamilton ON

PO Box Num: Status:

 Country:
 ON1963400

 Approval Yrs::
 2013

**SIC Code:** 311990

SIC Description: ALL OTHER FOOD MANUFACTURING

--Details--

Waste Code: 252

Waste Description: WASTE OILS & LUBRICANTS

Мар Кеу	Number of Records	Direction/ Distance (m)	Elevation (m)	Site	DB
80	1 of 45	E/181.6	79.8	PHILIP ENTERPRISES INC. 237 BRANT ST. HAMILTON CITY ON L8L 4E1	CA
Certificate #	:	8-2155-85-000			
Application	Year:	85			
Issue Date:		1/11/90 Industrial air			
Approval Ty <sub>l</sub> Status:	pe:	Application Cancell	ed		
Application	Туре:	11			
Client Name					
Client Addre Client City::					
Client Posta					
Project Desc	cription::				
Contaminant Emission Co					
Limssion oc	ma oi				
<u>80</u>	2 of 45	E/181.6	79.8	PHILIP ENTERPRISES INC. 237 BRANT ST., YARD #1 HAMILTON CITY ON L8L 4E1	CA
Certificate #	:	4-0066-94-			
Application	Year:	94			
Issue Date:		8/16/1994 Industrial wastewat	0.5		
Approval Ty <sub>l</sub> Status:	pe:	Cancelled	ei		
Application	Туре:				
Client Name					
Client Addre					
Client Posta					
Project Desc		INDOOR OPER. &	S-WATER MANA	GEMENT PLAN	
Contaminant Emission Co					
<u>80</u>	3 of 45	E/181.6	79.8	PHILIP ENVIRONMENTAL GROUP	 CA
				237 BRANT STREET HAMILTON CITY ON L8L 4E1	
Certificate #		8-2149-91-			
Application	Year:	91			
Issue Date: Approval Ty	ne.	12/4/1991 Industrial air			
Status:	pe.	Approved			
Application					
Client Name					
Client Addre					
Client Posta					
Project Desc		CONSTRUCT REC			
Contaminant Emission Co		Suspended Particul			
Emission Co	ontroi::	Baghouse (Incl Ver	ıt Fii.), impingeme	ян Зерагают,	
80	4 of 45	E/181.6	79.8	237 Brant Street Hamilton ON L8L 4E1	CA
Certificate #	:	8-2149-91-006			
Application		02			
Issue Date:		1/21/02			
Approval Ty	pe:	Industrial air			

Order No: 20161213053

DB Number of Direction/ Elevation Site Map Key Records Distance (m) (m)

Status: Approved Application Type: Revocation

Philip Enterprises Inc. operating as Philip Environmental Group Client Name::

Client Address:: P.O. Box 423, Depot 1

Client City:: Hamilton L8L 7W2 Client Postal Code:: Project Description:: Revocation

Contaminants:: **Emission Control::** 

> E/181.6 79.8 **Newalta Corporation** 80 5 of 45 **EBR** 237 Brant Street

**HAMILTON ON L8L 4E3** 

Company Name:

Year: 2013

Notice Date: EBR Registry No.: 012-0499 Ministry Ref. No.: 2312-9BQPV7 Instrument Proposal Notice Type:

Instrument Type: (EPA Part II.1) - Environmental Compliance Approval (project type: waste)

Proposal Date: November 22, 2013

Location: 237 Brant Street Hamilton L8L 4E3 CITY OF HAMILTON 1100 Burloak Drive, 200, Burlington Ontario, Canada L7L 6B2 Proponent Address:

80 6 of 45 E/181.6 79.8 237 Brant Street **EHS** Hamilton ON L8L 4C7

Postal Code: City:

Address2: Address1: Provstate:

Order No.: 20100324025

Addit. Info Ordered::

3/25/2010 Report Date: Report Type: Site Report Search Radius (km): 0.25

80 7 of 45 E/181.6 79.8 REVOLUTION LANDFILL ACQUISITION GP INC **GEN** 237 BRANT STREET

HAMILTON ON L8L 4E1

Order No: 20161213053

PO Box Num: Status:

Registered Country: Canada ON0627200 Generator #: Approval Yrs:: As of Sep 2016

SIC Code: SIC Description:

--Details--

Waste Code:

Waste Description: Other specified inorganic sludges, slurries or solids

Waste Code: 150 L

Inert organic wastes Waste Description:

Number of Direction/ Elevation Site DB Map Key Records Distance (m) (m) 79.8 PHILIP ENTERPRISES INC. 80 8 of 45 E/181.6 **GEN** 237 BRANT ST. C/O 52 IMPERIAL ST. **HAMILTON ON L8L 4E1** 

PO Box Num: Status: Country:

 Generator #:
 ON0627200

 Approval Yrs::
 89,90

 SIC Code:
 4999

SIC Description: OTHER UTILITY IND.

--Details--

Waste Code: 122

Waste Description: ALKALINE WASTES - OTHER METALS

Waste Code: 132

Waste Description: NEUTRALIZED WASTES - OTHER METALS

Waste Code: 143

Waste Description: STEEL MAKING RESIDUES

Waste Description: PAINT/PIGMENT/COATING RESIDUES

Waste Code: 145

Waste Code: 146

Waste Description: OTHER SPECIFIED INORGANICS

Waste Code: 150

Waste Description: INERT INORGANIC WASTES

Waste Code: 213

Waste Description: PETROLEUM DISTILLATES

Waste Code: 221

Waste Description: LIGHT FUELS

Waste Code: 222

Waste Description: HEAVY FUELS

Waste Code: 252

Waste Description: WASTE OILS & LUBRICANTS

Waste Code: 262

Waste Description: DETERGENTS/SOAPS

80 9 of 45 E/181.6 79.8 REVOLUTION LANDFILL ACQUISITION GP INC 237 BRANT STREET

HAMILTON ON L8L 4E1

Order No: 20161213053

PO Box Num: Status:

Country: Generator #:

 Generator #:
 ON0627200

 Approval Yrs::
 As of May 2015

SIC Code: SIC Description:

--Details--

Waste Code: 150

Waste Description: Inert organic wastes

Map Key Number of Direction/ Elevation Site DB

Records Distance (m) (m)

80 10 of 45 E/181.6 79.8 PHILIP ENTERPRISES INC. 237 BRANT ST.

237 BRANT ST.
HAMILTON ON L8L 4E1

Order No: 20161213053

PO Box Num: Status:

 Country:

 Generator #:
 ON0627200

 Approval Yrs::
 86,87,88

 SIC Code:
 4999

SIC Description: OTHER UTILITY IND.

--Details--

Waste Code: 143

Waste Description: STEEL MAKING RESIDUES

Waste Code: 146

Waste Description: OTHER SPECIFIED INORGANICS

Waste Code: 213

Waste Description: PETROLEUM DISTILLATES

80 11 of 45 E/181.6 79.8 NEWALTA CORPORATION GEN
237 BRANT STREET
HAMILTON ON L8L 4E1

PO Box Num: Status: Country:

 Generator #:
 ON0627200

 Approval Yrs::
 07,08

 SIC Code:
 562210

SIC Description: Waste Treatment and Disposal

--Details--

Waste Code: 122

Waste Description: ALKALINE WASTES - OTHER METALS

Waste Code: 132

Waste Description: NEUTRALIZED WASTES - OTHER METALS

Waste Code: 143

Waste Description: STEEL MAKING RESIDUES

Waste Code: 145

Waste Description: PAINT/PIGMENT/COATING RESIDUES

Waste Code: 146

Waste Description: OTHER SPECIFIED INORGANICS

Waste Code: 150

Waste Description: INERT INORGANIC WASTES

Waste Code: 213

Waste Description: PETROLEUM DISTILLATES

Waste Code: 221

Waste Description: LIGHT FUELS

Waste Code: 222

Waste Description: HEAVY FUELS

Map Key Number of Direction/ Elevation Site DB

Waste Code: 243
Waste Description: PCB'S

Waste Code: 252

Records

Waste Description: WASTE OILS & LUBRICANTS

Distance (m)

(m)

Waste Code: 262

Waste Description: DETERGENTS/SOAPS

Waste Code: 268
Waste Description: AMINES

80 12 of 45 E/181.6 79.8 NEWALTA CORPORATION 237 BRANT STREET

**HAMILTON ON** 

Order No: 20161213053

PO Box Num: Status: Country:

 Generator #:
 ON0627200

 Approval Yrs::
 2011

 SIC Code:
 562210

SIC Description: Waste Treatment and Disposal

--Details--

Waste Code: 150

Waste Description: INERT INORGANIC WASTES

Waste Code: 132

Waste Description: NEUTRALIZED WASTES - OTHER METALS

Waste Code: 252

Waste Description: WASTE OILS & LUBRICANTS

Waste Code: 213

Waste Description: PETROLEUM DISTILLATES

Waste Code:243Waste Description:PCBS

Waste Code: 143

Waste Description: STEEL MAKING RESIDUES

Waste Code: 222

Waste Description: HEAVY FUELS

Waste Code: 122

Waste Description: ALKALINE WASTES - OTHER METALS

Waste Code: 221

Waste Description: LIGHT FUELS

Waste Code: 262

Waste Description: DETERGENTS/SOAPS

Waste Code: 146

Waste Description: OTHER SPECIFIED INORGANICS

Waste Code: 145

Waste Description: PAINT/PIGMENT/COATING RESIDUES

Waste Code: 268

Map Key Number of Direction/ Elevation Site DB Records Distance (m) (m)

Waste Description: AMINES

80 13 of 45 E/181.6 79.8 PHILIP ENTERPRISES INC. GEN 237 BRANT ST.

HAMILTON ON L8L 4E1

PO Box Num: Status: Country:

 Generator #:
 ON0627200

 Approval Yrs::
 92,93,97,98

 SIC Code:
 9999

SIC Description: OTHER SERVICES

--Details--

Waste Code: 122

Waste Description: ALKALINE WASTES - OTHER METALS

Waste Code: 132

Waste Description: NEUTRALIZED WASTES - OTHER METALS

Waste Code: 143

Waste Description: STEEL MAKING RESIDUES

Waste Code: 145

Waste Description: PAINT/PIGMENT/COATING RESIDUES

Waste Code: 146

Waste Description: OTHER SPECIFIED INORGANICS

Waste Code: 150

Waste Description: INERT INORGANIC WASTES

Waste Code: 213

Waste Description: PETROLEUM DISTILLATES

Waste Code: 221

Waste Description: LIGHT FUELS

Waste Code: 222

Waste Description: HEAVY FUELS

Waste Code: 262

Waste Description: DETERGENTS/SOAPS

Waste Code: 268
Waste Description: AMINES

Waste Code:243Waste Description:PCB'S

Waste Code: 252

Waste Description: WASTE OILS & LUBRICANTS

80 14 of 45 E/181.6 79.8 PHILIP SERVICES INC.

237 BRANT STREET HAMILTON ON L8L 4E1

Order No: 20161213053

PO Box Num: Status: Country: Map Key Number of Direction/ Elevation Site DB
Records Distance (m) (m)

 Generator #:
 ON0627200

 Approval Yrs::
 99,00,01,02

 SIC Code:
 9999

SIC Description: OTHER SERVICES

--Details--

Waste Code: 122

Waste Description: ALKALINE WASTES - OTHER METALS

Waste Code: 132

Waste Description: NEUTRALIZED WASTES - OTHER METALS

Waste Code: 143

Waste Description: STEEL MAKING RESIDUES

Waste Code: 145

Waste Description: PAINT/PIGMENT/COATING RESIDUES

Waste Code: 146

Waste Description: OTHER SPECIFIED INORGANICS

Waste Code: 150

Waste Description: INERT INORGANIC WASTES

Waste Code: 213

Waste Description: PETROLEUM DISTILLATES

Waste Code: 221

Waste Description: LIGHT FUELS

Waste Code: 222

Waste Description: HEAVY FUELS

Waste Code: 243
Waste Description: PCB'S

Waste Code: 252

Waste Description: WASTE OILS & LUBRICANTS

Waste Code: 262

Waste Description: DETERGENTS/SOAPS

Waste Code: 268
Waste Description: AMINES

80 15 of 45 E/181.6 79.8 NEWALTA CORPORATION

237 BRANT STREET HAMILTON ON GEN

Order No: 20161213053

PO Box Num: Status:

 Country:
 Generator #:
 ON0627200

 Approval Yrs::
 2013

 SIC Code:
 562210

SIC Description: WASTE TREATMENT AND DISPOSAL

--Details--

Waste Code: 122

Waste Description: ALKALINE WASTES - OTHER METALS

Waste Code: 150

Map Key Number of Direction/ Elevation Site DB
Records Distance (m) (m)

Waste Description: INERT INORGANIC WASTES

Waste Code: 143

Waste Description: STEEL MAKING RESIDUES

Waste Code: 252

Waste Description: WASTE OILS & LUBRICANTS

Waste Code: 146

Waste Description: OTHER SPECIFIED INORGANICS

Waste Code: 262

Waste Description: DETERGENTS/SOAPS

Waste Code: 132

Waste Description: NEUTRALIZED WASTES - OTHER METALS

Waste Code: 268
Waste Description: AMINES

Waste Code: 145

Waste Description: PAINT/PIGMENT/COATING RESIDUES

Waste Code: 221

Waste Description: LIGHT FUELS

Waste Code: 222

Waste Description: HEAVY FUELS

Waste Code: 213

Waste Description: PETROLEUM DISTILLATES

Waste Code: 243
Waste Description: PCBS

80 16 of 45 E/181.6 79.8 NEWALTA CORPORATION GEN

237 BRANT STREE HAMILTON ON

Order No: 20161213053

PO Box Num: Status: Country:

 Generator #:
 ON0627200

 Approval Yrs::
 2009

 SIC Code:
 562210

SIC Description: Waste Treatment and Disposal

--Details--

Waste Code: 122

Waste Description: ALKALINE WASTES - OTHER METALS

Waste Code: 132

Waste Description: NEUTRALIZED WASTES - OTHER METALS

Waste Code: 143

Waste Description: STEEL MAKING RESIDUES

Waste Code: 145

Waste Description: PAINT/PIGMENT/COATING RESIDUES

Waste Code: 146

Waste Description: OTHER SPECIFIED INORGANICS

Number of Direction/ Site DB Map Key Elevation Records Distance (m)

150 Waste Code:

Waste Description: **INERT INORGANIC WASTES** 

Waste Code:

Waste Description: PETROLEUM DISTILLATES

Waste Code:

LIGHT FUELS Waste Description:

Waste Code: 222

**HEAVY FUELS** Waste Description:

243 Waste Code: **PCBS** Waste Description:

Waste Code: 252

Waste Description: WASTE OILS & LUBRICANTS

262 Waste Code:

Waste Description: **DETERGENTS/SOAPS** 

Waste Code: **AMINES** Waste Description:

80 17 of 45 E/181.6 79.8 **NEWALTA CORPORATION GEN** 237 BRANT STREET

HAMILTON ON

Order No: 20161213053

PO Box Num: Status: Country:

ON0627200 Generator #: Approval Yrs:: 2010 SIC Code: 562210

SIC Description: Waste Treatment and Disposal

--Details--

Waste Description:

Waste Code: 132

NEUTRALIZED WASTES - OTHER METALS Waste Description:

Waste Code:

LIGHT FUELS Waste Description:

Waste Code: 243 **PCBS** Waste Description: 268 Waste Code: **AMINES** 

Waste Code: 146

OTHER SPECIFIED INORGANICS Waste Description:

Waste Code:

Waste Description: **INERT INORGANIC WASTES** 

Waste Code: 262

DETERGENTS/SOAPS Waste Description:

Waste Code:

PAINT/PIGMENT/COATING RESIDUES Waste Description:

Waste Code:

WASTE OILS & LUBRICANTS Waste Description:

Map Key Number of Direction/ Elevation Site DB

Waste Code: 213

Records

Waste Description: PETROLEUM DISTILLATES

Waste Code: 122

Waste Description: ALKALINE WASTES - OTHER METALS

Distance (m)

Waste Code: 222

Waste Description: HEAVY FUELS

Waste Code: 143

Waste Description: STEEL MAKING RESIDUES

80 18 of 45 E/181.6 79.8 NEWALTA INDUSTRIAL SERVICES INC

(m)

237 BRANT STREET HAMILTON ON L8L 4E1 GEN

Order No: 20161213053

PO Box Num: Status: Country:

 Generator #:
 ON0627200

 Approval Yrs::
 05,06

 SIC Code:
 562210

SIC Description: Waste Treatment and Disposal

--Details--

Waste Code: 122

Waste Description: ALKALINE WASTES - OTHER METALS

Waste Code: 132

Waste Description: NEUTRALIZED WASTES - OTHER METALS

Waste Code: 143

Waste Description: STEEL MAKING RESIDUES

Waste Code: 145

Waste Description: PAINT/PIGMENT/COATING RESIDUES

Waste Code: 146

Waste Description: OTHER SPECIFIED INORGANICS

Waste Code: 150

Waste Description: INERT INORGANIC WASTES

Waste Code: 213

Waste Description: PETROLEUM DISTILLATES

Waste Code: 22°

Waste Description: LIGHT FUELS

Waste Code: 222

Waste Description: HEAVY FUELS

Waste Code: 243
Waste Description: PCB'S

Waste Code: 252

Waste Description: WASTE OILS & LUBRICANTS

Waste Code: 262

Waste Description: DETERGENTS/SOAPS

Waste Code: 268

Map Key Number of Direction/ Elevation Site DB Records Distance (m) (m)

Waste Description:

80 19 of 45 E/181.6 79.8 NEWALTA CORPORATION GEN

HAMILTON ON L8L 4E1

PO Box Num: Status: Country:

 Generator #:
 ON0627200

 Approval Yrs::
 2012

 SIC Code:
 562210

SIC Description: Waste Treatment and Disposal

**AMINES** 

--Details--

Waste Code: 243
Waste Description: PCBS

Waste Code: 221

Waste Description: LIGHT FUELS

Waste Code: 150

Waste Description: INERT INORGANIC WASTES

Waste Code: 122

Waste Description: ALKALINE WASTES - OTHER METALS

Waste Code: 132

Waste Description: NEUTRALIZED WASTES - OTHER METALS

Waste Code: 252

Waste Description: WASTE OILS & LUBRICANTS

Waste Code: 145

Waste Description: PAINT/PIGMENT/COATING RESIDUES

Waste Code: 143

Waste Description: STEEL MAKING RESIDUES

Waste Code: 222

Waste Description: HEAVY FUELS

Waste Code: 268
Waste Description: AMINES

Waste Code: 262

Waste Description: DETERGENTS/SOAPS

Waste Code: 146

Waste Description: OTHER SPECIFIED INORGANICS

Waste Code: 213

Waste Description: PETROLEUM DISTILLATES

80 20 of 45 E/181.6 79.8 PHILIP ENTERPRISES INC.

HAMILTON ON L8L 4E1

237 BRANT ST. C/O P.O. BOX 423, STN. B

PO Box Num: Status: Country:

Elevation Number of Direction/ Site DB Map Key Records Distance (m) (m) A130115 Generator #: Approval Yrs:: 86 030 SIC Code: SIC Description:

80 21 of 45 E/181.6 79.8 PHILIP ENTERPRISES INC. 31-247 GEN 237 BRANT ST. C/O P.O.BOX 423, DEPOT 1 HAMILTON ON L8L 4E1

PO Box Num: Status: Country:

 Generator #:
 ON0627200

 Approval Yrs::
 94,95,96

 SIC Code:
 9999

SIC Description: OTHER SERVICES

--Details--

Waste Code: 143

Waste Description: STEEL MAKING RESIDUES

Waste Code: 145

Waste Description: PAINT/PIGMENT/COATING RESIDUES

Waste Code: 146

Waste Description: OTHER SPECIFIED INORGANICS

Waste Code: 150

Waste Description: INERT INORGANIC WASTES

Waste Code: 213

Waste Description: PETROLEUM DISTILLATES

Waste Code: 221

Waste Description: LIGHT FUELS

Waste Code: 222

Waste Description: HEAVY FUELS

Waste Code: 243
Waste Description: PCB'S

Waste Code: 252

Waste Description: WASTE OILS & LUBRICANTS

Waste Code: 262

Waste Description: DETERGENTS/SOAPS

Waste Code: 268
Waste Description: AMINES

Waste Code: 132

Waste Description: NEUTRALIZED WASTES - OTHER METALS

Waste Code: 122

Waste Description: ALKALINE WASTES - OTHER METALS

80 22 of 45 E/181.6 79.8 PSC INDUSTRIAL SERVICES CANADA INC

PSC INDUSTRIAL SERVICES CANADA 237 BRANT STREET HAMILTON ON

GEN

Order No: 20161213053

Number of Elevation DB Map Key Direction/

Records

Distance (m)

(m)

Site

PO Box Num: Status:

Country:

ON0627200 Generator #: Approval Yrs:: 03,04 562210 SIC Code:

SIC Description: Waste Treatment & Disposal

--Details--

Waste Code: 122

ALKALINE WASTES - OTHER METALS Waste Description:

Waste Code: 132

Waste Description: **NEUTRALIZED WASTES - OTHER METALS** 

Waste Code: 143

Waste Description: STEEL MAKING RESIDUES

Waste Code:

Waste Description: PAINT/PIGMENT/COATING RESIDUES

Waste Code: 146

Waste Description: OTHER SPECIFIED INORGANICS

Waste Code:

**INERT INORGANIC WASTES** Waste Description:

Waste Code: 213

Waste Description: PETROLEUM DISTILLATES

221 Waste Code:

Waste Description: LIGHT FUELS

Waste Code: 222

Waste Description: **HEAVY FUELS** 

Waste Code: 243 Waste Description: PCB'S

Waste Code: 252

WASTE OILS & LUBRICANTS Waste Description:

Waste Code:

**DETERGENTS/SOAPS** Waste Description:

268 Waste Code: **AMINES** Waste Description:

23 of 45 NEWALTA INDUSTRIAL SERVICES INC. 80 E/181.6 79.8

237 BRANT STREET HAMILTON ON L8L 4E1 REC

Order No: 20161213053

Receiver #:: Facility Type: TRANSFER STATION - PROCESSING

A100143

05,06,07,08,09 Approval Yrs::

--Details--

Waste Code: 242

Waste Description: HALOGENATED PESTICIDES

Waste Code:

Waste Description: ORGANIC LABORATORY CHEMICALS Map Key Number of Direction/ Elevation Site DB

Waste Code: 150

Records

Waste Description: INERT INORGANIC WASTES

Waste Code: 146

Waste Description: OTHER SPECIFIED INORGANICS

Distance (m)

(m)

Waste Code: 262

Waste Description: DETERGENTS/SOAPS

Waste Code: 221

Waste Description: LIGHT FUELS

Waste Code: 143

Waste Description: STEEL MAKING RESIDUES

Waste Code: 132

Waste Description: NEUTRALIZED WASTES - OTHER METALS

Waste Code: 122

Waste Description: ALKALINE WASTES - OTHER METALS

Waste Code: 145

Waste Description: PAINT/PIGMENT/COATING RESIDUES

Waste Code: 222

Waste Description: HEAVY FUELS

80 24 of 45 E/181.6 79.8 PHILIP SERVICES INC. 237 BRANT STREET

HAMILTON ON L8L 4E1

Order No: 20161213053

**Receiver #::** A100143

Facility Type: TRANSFER STATION - PROCESSING

Approval Yrs:: 02

--Details--

Waste Code: 122

Waste Description: ALKALINE WASTES - OTHER METALS

Waste Code: 132

Waste Description: NEUTRALIZED WASTES - OTHER METALS

Waste Code: 143

Waste Description: STEEL MAKING RESIDUES

Waste Code: 145

Waste Description: PAINT/PIGMENT/COATING RESIDUES

Waste Code: 146

Waste Description: OTHER SPECIFIED INORGANICS

Waste Code: 150

Waste Description: INERT INORGANIC WASTES

Waste Code: 221

Waste Description: LIGHT FUELS

Waste Code: 222

Waste Description: HEAVY FUELS

Waste Code: 262

Waste Description: DETERGENTS/SOAPS

Site DB Map Key Number of Direction/ Elevation

Records Distance (m) (m)

E/181.6

79.8

PHILIP ENTERPRISES INC. REC 237 BRANT STREET HAMILTON ON L8L 4E1

Receiver #:: A100143

25 of 45

TRANSFER STATION - PROCESSING Facility Type:

Approval Yrs:: 99,00,01

--Details--

80

Waste Code:

Waste Description: ALKALINE WASTES - OTHER METALS

Waste Code: 132

Waste Description: **NEUTRALIZED WASTES - OTHER METALS** 

Waste Code: 143

Waste Description: STEEL MAKING RESIDUES

Waste Code: 145

Waste Description: PAINT/PIGMENT/COATING RESIDUES

Waste Code:

OTHER SPECIFIED INORGANICS Waste Description:

Waste Code:

**INERT INORGANIC WASTES** Waste Description:

Waste Code: 221

Waste Description: LIGHT FUELS

Waste Code: 222

**HEAVY FUELS** Waste Description:

Waste Code:

Waste Description: **DETERGENTS/SOAPS** 

80 26 of 45 E/181.6 79.8 PHILIP ENTERPRISES INC.

237 BRANT ST. C/O P.O. BOX 423, STN. B

REC

Order No: 20161213053

**HAMILTON ON L8L 4E1** 

Receiver #:: A130115

TRANSFER STATION Facility Type:

Approval Yrs:: 86,87,88,89,90,92,93,94,95,96,97,98

--Details--

122 Waste Code:

Waste Description: ALKALINE WASTES - OTHER METALS

Waste Code:

Waste Description: **NEUTRALIZED WASTES - OTHER METALS** 

Waste Code: 143

STEEL MAKING RESIDUES Waste Description:

Waste Code: 146

OTHER SPECIFIED INORGANICS Waste Description:

Waste Code:

Waste Description: CHEMICAL FERTILIZER WASTES Map Key Number of Direction/ Elevation Site DB
Records Distance (m) (m)

Waste Code: 150

Waste Description: INERT INORGANIC WASTES

Waste Code: 221

Waste Description: LIGHT FUELS

Waste Code: 253

Waste Description: EMULSIFIED OILS

80 27 of 45 E/181.6 79.8 PHILIP ENTERPRISES INC. 237 BRANT STREET REC

HAMILTON ON L8L 4E1

**Receiver #::** A130115

Facility Type: TRANSFER STATION

**Approval Yrs::** 99,00,01,02,03,04,05,06,07,08

--Details--

Waste Code: 122

Waste Description: ALKALINE WASTES - OTHER METALS

Waste Code: 132

Waste Description: NEUTRALIZED WASTES - OTHER METALS

Waste Code: 143

Waste Description: STEEL MAKING RESIDUES

Waste Code: 145

Waste Description: PAINT/PIGMENT/COATING RESIDUES

Waste Code: 146

Waste Description: OTHER SPECIFIED INORGANICS

Waste Code: 150

Waste Description: INERT INORGANIC WASTES

Waste Code: 221

Waste Description: LIGHT FUELS

Waste Code: 222

Waste Description: HEAVY FUELS

Waste Code: 262

Waste Description: DETERGENTS/SOAPS

80 28 of 45 E/181.6 79.8 NEWALTA INDUSTRIAL SERVICES INC. 237 BRANT STREET

HAMILTON ON

Order No: 20161213053

**Receiver #::** A100143

Facility Type: TRANSFER STN - PROCESSING

Approval Yrs:: 2013

--Details--

Waste Code: 150

Waste Description: INERT INORGANIC WASTES

Waste Code: 221

Waste Description: LIGHT FUELS

Waste Code: 222

Map Key Number of Direction/ Elevation Site DB Records Distance (m) (m)

Waste Description: HEAVY FUELS

Waste Code: 122

Waste Description: ALKALINE WASTES - OTHER METALS

Waste Code: 132

Waste Description: NEUTRALIZED WASTES - OTHER METALS

Waste Code: 143

Waste Description: STEEL MAKING RESIDUES

Waste Code: 262

Waste Description: DETERGENTS/SOAPS

Waste Code: 145

Waste Description: PAINT/PIGMENT/COATING RESIDUES

Waste Code: 146

Waste Description: OTHER SPECIFIED INORGANICS

80 29 of 45 E/181.6 79.8 PHILIP ENTERPRISES INC.

237 BRANT STREET P.O. BOX 423, STATION B

REC

**REC** 

REC

Order No: 20161213053

HAMILTON ON L8L 4E1

**Receiver #::** A100143

Facility Type:TRANSFER STATIONApproval Yrs::90,92,94,95,96,97,98

--Details--

Waste Code: 122

Waste Description: ALKALINE WASTES - OTHER METALS

Waste Code: 143

Waste Description: STEEL MAKING RESIDUES

Waste Code: 146

Waste Description: OTHER SPECIFIED INORGANICS

80 30 of 45 E/181.6 79.8 PHILIP ENTERPRISES INC.

79.8

237 BRANT STREET C/O P.O. BOX 423, STN. B

NEWALTA INDUSTRIAL SERVICES INC.

HAMILTON ON L8L 4E1

**Receiver #::** A130149

 Facility Type:
 TRANSFER STATION

 Approval Yrs::
 89,90,92,93,94,95,96,97,98

237 BRANT STREET

HAMILTON ON

**Receiver #::** A100143

Facility Type: TRANSFER STN - PROCESSING

Approval Yrs:: 2010

31 of 45

--Details--

80

Waste Code: 122

Waste Description: ALKALINE WASTES - OTHER METALS

E/181.6

Waste Code: 132

Map Key Number of Direction/ Elevation Site DB

Waste Description: NEUTRALIZED WASTES - OTHER METALS

Distance (m)

(m)

Waste Code: 262

Records

Waste Description: DETERGENTS/SOAPS

Waste Code: 143

Waste Description: STEEL MAKING RESIDUES

Waste Code: 145

Waste Description: PAINT/PIGMENT/COATING RESIDUES

Waste Code: 146

Waste Description: OTHER SPECIFIED INORGANICS

Waste Code: 150

Waste Description: INERT INORGANIC WASTES

Waste Code: 221

Waste Description: LIGHT FUELS

Waste Code: 222

Waste Description: HEAVY FUELS

80 32 of 45 E/181.6 79.8 NEWALTA INDUSTRIAL SERVICES INC. 237 BRANT STREET

HAMILTON ON L8L 4E1

**Receiver #::** A100143

Facility Type: TRANSFER STN - PROCESSING

Approval Yrs:: 2012

--Details--

Waste Code: 221

Waste Description: LIGHT FUELS

Waste Code: 222

Waste Description: HEAVY FUELS

Waste Code: 122

Waste Description: ALKALINE WASTES - OTHER METALS

Waste Code: 132

Waste Description: NEUTRALIZED WASTES - OTHER METALS

Waste Code: 143

Waste Description: STEEL MAKING RESIDUES

Waste Code: 145

Waste Description: PAINT/PIGMENT/COATING RESIDUES

Waste Code: 262

Waste Description: DETERGENTS/SOAPS

Waste Code: 146

Waste Description: OTHER SPECIFIED INORGANICS

Waste Code: 150

Waste Description: INERT INORGANIC WASTES

80 33 of 45 E/181.6 79.8 NEWALTA INDUSTRIAL SERVICES INC. 237 BRANT STREET

Order No: 20161213053

Map Key Number of Direction/ Elevation Site DB Records Distance (m) (m)

HAMILTON ON

**Receiver #::** A100143

Facility Type: TRANSFER STN - PROCESSING

Approval Yrs:: 201

--Details--

Waste Code: 143

Waste Description: STEEL MAKING RESIDUES

Waste Code: 262

Waste Description: DETERGENTS/SOAPS

Waste Code: 221

Waste Description: LIGHT FUELS

Waste Code: 145

Waste Description: PAINT/PIGMENT/COATING RESIDUES

Waste Code: 222

Waste Description: HEAVY FUELS

Waste Code: 122

Waste Description: ALKALINE WASTES - OTHER METALS

Waste Code: 146

Waste Description: OTHER SPECIFIED INORGANICS

Waste Code: 150

Waste Description: INERT INORGANIC WASTES

Waste Code: 132

Waste Description: NEUTRALIZED WASTES - OTHER METALS

80 34 of 45 E/181.6 79.8 PHILIP ENTERPRISES INC.

237 BRANT STREET, HAMILTON ON L8L 4E1 **REC** 

**REC** 

Order No: 20161213053

**Receiver #::** A130113

 Facility Type:
 TRANSFER STATION

 Approval Yrs::
 86,92,93,94,95,96,97,98

80 35 of 45 E/181.6 79.8 PHILIP ENTERPRISES INC. 237 BRANT STREET HAMILTON ON L8L 4E1

**Receiver #::** A130149

Facility Type: TRANSFER STATION

**Approval Yrs::** 99,00,01,02,03,04,05,06,07,08

--Details--

Waste Code: 262

Waste Description: DETERGENTS/SOAPS

Waste Code: 263

Waste Description: ORGANIC LABORATORY CHEMICALS

Waste Code: 331

Waste Description: WASTE COMPRESSED GASES

Site DB Map Key Number of Direction/ Elevation Records Distance (m) 114 Waste Code: Waste Description: OTHER INORGANIC ACID WASTES Waste Code: Waste Description: PAINT/PIGMENT/COATING RESIDUES Waste Code: Waste Description: INORGANIC LABORATORY CHEMICALS Waste Code: 211 AROMATIC SOLVENTS Waste Description: Waste Code: 212 ALIPHATIC SOLVENTS Waste Description: Waste Code: 213 Waste Description: PETROLEUM DISTILLATES 221 Waste Code: Waste Description: LIGHT FUELS Waste Code: Waste Description: HALOGENATED PESTICIDES Waste Code: 252 WASTE OILS & LUBRICANTS Waste Description: PHILIP ENTERPRISES INC. 80 36 of 45 E/181.6 79.8 REC 237 BRANT STREE, **HAMILTON ON L8L 7W2** A130113 Receiver #:: Facility Type: Approval Yrs:: 06,07,08 80 37 of 45 E/181.6 79.8 PSC INDUSTRIAL SERVICES CANADA INC. REC 237 BRANT STREET HAMILTON ON L8L 4E1 Receiver #:: A100143 TRANSFER STATION - PROCESSING Facility Type: Approval Yrs:: 03,04 --Details--Waste Code: 262 **DETERGENTS/SOAPS** Waste Description: Waste Code: 145 PAINT/PIGMENT/COATING RESIDUES Waste Description: Waste Code: 146 Waste Description: OTHER SPECIFIED INORGANICS Waste Code: 222 Waste Description: **HEAVY FUELS** Waste Code: 221 LIGHT FUELS Waste Description:

Order No: 20161213053

**INERT INORGANIC WASTES** 

Waste Code: Waste Description:

Number of Elevation Site DB Map Key Direction/ Records Distance (m) (m)

STEEL MAKING RESIDUES Waste Description:

Waste Code:

**NEUTRALIZED WASTES - OTHER METALS** Waste Description:

Waste Code: 122

ALKALINE WASTES - OTHER METALS Waste Description:

143

E/181.6 PHILIP ENVIRONMENTAL INC. 80 38 of 45 79.8

BRANT ST., OFF SHERMAN AVE. N. MOTOR

SPL

SPL

WDS

Order No: 20161213053

**VEHICLE (OPERATING FLUID)** 

**HAMILTON CITY ON** 

Ref NO: 89302

Contaminant Code: Contaminant Name: Contaminant Quantity:

Waste Code:

Incident Cause:: PIPE/HOSE LEAK

Incident Dt: 8/3/1993

**EQUIPMENT FAILURE** Incident Reason::

Incident Summary:: PHILIP ENVIRONMENTAL INC.- 135 L HYDRAULIC OIL TO LAND FROM ROAD SWEEPER

MOE Reported Dt: 8/3/1993

NOT ANTICIPATED Environmental Impact::

Nature of Impact::

Receiving Medium:: LAND

SAC Action Class: Sector Source Type:

16101 Site Municipality:

80 39 of 45 E/181.6 79.8 **PHILIP ENTERPRISES** 

237 BRANTFORD ST. HAMILTON WASTE

DISPOSAL SITE. **HAMILTON CITY ON** 

Ref NO: 52644

Contaminant Code: Contaminant Name: Contaminant Quantity:

PIPE/HOSE LEAK Incident Cause:: Incident Dt: 6/19/1991

**EQUIPMENT FAILURE** Incident Reason::

PHILIP ENVIRONMENTAL - 23 L. HYDRAULIC OIL TO GROUND FROM TRUCK. Incident Summary::

MOE Reported Dt: 6/19/1991

Environmental Impact:: NOT ANTICIPATED

Nature of Impact::

LAND Receiving Medium::

SAC Action Class:

Sector Source Type:

16101 Site Municipality:

E/181.6 79.8 Newalta Industrial Services Inc. 80 40 of 45

237 Brant St Hamilton ON

Certificate No.: A100143 Issue Date: 10/26/2007 Status: Approved

**Application Status:** 

DB Map Key Number of Direction/ Elevation Site Records Distance (m) (m)

Concession:

Lot:

Region/County: Proponent: Address: City:

Facility Type: District Office:

Municipalities Served: Total Area (ha): Landfill Capacity (m³): Landfill Monitoring: Landfill Control Type: Est. Closure Date: Transfer Area (ha): Transfer Capacity (m3):

Transfer Sites Certificate No.: Incinerator Area (ha): Incinerator Capacity (t): Processing Area (m3): Processing Capacity (m³/d): Processing Volume (m³): Processing Feed (m³):

Mobile Units: Mobile Description: Mobile Capacity:

Mobile Unit Certificate No.:

Waste Type: Waste Type Other:

Waste Class:

Other Approvals/Permits: Approval Description: Waste Description: Site Closing Description:

PDF URL: Record Type: Project Type:

> 41 of 45 80

E/181.6

79.8

237 Brant Street Hamilton ON L8L 4E1

**WDS** 

Order No: 20161213053

A100143 Certificate No.: Issue Date: 6/9/2000 Status: Approved Notice **Application Status:** 

Concession:

Lot:

Regional Municipality Of Hamilton-Wentworth Region/County:

Proponent: Philip Services Inc.

100 King Street West, Suite 2200 Address:

Hamilton City: Facility Type: Transfer

Hamilton - District District Office:

Municipalities Served: Hamilton

Total Area (ha):

Landfill Capacity (m³): Landfill Monitoring: Landfill Control Type: Est. Closure Date: Transfer Area (ha): Transfer Capacity (m3):

Transfer Sites Certificate No.:

Incinerator Area (ha): Incinerator Capacity (t): any approved MOE site

Number of Direction/ Elevation Site DB Map Key Records Distance (m) (m)

Processing Area (m3):

Processing Capacity (m³/d): Processing Volume (m³):

Processing Feed (m³):

Mobile Units:

Mobile Description:

Mobile Capacity:

Mobile Unit Certificate No.:

Waste Type:

Waste Type Other:

Waste Class:

Other Approvals/Permits: Approval Description:

Waste Description:

Site Closing Description:

PDF URL: Record Type: Project Type: Wastes from the use of paints; pigments and coatings

80 42 of 45 E/181.6

Hamilton City

79.8

Newalta Industrial Services Inc.

237 Brant St

Hamilton City ON L8L 4E3

A100143 Certificate No.: 8/14/15 Issue Date: Status: Approved

Application Status:

Concession:

Lot:

Region/County:

Proponent:

Address: City:

Facility Type: **District Office:** 

Municipalities Served:

Total Area (ha):

Landfill Capacity (m³): Landfill Monitoring:

Landfill Control Type: Est. Closure Date:

Transfer Area (ha): Transfer Capacity (m³):

Transfer Sites Certificate No.:

Incinerator Area (ha): Incinerator Capacity (t):

Processing Area (m3):

Processing Capacity (m³/d):

Processing Volume (m3): Processing Feed (m³):

Mobile Units:

Mobile Description: Mobile Capacity:

Mobile Unit Certificate No.:

Waste Type: Waste Type Other: Waste Class:

Other Approvals/Permits: Approval Description: Waste Description: Site Closing Description:

PDF URL: https://www.accessenvironment.ene.gov.on.ca/instruments/4718-9SXKHD-14.pdf Record Type:

Project Type: Waste Disposal Sites

erisinfo.com | Environmental Risk Information Services

274

Order No: 20161213053

**WDS** 

Map Key Number of Direction/ Elevation Site DB
Records Distance (m) (m)

Hamilton ON

**WDS** 

Order No: 20161213053

80 43 of 45 E/181.6 79.8 Newalta Industrial Services Inc. 237 Brant St

 Certificate No.:
 A100143

 Issue Date:
 3/28/2008

 Status:
 Approved

Application Status: Concession:

L -4-

Region/County: Proponent: Address: City:

Facility Type:
District Office:

Municipalities Served: Total Area (ha):

Landfill Capacity (m³): Landfill Monitoring: Landfill Control Type: Est. Closure Date: Transfer Area (ha):

Transfer Area (ha): Transfer Capacity (m³): Transfer Sites Certificate No.:

Incinerator Area (ha): Incinerator Capacity (t): Processing Area (m³): Processing Capacity (m³/d):

Processing Capacity (m³/d)
Processing Volume (m³):

Processing Feed (m³):

Mobile Units: Mobile Description: Mobile Capacity:

Mobile Unit Certificate No.:

Waste Type: Waste Type Other:

Waste Class:
Other Approvals/Permits:

Approval Description:
Waste Description:
Site Closing Description:

PDF URL: Record Type: Project Type:

80

E/181.6 79.8 Newalta Industrial Services Inc.
237 Brant St

WDS

Hamilton ON

Certificate No.:A100143Issue Date:12/1/2011Status:Approved

44 of 45

Application Status:

Concession:

Lot:

Region/County: Hamilton

Proponent: Address: City:

Facility Type:

Map Key Number of Direction/ Elevation Site DB
Records Distance (m) (m)

District Office:

Municipalities Served:

Total Area (ha):

Landfill Capacity (m³):

Landfill Monitoring:

Landfill Control Type:

Est. Closure Date:

Transfer Area (ha):

Transfer Capacity (m³):

Transfer Sites Certificate No.:

Incinerator Area (ha):

Incinerator Capacity (t):

Processing Area (m3):

Processing Capacity (m³/d):

Processing Volume (m³):

Processing Feed (m³):

Mobile Units:

Mobile Description:

Mobile Capacity:

Mobile Unit Certificate No.:

Waste Type:

Waste Type Other:

Waste Class:

Other Approvals/Permits:

Approval Description:

Waste Description:

Site Closing Description:

PDF URL:

Record Type:

Project Type:

80 45 of 45

E/181.6

A100143 12/1/2011

Approved

79.8

Newalta Industrial Services Inc.

237 Brant St Hamilton ON

Certificate No.: Issue Date: Status:

**Application Status:** 

Concession:

Lot:

Region/County: Proponent: Address:

City:

Facility Type: District Office:

Municipalities Served:

Total Area (ha):

Landfill Capacity (m³):

Landfill Monitoring:

Landfill Control Type:

Est. Closure Date: Transfer Area (ha):

Transfer Capacity (m³):

Transfer Sites Certificate No.:

Incinerator Area (ha):

Incinerator Capacity (t):

Processing Area (m³):

Processing Capacity (m³/d):

Processing Volume (m³):

Processing Feed (m³):

Mobile Units:

Mobile Description:

\_

WDS

Order No: 20161213053

DB Number of Direction/ Elevation Site Map Key Records Distance (m) (m)

Mobile Capacity:

Mobile Unit Certificate No.:

Waste Type: Waste Type Other: Waste Class:

Other Approvals/Permits: Approval Description: Waste Description: Site Closing Description:

PDF URL: Record Type: Project Type:

> 1 of 1 SW/181.7 81.3 81 **WWIS** Hamilton ON

> > Lot:

Zone::

Concession:

Concession Name:

Easting NAD83::

UTM Reliability::

Order No: 20161213053

Northing NAD83::

7239664 Well ID:

Construction Date:: Primary Water Use:: Monitoring

Sec. Water Use:: Final Well Status::

Specific Capacity:: Municipality: HAMILTON CITY

WENTWORTH County:

**Bore Hole Information** 

Bore Hole ID: 1005322265 DP2BR:

Code OB:

Code OB Description:

Open Hole:

11-MAR-15 Date Completed:

Remarks:

17 Zone: East 83: 594037 4790426 North 83:

**UTMRC:** 

margin of error: 30 m - 100 m **UTMRC Description:** 

Location Method: wwr Org CS: dms83

Elevation: Elevrc:

Elevrc Description: Location Source Date: Source Revision Comment: Improvement Location Source: Improvement Location Method:

**Supplier Comment:** Spatial Status:

Overburden and Bedrock

Materials Interval

Formation ID: 1005596178

Layer:

General Color: **BROWN** Most Common Material: FILL Other Materials: CLAY

Other Materials:

0 Formation Top Depth: Formation End Depth: 10 Formation End Depth UOM: ft

Map Key Numb Recor		Elevation (m)	Site	DB
Formation ID: Layer: General Color: Most Common Materia Other Materials: Other Materials: Formation Top Depth: Formation End Depth	10 66			
 Annular Space/Aband Sealing Record				
Plug ID: Layer: Plug From: Plug To: Plug Depth UOM: Method of Construction				
Method Construction Method Construction Method Construction: Other Method Constru	<b>Code:</b> 6 Boring			
 Pipe Information				
 Pipe ID: Casing Number: Comment: Alt Name:	 1005596177 0			
Construction Record	_			
Casing ID: Layer: Open Hole or Material Depth From: Depth To: Casing Diameter: Casing Diameter UOM Casing Depth UOM:	0 36 : inch ft			
Construction Record Screen ID: Layer: Slot: Screen Top Depth: Screen End Depth: Screen Material: Screen Depth UOM: Screen Diameter UOM: Screen Diameter:	 1005596183 1 10 36 66 5 ft			
Hole Diameter				
Hole ID: Diameter: Depth From: Depth To: Hole Depth UOM: Hole Diameter UOM:	1005596180 ft inch			

Map Key Number of Direction/ Elevation Site DB Records Distance (m) (m)

82 1 of 1 NE/185.2 78.7 **BORE** ON

Borehole ID: 622706 Type: Borehole

Status:: Use: Drill Method:: UTM Zone:: 17

4790953 Easting:: 594574 Northing:: Location Accuracy:: Orig. Ground Elev m:: 77.7 Elev. Reliability Note:: DEM Ground Elev m:: 79.5

Total Depth m:: 6.6 Primary Name:: Township:: Concession:: Municipality: Lot::

MAY-1963 Completion Date:: Static Water Level:: -999.9

Primary Water Use:: Sec. Water Use::

--Details--218426747 5.0 Stratum ID: Top Depth(m):

Bottom Depth(m): Stratum Desc: CLAY, SILT, GRAVEL. 6.1

GREEN, STIFF, UNIFORM, AGE GLACIAL.

Stratum ID: 218426748 Top Depth(m): 6.1 Stratum Desc: Bottom Depth(m): 6.6 CLAY, SILT, GRAVEL.

GREEN, FIRM, UNIFORM, AGE GLACIAL.

00000031000500240020000900025

Top Depth(m): Stratum ID: 218426745 0.0

Bottom Depth(m): Stratum Desc: FILL, SAND, GRAVEL. BLACK, MAN-1.5

MADE, DENSE, GRANULAR, AGE POST-

1.5

GLACIAL.

Stratum ID: Top Depth(m): Bottom Depth(m): 5.0 Stratum Desc: CLAY, SILT, GRAVEL. GREEN, VERY

SOFT, UNIFORM, AGE GLACIAL.

Order No: 20161213053

80.8 83 1 of 1 WNW/186.8 **WWIS** 

**HAMILTON ON** 

Well ID: 6814241 Lot:

Concession: Construction Date::

218426746

Primary Water Use:: Concession Name: Sec. Water Use:: Easting NAD83:: **Observation Wells** Final Well Status:: Northing NAD83::

Specific Capacity:: Zone:: HAMILTON CITY

Municipality: UTM Reliability:: County: WENTWORTH

Bore Hole Information

Bore Hole ID: 11327450

DP2BR:

Code OB: Overburden Code OB Description:

Open Hole:

25-APR-05 Date Completed:

Remarks:

Zone: 17 593900 East 83:

North 83: 4790815 UTMRC:

**UTMRC** Description:

Elevation DB Map Key Number of Direction/ Site Records Distance (m) (m)

Location Method: wwr Org CS: UTM83 80.68 Elevation:

Elevrc:

Elevrc Description: Location Source Date: **Source Revision Comment:** Improvement Location Source: Improvement Location Method:

Supplier Comment:

Spatial Status:

Overburden and Bedrock

Materials Interval

933036085 Formation ID:

Layer:

General Color: **BROWN** Most Common Material: **TOPSOIL** 

Other Materials:

LOOSE Other Materials: Formation Top Depth: 0 Formation End Depth: .5 Formation End Depth UOM: m

933036086 Formation ID:

Layer:

General Color: **BROWN** Most Common Material: SILT Other Materials: SANDY Other Materials: LOOSE Formation Top Depth: .5 Formation End Depth: 2 Formation End Depth UOM: m

933036087 Formation ID:

Layer: General Color: **GREY** Most Common Material: CLAY Other Materials: SILTY Other Materials: SOFT Formation Top Depth: 2 Formation End Depth: 6.5 Formation End Depth UOM: m

Annular Space/Abandonment

Sealing Record

933269595 Plug ID:

Layer: 1 Plug From: 5.25 6.5 Plug To: Plug Depth UOM: m

933269594 Plug ID:

Layer: 2 Plug From: 6.5 Plug To: Plug Depth UOM: m

933269593 Plug ID:

3 Layer: Plug From: 0 Plug To: 2 Plug Depth UOM: m

DB Map Key Number of Direction/ Elevation Site Records Distance (m) (m) Method of Construction & Well Use Method Construction ID: 966814241 **Method Construction Code:** Other Method **Method Construction:** Other Method Construction: Pipe Information Pipe ID: 11342305 Casing Number: Comment: Alt Name: Construction Record - Casing Casing ID: 930872306 Layer: Open Hole or Material: **PLASTIC** Depth From: Depth To: Casing Diameter: 5 Casing Diameter UOM: cm Casing Depth UOM: m Construction Record - Screen Screen ID: 933412881 Layer: 10 Slot: Screen Top Depth: 2 Screen End Depth: 5.25 Screen Material: Screen Depth UOM: m Screen Diameter UOM: cm Screen Diameter: 5 Water Details 934060378 Water ID: Layer: Kind Code: **FRESH** Kind: Water Found Depth: 2 Water Found Depth UOM: m Hole Diameter Hole ID: 11548476 Diameter: 20 Depth From: 0 Depth To: 6.5 Hole Depth UOM: m

84 1 of 1 NW/187.8 79.8
ON
BORE

Borehole ID: 622343 Type: Borehole

 Use:
 Geotechnical/Geological Investigation
 Status::

 Drill Method::
 Power auger
 UTM Zone::
 17

cm

Hole Diameter UOM:

DB Number of Direction/ Elevation Site Map Key Records Distance (m) (m) 594074 4790963 Easting:: Northing:: Location Accuracy:: Orig. Ground Elev m:: **DEM Ground Elev m::** 80.2 Elev. Reliability Note:: Total Depth m:: 12.6 Primary Name:: Township:: Concession:: Municipality: Lot:: Completion Date:: DEC-1962 Static Water Level:: -999.9 Not Used Primary Water Use:: Sec. Water Use:: --Details--Stratum ID: 218425191 Top Depth(m): Stratum Desc: FILL, SAND, GRAVEL, CLAY. BROWN, MAN-Bottom Depth(m): 1.1 MADE, LOOSE, AGE POST-GLACIAL. Stratum ID: 218425192 Top Depth(m): SAND-MEDIUM.CLAY. Bottom Depth(m): 18 Stratum Desc: BROWN, LACUSTRINE, AGE GLACIAL. Stratum ID: 218425193 Top Depth(m): CLAY(52), SILT(33), GRAVEL. Bottom Depth(m): 3.8 Stratum Desc: GREEN, LACUSTRINE, STIFF, UNIFORM, AGE GLACIAL. Stratum ID: 218425194 Top Depth(m): Bottom Depth(m): Stratum Desc: CLAY(46), SILT(47). 10.7 GREEN, LACUSTRINE, FIRM, UNIFORM, AGE GLACIAL. 218425195 Stratum ID: Top Depth(m): 10.7 Bottom Depth(m): 12.6 Stratum Desc: CLAY(40), SILT(40). GREEN, LACUSTRINE, VERY SOFT, UNIFORM,AGE GLACIAL. 019032040

85 1 of 1 NNW/192.0 79.8 **WWIS** ON

6804307 Well ID:

Construction Date:: Primary Water Use::

Cooling And A/C Sec. Water Use::

Final Well Status:: Water Supply

Specific Capacity::

HAMILTON CITY Municipality: County: WENTWORTH

Bore Hole Information

Bore Hole ID: 10481768 DP2BR: 70 Code OB: Code OB Description: Bedrock

Open Hole:

Date Completed: 18-MAR-55

Remarks:

Zone: 17 594139.5 East 83: North 83: 4790992 **UTMRC**:

**UTMRC** Description: unknown UTM

Location Method: p9

Org CS:

Elevation: 79.99

Elevrc:

Lot:

Concession: Concession Name: Easting NAD83:: Northing NAD83:: Zone:: UTM Reliability::

Map Key Number of Direction/ Elevation Site DB
Records Distance (m) (m)

Elevrc Description:
Location Source Date:
Source Revision Comment:
Improvement Location Source:
Improvement Location Method:

Supplier Comment: Spatial Status:

Overburden and Bedrock

Materials Interval

--

**Formation ID:** 932676058

Layer: General Color:

Most Common Material: FILL

Other Materials:
Other Materials:

Formation Top Depth: 0
Formation End Depth: 1
Formation End Depth UOM: ft

Formation End Depth UOM: --Formation ID:

 Layer:
 2

 General Color:
 BROWN

 Most Common Material:
 TOPSOIL

 Other Materials:
 MEDIUM SAND

932676059

Other Materials:

Formation Top Depth: 1
Formation End Depth: 2
Formation End Depth UOM: ft

Formation ID: 932676060
Layer: 3
General Color: BROWN
Most Common Material: CLAY

Other Materials:
Other Materials:

Formation Top Depth: 2
Formation End Depth: 5
Formation End Depth UOM: 1

 Formation ID:
 932676061

 Layer:
 4

 Congress Color:
 PED

General Color: RED
Most Common Material: CLAY

Other Materials:
Other Materials:
Formation Top Depth: 5
Formation End Depth: 47
Formation End Depth UOM: ft

· --

Formation ID: 932676062
Layer: 5
General Color: GREY
Most Common Material: CLAY
Other Materials: SILT
Other Materials: GRAVEL
Formation Top Depth: 47
Formation End Depth: 63

Formation End Depth: 63
Formation End Depth UOM: ft

 Formation ID:
 932676063

 Layer:
 6

 General Color:
 BLUE

 Most Common Material:
 CLAY

Other Materials:

Map Key	Number of Records	Direction/ Distance (m)	Elevation (m)	Site	DB
Other Materia	ls:				
Formation To		63			
Formation En		68			
	d Depth UOM:	ft			
 Formation ID:		 932676064			
Layer:		7			
General Color		RED			
Most Common Other Materia		CLAY			
Other Materia					
Formation To	p Depth:	68			
Formation En		70			
Formation En	d Depth UOM:	ft			
-					
Formation ID:		932676065			
Layer: General Color	,	8 RED			
Most Commo		SHALE			
Other Materia		J,			
Other Materia					
Formation To		70			
Formation En		155			
	d Depth UOM:	ft			
	noturation 0 14/s !!				
Use	nstruction & Well				
Method Const	truction ID:	966804307			
Method Const	truction Code:	1			
Method Const		Cable Tool			
Other Method	Construction:				
 Dina Informat	ian				
Pipe Informati	ion				
Pipe ID:		11030338			
Casing Numb	er:	1			
Comment:					
Alt Name:					
Construction	Record - Casing				
Casing ID:		930787187			
Layer:		1			
Open Hole or	Material:	STEEL			
Depth From:		7.4			
Depth To: Casing Diame	tor:	74 6			
Casing Diame		inch			
Casing Depth		ft			
Casing ID:		930787188			
Layer:		2			
Open Hole or	Material:	OPEN HOLE			
Depth From:		155			
Depth To:	tor.	155 6			
Casing Diame Casing Diame		inch			
Casing Diame		ft			
	Join.				
Well Yield Tes	sting				
Pump Test ID	:	996804307			
Pump Set At:					
Static Level:		12			
Final Level Af	ter Pumping:	130			

Map Key Number of Direction/ Elevation Site DB
Records Distance (m) (m)

Recommended Pump Depth:

Pumping Rate: 18

Flowing Rate:

Recommended Pump Rate:

Levels UOM: ft
Rate UOM: GPM
Water State After Test Code: 1

Water State After Test:
Pumping Test Method:
Pumping Duration HR:
Pumping Duration MIN:
Flowing:
N
--

Water Details

86

Ref NO:

-- -- 933972910

 Water ID:
 933972910

 Layer:
 1

 Kind Code:
 1

 Kind:
 FRESH

 Water Found Depth:
 90

 Water Found Depth UOM:
 ft

-- Water ID: 933972911

 Layer:
 2

 Kind Code:
 1

 Kind:
 FRESH

 Water Found Depth:
 130

 Water Found Depth UOM:
 ft

Water Found Depth UOM: ft -- -- --

1 of 1

Contaminant Code: 41

Contaminant Name: DIESEL FUEL AND WATER MIXTURE

Contaminant Quantity: 150 L

Incident Cause:: Overturn - Truck Or Trailer

*Incident Dt:* 6/28/2006

Incident Reason:: Other - Reason not otherwise defined

Incident Summary:: Newalta, 37 Brant St. Hamilton: MVA spill 150L diesel

NNW/195.4

4775-6R7SS4

79.8

Newalta Industrial Services Inc.

Hamilton ON

ON

37 Brant St. NEWALTA<UNOFFICIAL>

SPL

**WWIS** 

Order No: 20161213053

MOE Reported Dt: 6/28/2006 Environmental Impact:: Possible

Nature of Impact:: Soil Contamination

Receiving Medium:: Land

SAC Action Class:

Sector Source Type: Marine Terminal Site Municipality: Hamilton

87 1 of 1 E/201.6 79.8

*Well ID:* 6804369 *Lot:* 

Construction Date::

Primary Water Use::

Sec. Water Use::

Domestic

Domestic

Easting NAD83::

Final Well Status:: Water Supply Northing NAD83::
Specific Capacity:: Zone::
Municipality: HAMILTON CITY UTM Reliability::

County: HAMILTON CITY
WENTWORTH

DB Map Key Number of Direction/ Elevation Site Records Distance (m) (m)

**Bore Hole Information** 

10481830 Bore Hole ID: DP2BR: 26 Code OB: Bedrock

Code OB Description:

Open Hole:

20-DEC-61 Date Completed:

Remarks:

Zone: 17 594606.3 East 83:

North 83: 4790662 UTMRC:

**UTMRC** Description: margin of error: 100 m - 300 m

Location Method: gis

Org CS:

Elevation: 79.49

Elevrc:

Elevrc Description: Location Source Date: Source Revision Comment: Improvement Location Source: Improvement Location Method:

Supplier Comment: Spatial Status:

Overburden and Bedrock

Materials Interval

Formation ID: 932676270

Layer:

General Color:

Most Common Material: PREV. DRILLED

Other Materials: Other Materials:

0 Formation Top Depth: Formation End Depth: 26

Formation End Depth UOM: ft

Formation ID: 932676271 Layer: General Color: **GREY** 

Most Common Material: LIMESTONE

Other Materials: Other Materials:

Formation Top Depth: 26 43 Formation End Depth: Formation End Depth UOM: ft

Method of Construction & Well

Use

**Method Construction ID:** 966804369 **Method Construction Code:** 

**Method Construction:** Cable Tool

Other Method Construction:

Pipe Information

Pipe ID: 11030400

Casing Number: Comment: Alt Name:

Construction Record - Casing

Map Key	Number of Records	Direction/ Distance (m)	Elevation (m)	Site	DB
Casing ID:		930787302			
Layer:		1			
Open Hole or	Material:				
Depth From:					
Depth To:					
Casing Diame		6			
Casing Diame		inch			
Casing Depth	ı UOM:	ft			
Well Yield Te	sting				
Pump Test ID		996804369			
Pump Set At:		40			
Static Level:		13			
	fter Pumping:	27			
	ed Pump Depth:	40 5			
Pumping Rate		5			
Flowing Rate		5			
Levels UOM:	ed Pump Rate:	ft			
Rate UOM:		GPM			
	After Test Code:	1			
Water State A		CLEAR			
Pumping Tes		1			
Pumping Dur		0			
Pumping Dur		30			
Flowing:		N			
Water Details	;				
Water ID:		933972978			
Layer:		1			
Kind Code:		3			
Kind:		SULPHUR			
Water Found		41			
Water Found	Depth UOM:	ft			
88		SW/202 A	81 R		

88 1 of 1 SW/202.4 81.8 **WWIS** ON

Well ID: 7255835

Construction Date:: Primary Water Use:: Sec. Water Use:: Final Well Status::

Specific Capacity::

Municipality: HAMILTON CITY (BARTON)

County: WENTWORTH

**Bore Hole Information** 

1005864940 Bore Hole ID:

DP2BR: Code OB:

Code OB Description:

Open Hole:

05-JUN-14 Date Completed:

Remarks:

Zone: 17 East 83: 594013 North 83: 4790427

UTMRC:

**UTMRC** Description: margin of error: 30 m - 100 m

Order No: 20161213053

Concession Name: Easting NAD83:: Northing NAD83::

Zone::

Lot:

UTM Reliability::

Number of Direction/ Elevation Site DB Map Key Records Distance (m) (m)

wwr Location Method: Org CS: UTM83

Elevation: Elevrc:

Lot::

Elevrc Description: Location Source Date: **Source Revision Comment:** Improvement Location Source: Improvement Location Method:

Supplier Comment: Spatial Status:

1 of 1 E/203.4 79.8 89 **BORE** ON

622348 Borehole Borehole ID: Type:

Geotechnical/Geological Investigation Status:: Use:

Drill Method:: Power auger UTM Zone:: 17 594654 Northing:: 4790743 Easting::

Location Accuracy:: Orig. Ground Elev m:: 80 DEM Ground Elev m:: Elev. Reliability Note:: 79.9 Total Depth m:: 13 Primary Name::

Township:: Concession:: Municipality:

Completion Date:: MAR-1963 Static Water Level:: -999.9

Primary Water Use:: Not Used Sec. Water Use::

--Details--Stratum ID: 218425212 Top Depth(m): 0.0

Bottom Depth(m): Stratum Desc: FILL, SAND, GRAVEL. BROWN, MAN-MADE, 0.1

AGE POST-GLACIAL.

Stratum ID: 218425213 Top Depth(m): 0.1

SAND-MEDIUM, SILT. Bottom Depth(m): 1.1 Stratum Desc:

BROWN, LACUSTRINE, DENSE, UNIFORM, AGE GLACIAL.

Stratum ID: 218425214 Top Depth(m): 11

Bottom Depth(m): Stratum Desc: SAND-MEDIUM, SILT, CLAY.

BROWN, LACUSTRINE, LOOSE, UNIFORM, AGE GLACIAL.

Stratum ID: 218425215 Top Depth(m):

Stratum Desc: CLAY(55), SILT(40), GRAVEL. Bottom Depth(m): 5.5

GREEN, LACUSTRINE, VERY SOFT,

UNIFORM, AGE GLACIAL.

Stratum ID: 218425216 Top Depth(m):

10.2 Stratum Desc: CLAY(50), SILT(47), GRAVEL. Bottom Depth(m):

GREEN, LACUSTRINE, FIRM, UNIFORM, AGE

GLACIAL.

Stratum ID: 218425217 Top Depth(m): 10.2

CLAY, SILT, GRAVEL. Bottom Depth(m): 13.0 Stratum Desc:

GREEN, LACUSTRINE, SOFT, UNIFORM, AGE

GLACIAL. 012 021 0220

90 1 of 1 SSE/206.6 79.8 CANADIAN DESMOND-STEPHAN MFG. SCT

252 GIBSON AVE (REAR) HAMILTON ON L8L 6K4

Map Key Number of Direction/ Elevation Site DB
Records Distance (m) (m)

 Established:
 1916

 Plant Size (ft²):
 800

 Employment:
 2

--Details--

Description: CUTTING TOOLS, MACHINE TOOL ACCESSORIES, AND MACHINISTS' PRECISION MEASURING DEVICES

SIC/NAICS Code: 354

**Description:** MACHINE TOOLS, METAL CUTTING TYPES

SIC/NAICS Code: 3541

91 1 of 8 WNW/207.7 80.8 Modern Elevator Innovations Inc.

410 Wentworth St N hamilton ON L8L 5W3

**GEN** 

**GEN** 

Order No: 20161213053

PO Box Num: Status: Country:

 Generator #:
 ON5790378

 Approval Yrs::
 2009

 SIC Code:
 332999

SIC Description: All Other Miscellaneous Fabricated Metal Product Manufacturing

--Details--

Waste Code: 114

Waste Description: OTHER INORGANIC ACID WASTES

Waste Code: 123

Waste Description: ALKALINE PHOSPHATES

Waste Code: 145

Waste Description: PAINT/PIGMENT/COATING RESIDUES

Waste Code: 213

Waste Description: PETROLEUM DISTILLATES

Waste Code: 252

Waste Description: WASTE OILS & LUBRICANTS

Waste Code: 263

Waste Description: ORGANIC LABORATORY CHEMICALS

91 2 of 8 WNW/207.7 80.8 Modern Elevator Innovations Inc.

410 Wentworth St N hamilton ON L8L 5W3

Hammon ON Lot 3

PO Box Num: Status: Country:

 Generator #:
 ON5790378

 Approval Yrs::
 2010

 SIC Code:
 332999

SIC Description: All Other Miscellaneous Fabricated Metal Product Manufacturing

--Details--

Waste Code: 123

Waste Description: ALKALINE PHOSPHATES

Waste Code: 252

Waste Description: WASTE OILS & LUBRICANTS

Map Key Number of Direction/ Elevation Site DB

Waste Code: 263

Records

Waste Description: ORGANIC LABORATORY CHEMICALS

Distance (m)

Waste Code: 145

Waste Description: PAINT/PIGMENT/COATING RESIDUES

Waste Code: 213

Waste Description: PETROLEUM DISTILLATES

Waste Code: 114

Waste Description: OTHER INORGANIC ACID WASTES

91 3 of 8 WNW/207.7 80.8 Modern Elevator Innovations Inc.

(m)

410 Wentworth St N hamilton ON L8L 5W3

**GEN** 

**GEN** 

Order No: 20161213053

PO Box Num: Status:

 Country:
 ON5790378

 Approval Yrs::
 2011

SIC Code: 332999
SIC Description: All Other Miscellaneous Fabricated Metal Product Manufacturing

--Details--

Waste Code: 213

Waste Description: PETROLEUM DISTILLATES

Waste Code: 145

Waste Description: PAINT/PIGMENT/COATING RESIDUES

Waste Code: 252

Waste Description: WASTE OILS & LUBRICANTS

Waste Code: 114

Waste Description: OTHER INORGANIC ACID WASTES

Waste Code: 123

Waste Description: ALKALINE PHOSPHATES

Waste Code: 263

Waste Description: ORGANIC LABORATORY CHEMICALS

91 4 of 8 WNW/207.7 80.8 Modern Elevator Innovations Inc.

410 Wentworth St N hamilton ON L8L 5W3

PO Box Num:

Status:

Country:

 Generator #:
 ON5790378

 Approval Yrs::
 07,08

 SIC Code:
 332999

SIC Description: All Other Miscellaneous Fabricated Metal Product Manufacturing

--Details--

Waste Code: 114

Waste Description: OTHER INORGANIC ACID WASTES

Waste Code: 123

Map Key	Number of Records	Direction/ Distance (m)	Elevation (m)	Site	DB
Waste Descri	iption:	ALKALINE PHOSP	HATES		
Waste Code: Waste Descr		145 PAINT/PIGMENT/C	COATING RESIDUES	3	
Waste Code: Waste Descr		213 PETROLEUM DIST	TILLATES		
Waste Code: Waste Descr		252 WASTE OILS & LU	BRICANTS		
Waste Code: Waste Descr		263 ORGANIC LABORA	ATORY CHEMICALS		
<u>91</u>	5 of 8	WNW/207.7	80.8	Modern Elevator Innovations 410 Wentworth St N Hamilton ON L8L 5W3	SCT
Established: Plant Size (ft Employment	²) <i>:</i>	01-AUG-02			
Details Description: SIC/NAICS C	ode:	Material Handling E 333920	quipment Manufactu	ring	
<u>91</u>	6 of 8	WNW/207.7	80.8	CRAFTCO INDUSTRIES INC. 410 Wentworth St N Hamilton ON L8L 5W3	SCT
Established: Plant Size (ft Employment	²) <i>:</i>	1980 45000 59			
Details Description: SIC/NAICS C	ode:	Paint and Coating N 325510	Manufacturing		
Description: SIC/NAICS C	ode:	Office Supplies (exc 339940	cept Paper) Manufact	turing	
<u>91</u>	7 of 8	WNW/207.7	80.8	Craftco 410 Wentworth St N Hamilton ON L8L 5W3	SCT
Established: Plant Size (ft Employment	²) <i>:</i>	1980 45000 20			
<u>91</u>	8 of 8	WNW/207.7	80.8	CRAFTCO INDUSTRIES, INC. 410 WENTWORTH ST N HAMILTON ON L8L 5W3	SCT
Established: Plant Size (ft Employment	²) <i>:</i>	1980 45000 59			

Number of Site DB Map Key Direction/ Elevation

> Records Distance (m)

--Details--

LEAD PENCILS, CRAYONS, AND ARTISTS' MATERIALS Description:

SIC/NAICS Code: 3952

Description: MARKING DEVICES

SIC/NAICS Code: 3953

All Other Miscellaneous Manufacturing Description:

SIC/NAICS Code: 339990

SSW/211.7 80.8 TRANSPORT TRUCK 92 1 of 1

(m)

PRINCESS AND MILTON STREETS. MOTOR

SPL

**EXP** 

**GEN** 

Order No: 20161213053

**VEHICLE (OPERATING FLUID)** 

HAMILTON CITY ON

Ref NO: 163245

Contaminant Code: Contaminant Name: **Contaminant Quantity:** 

Incident Cause:: PIPE/HOSE LEAK Incident Dt: 12/29/1998

**EQUIPMENT FAILURE** Incident Reason::

EXCLUSIVE SHREDDING-40 L HYDRAULIC OIL TO ROADWAY, CLEAN-UP ONGOING. Incident Summary::

MOE Reported Dt: 12/29/1998

Environmental Impact:: NOT ANTICIPATED

Nature of Impact:: Receiving Medium::

LAND SAC Action Class:

Sector Source Type:

Site Municipality: 16101

1 of 5 SE/212.4 79.8 **BOGGS FOUNDRY & MACHINE CO. LTD** 93

275 SHERMAN AV N CITY OF HAMILTON ON

12910 Instance ID:

TSSA Program Area:

Maximum Hazard Rank: Facility Type: **Expired Date:** 

Instance Number: 10158311 Instance Type: FS Facility **EXPIRED** Status:

Description: Fuels Safety Private Fuel Outlet - Self Serve

2 of 5 SE/212.4 79.8 **BROWN BOGGS FOUNDRY&MACHINE CO LTD** 93

275 SHERMAN AVE. NORTH P.O BOX 3004,

STATION "B"

**HAMILTON ON L8L 6N2** 

PO Box Num: Status:

Country:

ON1169500 Generator #:

Approval Yrs:: SIC Code: 3081

MACHINE SHOP IND. SIC Description:

--Details--

Map Key	Number of Records	Direction/ Distance (m)	Elevation (m)	Site	DB
Waste Code Waste Desc		253 EMULSIFIED OILS			
93	3 of 5	SE/212.4	79.8	BROWN (OUT OF BUS) 04-335 275 SHERMAN AVE. NORTH P.O BOX 3004, STATION "B" HAMILTON ON L8L 6N2	GEN
PO Box Nun Status: Country: Generator #. Approval Yr. SIC Code: SIC Descript	: s::	ON1169500 92,93,96,97,98 3081 MACHINE SHOP IN	D.		
Details Waste Code Waste Desc		253 EMULSIFIED OILS			
93	4 of 5	SE/212.4	79.8	BROWN BOGGS FOUNDRY&MACHINE CO LTD04-335 275 SHERMAN AVE. NORTH P.O BOX 3004, STATION "B" HAMILTON ON L8L 6N2	GEN
PO Box Nun Status: Country: Generator #. Approval Yr. SIC Code: SIC Descript	: s::	ON1169500 94,95 3081 MACHINE SHOP IN	D.		
Details Waste Code Waste Desc		253 EMULSIFIED OILS			
93	5 of 5	SE/212.4	79.8	BROWN BOGGS FOUNDRY & MACHINE 275 SHERMAN AVE N HAMILTON ON L8L 6N2	SCT
Established. Plant Size (f Employment	t²):	1890 0 60			
Details Description: SIC/NAICS C		MACHINE TOOLS, 3542	METAL FORMING	G TYPES	
Description: SIC/NAICS (		METALWORKING N 3549	MACHINERY, N.E	.C.	
Description: SIC/NAICS C	•	MACHINE TOOLS, 3541	METAL CUTTING	S TYPES	

Мар Кеу	Numbe Record		Direction/ Distance (m)	Elevation (m)	Site	DB
94	1 of 1		NE/213.3	79.4	ON	BORE
Borehole ID: Use:	:	622705			Type: Status::	Borehole
Drill Method Easting:: Location Ac	curacy::	594594			UTM Zone:: Northing:: Orig. Ground Elev m::	17 4790973 77.7
Elev. Reliable Total Depth Township::		6.4			DEM Ground Elev m:: Primary Name:: Concession::	79.2
Lot:: Completion Primary Wat		MAY-1963			Municipality: Static Water Level:: Sec. Water Use::	-999.9
Details Stratum ID: Bottom Dep	th(m):	218426740 0.2	ı		Top Depth(m): Stratum Desc:	0.0 SOIL,ORGANIC. MAN-MADE,AGE POST-
Stratum ID:         21842674           Bottom Depth(m):         1.5		218426741 1.5			Top Depth(m): Stratum Desc:	GLACIAL.  0.2 FILL,SILT. BROWN,MAN- MADE,LOOSE,GRANULAR,AGE POST- GLACIAL.
Stratum ID: Bottom Dep	th(m):	218426742 2.0			Top Depth(m): Stratum Desc:	1.5 SAND,SILT,ORGANIC. GREEN,LOOSE,GRANULAR, AGE GLACIAL
Stratum ID: Bottom Dep	th(m):	218426743 5.2			Top Depth(m): Stratum Desc:	2.0 CLAY,SILT,GRAVEL. GREEN,VERY SOFT,UNIFORM, AGE GLACIAL.
Stratum ID: Bottom Depth(m):		218426744 6.4			Top Depth(m): Stratum Desc:	5.2 CLAY,SILT. GREEN,STIFF,FISSURED, AGE GLACIAL. 026 025 000640120017000800038F
95	1 of 2		NW/214.3	80.1	42 Niagara Street Hamilton ON L8L 6A2	EHS
Postal Code City: Address2: Address1: Provstate: Order No.: Addit. Info C Report Date.	Ordered::	F 2	20070130010 Fire Insur. Maps Ar 2/2/2007			
Report Type Search Radi			CAN - Complete Ro 1.25	eport		
95	2 of 2		NW/214.3	80.1	HAMILTON ON	wwis
Well ID:		7043654			Lot:	
Construction Primary Wat Sec. Water U Final Well St	ter Use:: Jse:: tatus::	Not Used			Concession: Concession Name: Easting NAD83:: Northing NAD83::	
Specific Cap Municipality		HAMILTON	I CITY		Zone:: UTM Reliability::	

DB Map Key Number of Direction/ Elevation Site Records Distance (m) (m)

WENTWORTH County:

**Bore Hole Information** 

Bore Hole ID: 11766071

DP2BR:

Code OB:

Code OB Description: Overburden

Open Hole:

Date Completed: 05-MAR-07

Remarks: Zone: East 83: North 83: UTMRC:

**UTMRC** Description: Location Method:

Org CS: Elevation: Elevrc:

Elevrc Description: Location Source Date: Source Revision Comment: Improvement Location Source: Improvement Location Method:

Supplier Comment: Spatial Status:

Overburden and Bedrock Materials Interval

933100818

Formation ID:

Layer: **BROWN** General Color: Most Common Material: SAND Other Materials: SILT

Other Materials:

Formation Top Depth: 0 4.5 Formation End Depth: Formation End Depth UOM: m

Annular Space/Abandonment

Sealing Record

Plug ID: 933318878

Layer: 0 Plug From: Plug To: 1.4 Plug Depth UOM: m

Method of Construction & Well

Use

**Method Construction ID:** 

967043654 **Method Construction Code: Method Construction:** Boring

Other Method Construction:

Pipe Information

11773761 Pipe ID:

Casing Number:

Comment: Alt Name:

Construction Record - Casing

Мар Кеу	Number of Records	Direction/ Distance (m)	Elevation (m)	Site	DB
		-			
Casing ID:		930899265			
Layer:		1			
Open Hole o		PLASTIC			
Depth From:	:	0			
Depth To:	4	1.5			
Casing Dian		2.5			
Casing Dian		cm			
Casing Dept	in UOIVI:	m			
 Construction	n Record - Screen				
	n Recora - Screen				
Screen ID:		933424489			
Layer:		1			
Slot:		10			
Screen Top	Denth:	1.5			
Screen For		4.5			
Screen Mate		5			
Screen Dept		m			
Screen Dian		cm			
Screen Dian		3.4			
	101011				
Water Detail	s				
Water ID:		934086064			
Layer:		1			
Kind Code:		1			
Kind:		FRESH			
Water Found	d Depth:	4.5			
	d Depth UOM:	m			
	•				
Hole Diamet	er				
Hole ID:		11852514			
Diameter:		8.3			
Depth From:	:	0			
Depth To:		4.5			
Hole Depth	иом:	m			
Hole Diamet	er UOM:	cm			
<u>96</u>	1 of 1	NNE/217.6	79.8	Burlington & Birch HAMILTON ON	WDSH
Site No.:		X0034			
Region:		WESTCENTRAL			
County:		HAMILTON-WENT	WORTH		
Concession		TIMINIE TON-VVENT	***************************************		
Lot:	•	Burlington & Birch			
Easting::		594450			
Northing::		4790850			
Zone::		17			
Date Closed	l <u>:</u>	1942			
Status::	•	CLOSED			
Classification	on::		IUMAN IMPACT-R	RURAL MUNICIPAL/DOMESTIC WASTE - CLOSED >20 YRS	
%Commeric		n/a			
%Domestick		n/a			
%LiquidWst		n/a			

n/a

n/a

n/a

n/a

n/a

%LiquidWste Rec::

%Other Wste Rec::

%HazardousWste Rec::

%Non-haz.Wste Rec::

%Sewage/Sludge Rec::

Мар Кеу	Number of Records	Direction/ Distance (m)	Elevation (m)	Site	DB
<u>97</u>	1 of 8	W/221.6	80.8	STOLK MACHINE SHOP 400 WENTWORTH STREET NORTH HAMILTON ON L8L 5X6	GEN
PO Box Num Status: Country: Generator # Approval Yr SIC Code: SIC Descrip	: s::	ON0669401 94,95,96,97,98,99,0 3081 MACHINE SHOP II			
Details Waste Code Waste Desc		213 PETROLEUM DIST	TILLATES		
Waste Code Waste Desc		252 WASTE OILS & LU	BRICANTS		
Waste Code Waste Desc		253 EMULSIFIED OILS			
97	2 of 8	W/221.6	80.8	WILKINSON AND KOMPASS LIMITED 400 WENTWORTH STREET NORTH HAMILTON ON L8L 5W3	GEN
PO Box Nun Status: Country: Generator # Approval Yr SIC Code: SIC Descrip	: :s::	ON0710600 86,87,88,89,90 5621 HARDWARE, WHO	DLESALE		
Details Waste Code Waste Desc		252 WASTE OILS & LU	IBRICANTS		
97	3 of 8	W/221.6	80.8	WILKINSON AND KOMPASS LIMITED 42-182 400 WENTWORTH STREET NORTH HAMILTON ON L8L 5W3	GEN
PO Box Num Status: Country: Generator # Approval Yr SIC Code: SIC Descrip	: s::	ON0710600 94,95,96 5621 HARDWARE, WHO	DLESALE		
Details Waste Code Waste Desc		252 WASTE OILS & LU	IBRICANTS		
97	4 of 8	W/221.6	80.8	WILKINSON AND KOMPASS LIMITED 400 WENTWORTH STREET NORTH	GEN

DB Map Key Number of Direction/ Elevation Site Records Distance (m) (m)

**HAMILTON ON L8L 5X6** 

PO Box Num:

Status: Country: Generator #:

ON0710600

Approval Yrs::

92,93,97,98,99,00,01

SIC Code: 5621

SIC Description: HARDWARE, WHOLESALE

--Details--

Waste Code: 252

Waste Description: WASTE OILS & LUBRICANTS

97 5 of 8 W/221.6 80.8 Modern Elevator Innovations Inc. 400 Wentworth St N

hamilton ON L8L 5W3

**GEN** 

SCT

SCT

Order No: 20161213053

PO Box Num:

Status: Country: Generator #:

ON5790378 Approval Yrs:: 02,03,04,05,06 SIC Code:

SIC Description:

--Details--

Waste Code: 252

WASTE OILS & LUBRICANTS Waste Description:

Waste Code:

Waste Description: PAINT/PIGMENT/COATING RESIDUES

Waste Code: 213

Waste Description: PETROLEUM DISTILLATES

97 6 of 8 W/221.6 80.8 ADVANTAGE STEEL PROCESSING INC

400 Wentworth St N Hamilton ON L8L 5W3

1997 Established: Plant Size (ft2): 0

Employment: 6

--Details--

Description: Cold-Rolled Steel Shape Manufacturing

SIC/NAICS Code: 331221

W/221.6 80.8 97 7 of 8 Main Steel

400 Wentworth St N Unit A

Hamilton ON L8L 5W3

Established: 1996 Plant Size (ft2): 20 Employment:

DB Map Key Number of Direction/ Elevation Site Records Distance (m) (m)

--Details--

Description: Cold-Rolled Steel Shape Manufacturing

SIC/NAICS Code: 331221

97 8 of 8 W/221.6 80.8 Stoney Creek Mould Inc.

400 Wentworth St N Hamilton ON L8L 5W3 SCT

Order No: 20161213053

01-AUG-81 Established: Plant Size (ft2): 12000

Employment:

--Details--

Description: Other Printing SIC/NAICS Code: 323119

Description: All Other Plastic Product Manufacturing

SIC/NAICS Code: 326198

Description: Commercial Screen Printing

SIC/NAICS Code: 323113

Description: All Other Plastic Product Manufacturing

SIC/NAICS Code: 326198

Description: Other Specialized Design Services

SIC/NAICS Code: 541490

79.8 98 1 of 1 E/224.7 **WWIS** ON

Well ID: 6804309

Construction Date:: Industrial Primary Water Use::

Sec. Water Use:: Final Well Status:: Water Supply

Specific Capacity::

HAMILTON CITY Municipality: WENTWORTH County:

Bore Hole Information

10481770 Bore Hole ID: DP2BR: 47 Code OB:

Code OB Description: Bedrock

Open Hole:

Date Completed: 26-JUL-57

Remarks:

Zone: 17 594644.5 East 83: North 83: 4790676 **UTMRC**:

**UTMRC** Description: unknown UTM

Location Method: p9

Org CS: Elevation: 79.69

Elevrc: Elevrc Description:

**Location Source Date:** Source Revision Comment: Lot:

Concession: Concession Name: Easting NAD83:: Northing NAD83:: Zone::

UTM Reliability::

Elevation DB Map Key Number of Direction/ Site Records Distance (m) (m)

Improvement Location Source: Improvement Location Method:

Supplier Comment: Spatial Status:

Overburden and Bedrock Materials Interval

Formation ID: 932676069

Layer:

General Color:

Most Common Material: CLAY **FILL** Other Materials:

Other Materials:

Formation Top Depth: 0 Formation End Depth: 4 Formation End Depth UOM: ft

932676070 Formation ID: Layer: General Color: **GREY** 

CLAY

Most Common Material: Other Materials: Other Materials:

Formation Top Depth: 4 47 Formation End Depth: Formation End Depth UOM: ft

932676071 Formation ID: Layer: General Color: RED SHALE

Most Common Material: Other Materials:

Other Materials: Formation Top Depth: 47 Formation End Depth: 155 Formation End Depth UOM: ft

Method of Construction & Well

Use

**Method Construction ID:** 

966804309 **Method Construction Code:** 

Method Construction: Cable Tool

Other Method Construction:

Pipe Information

11030340 Pipe ID:

Casing Number:

Comment: Alt Name:

Construction Record - Casing

930787191 Casing ID: Layer:

Open Hole or Material: **STEEL** 

Depth From:

Depth To: 57 Casing Diameter: 6 inch Casing Diameter UOM: Casing Depth UOM: ft

930787192 Casing ID:

Layer:

Map Key	Number of Records	Direction/ Distance (m)	Elevation (m)	Site	DB
Open Hole o		OPEN HOLE			
Depth To:		155			
Casing Diam	eter:	6			
Casing Diam		inch			
Casing Dept	h UOM:	ft			
Well Yield Te	esting				
Pump Test II	D:	996804309			
Pump Set At	:	•			
Static Level:	fton Dumanina	8			
	fter Pumping: ed Pump Depth:	100			
Pumping Ra		12			
Flowing Rate		12			
	ed Pump Rate:				
Levels UOM:		ft			
Rate UOM:		GPM			
	After Test Code:	1			
Water State		CLEAR			
Pumping Test Pumping Du		1 1			
Pumping Du		30			
Flowing:		N			
Water Detail:	S				
Water ID:		933972916			
Layer:		1			
Kind Code:		1			
Kind:	I Donath	FRESH			
Water Found	Depth: Depth UOM:	6 ft			
	реритоот.				
Water ID:		933972917			
Layer:		2			
Kind Code:		1			
Kind:	I Danth.	FRESH			
Water Found	г Deptn: I Depth UOM:	45 ft			
	реритоот.				
Water ID:		933972918			
Layer:		3			
Kind Code:		2			
Kind:	I Danth.	SALTY			
Water Found	ι Deptn: I Depth UOM:	82 ft			
	Верит ООТ.				
Water ID:		933972919			
Layer:		4			
Kind Code:		2			
Kind: Water Found	I Denth:	SALTY 118			
	Depth UOM:	ft			
Water ID:		933972920			
Layer:		5			
Kind Code:		2			
Kind:	I Donth:	SALTY 147			
Water Found	Depth UOM:	ft			

Map Key	Number of Records	Direction/ Distance (m)	Elevation (m)	Site	DB
99	1 of 3	SSE/227.0	79.8	DENNIS ALFRED RODGERS SALVAGE 61 PRINCESS STREET HAMILTON ON L8L 3K8	GEN
PO Box Num Status:	n:				
Country: Generator #:		ON0587700			
Approval Yrs		86,87,88,89,90			
SIC Code:	·	4599	-D\/		
SIC Descript	uon:	OTHER TRANS. SI	ERV.		
Details Waste Code	•	112			
Waste Desci		ACID WASTE - HE	AVY METALS		
99	2 of 3	SSE/227.0	79.8	DENNIS ALFRED RODGERS SALVAGE 61 PRINCESS STREET HAMILTON ON L8L 3K8	GEN
PO Box Nun Status:	n:				
Country:					
Generator #:		ON0587700	24		
Approval Yrs	S::	92,93,97,98,99,00,0 4599	JI		
SIC Descript	tion:	OTHER TRANS. SI	ERV.		
Details Waste Code		112			
Waste Desci		ACID WASTE - HE	AVY METALS		
99	3 of 3	SSE/227.0	79.8	DENNIS ALFRED RODGERS SALVAGE 12-135 61 PRINCESS STREET HAMILTON ON L8L 3K8	GEN
PO Box Num Status:	n:				
Country:					
Generator #:		ON0587700			
Approval Yr: SIC Code:	s::	94,95,96 4599			
SIC Descript	tion:	OTHER TRANS. SI	ERV.		
Details		440			
Waste Code. Waste Desci		112 ACID WASTE - HE	AVY METALS		
100	1 of 1	E/227.5	79.8	Brander Truck <unofficial> 777 Brant St. Hamilton ON</unofficial>	SPL
Ref NO:		1323-5LUPNF			
Contaminan		15			
Contaminan Contaminan		HYDRAULIC OIL 4 L			
Incident Cau		Pipe Or Hose Leak			
Incident Dt:		4/22/2003			

Map Key Number of Direction/ Elevation Site DB
Records Distance (m) (m)

Incident Reason:: Equipment Failure

Incident Summary:: Brander Truck-4 L hydraulic oil to gnd,clnd up

MOE Reported Dt:4/22/2003Environmental Impact::Not AnticipatedNature of Impact::Soil Contamination

Receiving Medium::LandSAC Action Class:Spill to LandSector Source Type:OtherSite Municipality:Hamilton

101 1 of 2 NE/227.7 79.8 PHILIP ENTERPRISES

BURLINGTON AND BIRCH OR SHERMAN HAMILTON WASTE DISPOSAL SITE.

SPL

SPL

**ANDR** 

Order No: 20161213053

HAMILTON CITY ON

**Ref NO:** 18708

Contaminant Code: Contaminant Name: Contaminant Quantity:

Incident Cause:: OTHER TRANSPORTATION ACCIDENT

Incident Dt: 5/18/1989

Incident Reason:: EQUIPMENT FAILURE

Incident Summary:: PHILIP ENTERPRISES - 2 TONNES CALCIUM HYDROXIDE TO ROAD.

**MOE Reported Dt:** 5/18/1989

Environmental Impact::
Nature of Impact::

Receiving Medium:: LAND

SAC Action Class: Sector Source Type:

Site Municipality: 16101

101 2 of 2 NE/227.7 79.8 TRANSPORT TRUCK

BURLINGTON AT BIRCH MOTOR VEHICLE

(OPERATING FLUID) HAMILTON CITY ON

**Ref NO:** 84119

Contaminant Code: Contaminant Name: Contaminant Quantity:

Incident Cause:: OTHER TRANSPORTATION ACCIDENT

*Incident Dt:* 4/15/1993

Incident Reason:: EQUIPMENT FAILURE

Incident Summary:: TRANSPORT TRUCK: DIESEL FUEL SPILL

**MOE Reported Dt:** 4/15/1993

Environmental Impact:: NOT ANTICIPATED

Nature of Impact::

Receiving Medium:: LAND

SAC Action Class:

Sector Source Type:

Site Municipality: 16101

102 1 of 1 NNE/230.5 79.8 Burlington & Birch Dump

Hamilton ON L8L

Legal Description: Barton Con 1 Lots 9-10 pt

Location Description: Burlington & Birch; Burlington St, opp. McKinstry St

Municipality:Hamilton CityCurrent Municipality:Hamilton City

Map Key Number of Direction/ Elevation Site DB
Records Distance (m) (m)

RM: Hamilton-Wentworth Region

Facility:DumpDate Active:1940s

Date Begun:

Date Complete: 1942

Area (Ha): Landfill Type: Group Name:

 Operated By:
 Hamilton C

 Serial:
 MOEE 0034

 NTS:
 30M05

Diameter (m):

## Historical Summary:

Burlington & Birch Dump MOEE 1994 Burlington & Birch cited as a closed waste disposal site in ([Ontario Ministry of the Environment [1994] Waste disposal site inventory, [Toronto]: Ontario Environment, 1994., i, 196 p.: maps. ISBN 0772984093 97). 1996 MapArt Datapoint plots to Burlington St, opp. McKinstry St ([1996] MapArt Corporation, Golden Horseshoe Atlas, 1996 Edition, ISBN 1-55198-384-2).

Waste Type: UTM X Nad 27: UTM Y Nad 27: UTM Zone:

103 1 of 2 NW/232.4 80.8 ORMOND INDUSTRIAL TOOLS LIMITED
41 NIAGARA STREET
HAMILTON ON

PO Box Num: Status: Country:

 Generator #:
 ON1156301

 Approval Yrs::
 2013

 SIC Code:
 417230

SIC Description: INDUSTRIAL MACHINERY, EQUIPMENT AND SUPPLIES WHOLESALER-DISTRIBUTORS

--Details--

Waste Code: 252

Waste Description: WASTE OILS & LUBRICANTS

Waste Code: 213

Waste Description: PETROLEUM DISTILLATES

103 2 of 2 NW/232.4 80.8 ORMOND INDUSTRIAL TOOLS LIMITED 41 NIAGARA STREET

**HAMILTON ON L8L 6A3** 

Order No: 20161213053

PO Box Num:

Status:RegisteredCountry:CanadaGenerator #:ON1156301Approval Yrs::As of Sep 2016

SIC Code: SIC Description:

--Details--

Waste Code: 213 I

Waste Description: Petroleum distillates

Waste Code: 213 L

Waste Description: Petroleum distillates

Map Key Number of Direction/ Elevation Site DB Records Distance (m) (m)

Waste Code: 252 L

Waste Description: Waste crankcase oils and lubricants

104 1 of 9 NW/236.2 80.8 ORMOND INDUSTRIAL TOOLS LIMITED

41 NIAGARA STREET HAMILTON ON L8L 6A3 GEN

GEN

Order No: 20161213053

PO Box Num: Status:

 Country:
 Generator #:
 ON1156301

 Approval Yrs::
 2009

 SIC Code:
 417230

SIC Description: Industrial Machinery Equipment and Supplies Wholesaler-Distributors

--Details--

Waste Code: 213

Waste Description: PETROLEUM DISTILLATES

Waste Code: 252

Waste Description: WASTE OILS & LUBRICANTS

104 2 of 9 NW/236.2 80.8 ORMOND INDUSTRIAL TOOLS LIMITED

41 NIAGARA STREET HAMILTON ON L8L 6A3

PO Box Num:

Status: Country: Generator #:

Generator #: ON1156301 Approval Yrs:: As of May 2015

SIC Code: SIC Description:

--Details--

Waste Code: 213

Waste Description: Petroleum distillates

Waste Code: 252

Waste Description: Waste crankcase oils and lubricants

104 3 of 9 NW/236.2 80.8 ORMOND INDUSTRIAL TOOLS LIMITED

41 NIAGARA STREET HAMILTON ON L8L 6A3

PO Box Num:

Status: Country:

Generator #: ON1156301

**Approval Yrs::** 99,00,01,02,03,04,05,06,07,08

**SIC Code:** 5731

SIC Description: IND. MACHINERY, WH.

--Details--

Waste Code: 21

Waste Description: PETROLEUM DISTILLATES

Number of Direction/ Site DB Map Key Elevation

Records 252 Waste Code:

Waste Description: WASTE OILS & LUBRICANTS

ORMOND INDUSTRIAL TOOLS LIMITED 104 4 of 9 NW/236.2 80.8

> 41 NIAGARA STREET **HAMILTON ON L8L 6A3**

GEN

**GEN** 

**GEN** 

Order No: 20161213053

PO Box Num: Status: Country:

Generator #: ON1156301 2010 Approval Yrs:: SIC Code: 417230

Industrial Machinery Equipment and Supplies Wholesaler-Distributors SIC Description:

Distance (m)

--Details--

Waste Code: 213

PETROLEUM DISTILLATES Waste Description:

Waste Code: 252

Waste Description: WASTE OILS & LUBRICANTS

NW/236.2 80.8 ORMOND INDUSTRIAL TOOLS LTD. 104 5 of 9

41 NIAGARA STREET

**HAMILTON ON L8L 6A3** 

PO Box Num: Status:

Country:

ON1156301 Generator #: Approval Yrs:: 94,95,96,97,98

SIC Code: 5731

IND. MACHINERY, WH. SIC Description:

--Details--

213 Waste Code:

Waste Description: PETROLEUM DISTILLATES

Waste Code:

Waste Description: WASTE OILS & LUBRICANTS

104 6 of 9 NW/236.2 80.8 ORMOND INDUSTRIAL TOOLS LIMITED

41 NIAGARA STREET

**HAMILTON ON L8L 6A3** 

PO Box Num:

Status: Country:

ON1156301 Generator #: Approval Yrs:: 2011 SIC Code: 417230

SIC Description: Industrial Machinery Equipment and Supplies Wholesaler-Distributors

--Details--

Waste Code: 252

Waste Description: WASTE OILS & LUBRICANTS

Waste Code: 213

Number of Direction/ Site DB Map Key Elevation Records Distance (m) PETROLEUM DISTILLATES Waste Description: 104 7 of 9 NW/236.2 80.8 ORMOND INDUSTRIAL TOOLS LIMITED **GEN** 41 NIAGARA STREET HAMILTON ON L8L 6A3 PO Box Num: Status: Country: Generator #: ON1156301 Approval Yrs:: 2012 417230 SIC Code: SIC Description: Industrial Machinery Equipment and Supplies Wholesaler-Distributors --Details--Waste Code: 252 WASTE OILS & LUBRICANTS Waste Description: 213 Waste Code: Waste Description: PETROLEUM DISTILLATES NW/236.2 80.8 104 8 of 9 **Bolton Services** SCT 41 Niagara St Hamilton ON L8L 6A3 Established: 1963 Plant Size (ft2): Employment: --Details--Description: Machine Shops SIC/NAICS Code: 332710 Description: Turned Product and Screw, Nut and Bolt Manufacturing SIC/NAICS Code: 332720 Description: Commercial and Industrial Machinery and Equipment (except Automotive and Electronic) Repair and Maintenance SIC/NAICS Code: 811310 104 9 of 9 NW/236.2 80.8 **Bolton Services** SCT 41 Niagara St Hamilton ON L8L 6A3 7/1/1963 Established: Plant Size (ft2): Employment: --Details--

Machine Shops Description: SIC/NAICS Code: 332710

Commercial and Industrial Machinery and Equipment (except Automotive and Electronic) Repair and Maintenance Description:

Order No: 20161213053

SIC/NAICS Code: 811310

Description: Turned Product and Screw, Nut and Bolt Manufacturing

SIC/NAICS Code: 332720

Description: Machine Shops Map Key Number of Direction/ Elevation Site DB
Records Distance (m) (m)

SIC/NAICS Code: 332710

105 1 of 1 NNW/237.4 79.8 ON BORE

Borehole ID: 623342 Type: Borehole

Use:Geotechnical/Geological InvestigationStatus::Drill Method::Power augerUTM Zone::17Easting::594144Northing::4791043

Location Accuracy:: Orig. Ground Elev m:: 79.6
Elev. Reliability Note:: DEM Ground Elev m:: 80.2

Total Depth m:: 16.9 Primary Name::
Township:: Concession::
Lot:: Municipality:

Completion Date:: OCT-1968 Static Water Level:: -999.9

Primary Water Use:: Not Used Sec. Water Use::

<u>--Details--</u> **Stratum ID:** 218429134 **Top Depth(m):** 0.0

Bottom Depth(m): 0.9 Stratum Desc: FILL,CLAY,SILT. BROWN,MAN-MADE,FIRM,

AGE POST-GLACIAL.

 Stratum ID:
 218429135
 Top Depth(m):
 0.9

 Bottom Depth(m):
 2.9
 Stratum Desc:
 FILL,CINDERS. BLACK,MAN-MADE,LOOSE,

Stratum Desc: FILL, CINDERS. BLACK, MAN-MADE, LOOSE AGE POST-GLACIAL.

**Stratum ID:** 218429136 **Top Depth(m):** 2.9

Bottom Depth(m): 4.6 Stratum Desc: FILL,CLAY,SILT, CINDERS. BROWN,MAN-

MADE,SOFT, AGE POST-GLACIAL.

 Stratum ID:
 218429137
 Top Depth(m):
 4.6

Bottom Depth(m): 5.2 Stratum Desc: CLAY,ORGANIC. BLUE,LACUSTRINE,FIRM,

AGE GLACIAL.

 Stratum ID:
 218429138
 Top Depth(m):
 5.2

 Bottom Depth(m):
 8.5
 Stratum Desc:
 CLAY,SILT. BROWN,VERY SOFT,AGE

GLACIAL.

**Stratum ID:** 218429139 **Top Depth(m):** 8.5

Bottom Depth(m): 13.1 Stratum Desc: CLAY,GRAVEL. GREEN,FIRM,AGE GLACIAL.

**Stratum ID:** 218429140 **Top Depth(m):** 13.1

Bottom Depth(m): 14.6 Stratum Desc: CLAY,SILT,GRAVEL. GREEN,VERY

SOFT,AGE GLACIAL.

**Stratum ID:** 218429141 **Top Depth(m):** 14.6

Bottom Depth(m): 16.9 Stratum Desc: SILT. GREEN, VERY HARD, AGE GLACIAL.

0000007000300080009500300150006001700

Order No: 20161213053

290028000800430028004802

106 1 of 2 N/237.7 79.8 ORMOND INDUSTRIAL TOOLS LTD.

622 BURLINGTON ST. E. PO BOX 465 STN B. HAMILTON-WENTHWORTH ON L8L 7V6

PO Box Num: Status: Country:

Generator #: ON1156300

Approval Yrs:: 89 SIC Code: 5731

SIC Description: IND. MACHINERY, WH.

Map Key	Number of Records	Direction/ Distance (m)	Elevation (m)	Site	DB
Details Waste Code Waste Descr		213 PETROLEUM DIST	TILLATES		
106	2 of 2	N/237.7	79.8	ORMOND (OUT OF BUS) 29-424 622 BURLINGTON ST. E. PO BOX 465 STN B. HAMILTON-WENTHWORTH ON L8L 7V6	GEN
PO Box Nun	n:				
Status: Country:					
Generator #: Approval Yr		ON1156300 92,93,94,95,96,97,9	28		
SIC Code:		5731	90		
SIC Descript	tion:	IND. MACHINERY,	WH.		
Details					
Waste Code Waste Desci		213 PETROLEUM DIST	TILLATES		
Waste Code		252			
Waste Desci	ription:	WASTE OILS & LU	BRICANTS		
107	1 of 2	NE/239.7	79.9	CARTER WELDING SUPPLIES 605 BURLINGTON ST E HAMILTON ON	EXP
Instance ID: TSSA Progra Maximum Ha Facility Type	am Area: azard Rank: e:	67670			
Expired Date Instance Nu		11071798			
Instance Typ	oe:	FS Propane Tank EXPIRED			
Status: Description:		FS Propane Tank			
107	2 of 2	NE/239.7	79.9	CARTER WELDING SUPPLIES 605 BURLINGTON ST E HAMILTON ON	EXP
Instance ID: TSSA Progra Maximum Ha Facility Type	am Area: azard Rank: e:	381488			
Expired Date	e <i>:</i>	9193389			
Instance Null Instance Typ		FS Facility			
Status:		EXPIRED	entr - Cylr Eill		
Description:		FS Propane Refill C	onu - Cyn Fill		
108	1 of 1	SSE/241.2	79.8	RUDY'S AUTO SERVICE 95 EARL ST HAMILTON ON L8L 6L4	RST
Code:		01186800			
Facility:		SERVICE STATION	NS-GASOLINE, OI	L & NATURAL GAS	

DB Map Key Number of Direction/ Elevation Site Records Distance (m) (m)

Description: List Name:

> 109 1 of 1 ENE/242.9 79.8 Philip Enterprises Inc. **NPRI** 1579 Burlington Street East

Hamilton ON L8H 3L2

Longitude: -79.8331 NPRI #: 0000005664 Year: 1999 Latitude: 43.2642

--Details--

Units: tonnes

Air: Water:

Substances Released:

Cadmium (and its compounds)

Land:

Units: tonnes

Air: Water:

Substances Released:

Chromium (and its compounds)

Land:

Units: tonnes

Air: Water:

Substances Released: Lead (and its compounds)

Land:

Units: tonnes

Air: Water:

Substances Released: Zinc (and its compounds)

Land:

1 of 1 WSW/245.6 81.0 110 **WWIS** 

**HAMILTON ON** 

Concession Name:

Easting NAD83::

Northing NAD83::

UTM Reliability::

Order No: 20161213053

Concession:

Zone::

Well ID: 7240882 Lot:

Construction Date::

Primary Water Use:: Test Hole Sec. Water Use:: Monitoring Final Well Status:: Test Hole

Specific Capacity:: Municipality: HAMILTON CITY (BARTON)

County: WENTWORTH

**Bore Hole Information** 

Bore Hole ID: 1005337640

DP2BR: Code OB:

Code OB Description:

Open Hole:

Date Completed: 13-FEB-15

Remarks: 17 Zone: East 83: 593916 4790473 North 83:

UTMRC: 4

UTMRC Description: margin of error : 30 m - 100 m

Location Method: wwr Org CS: UTM83

Elevation: Elevrc:

Elevrc Description: Location Source Date: Source Revision Comment: Improvement Location Source: Improvement Location Method:

Supplier Comment: Spatial Status:

**--**

Overburden and Bedrock Materials Interval

-

Formation ID: 1005601727
Layer: 1
General Color: RED
Most Common Material: SILT
Other Materials: SAND
Other Materials: DENSE

Other Materials: DE
Formation Top Depth: 0
Formation End Depth: 14
Formation End Depth UOM: ft

**Formation ID:** 1005601728

Layer:2General Color:REDMost Common Material:SHALEOther Materials:HARDOther Materials:

Formation Top Depth: 14
Formation End Depth: 27.5
Formation End Depth UOM: ft

Annular Space/Abandonment

Sealing Record

Plug ID: 1005601736

 Layer:
 1

 Plug From:
 0

 Plug To:
 .5

 Plug Depth UOM:
 ft

**Plug ID:** 1005601737

 Layer:
 2

 Plug From:
 .5

 Plug To:
 16.5

 Plug Depth UOM:
 ft

**Plug ID:** 1005601738

 Layer:
 3

 Plug From:
 16.5

 Plug To:
 27.5

 Plug Depth UOM:
 ft

Method of Construction & Well

**--**

Method Construction ID: 1005601735

Method Construction Code: D

Method Construction: Direct Push

Other Method Construction:

Use

Map Key	Number of Records	Direction/ Distance (m)	Elevation (m)	Site	DB
Pipe Informa	tion				
 Pipe ID: Casing Numl Comment: Alt Name:	ber:	 1005601726 0			
 Construction	Record - Casing				
Casing ID: Layer: Open Hole of Depth From: Depth To: Casing Diam Casing Depth	eter: eter UOM:	1005601731 1 PLASTIC 0 17.5 2 inch ft			
Screen ID: Layer: Slot: Screen Top I Screen End I Screen Depti Screen Diam Screen Diam Hole Diamete Hole ID: Diameter: Depth From:	Depth: rial: h UOM: eter UOM: eter:	 1005601732 1 10 17.5 27.5 5 ft inch 2.25  1005601729 3.75 0 27.5			
Hole Depth U Hole Diamete		ft inch			
111	1 of 63	SSW/247.4	80.8	Siemens Power Generation 30 Milton Avenue Hamilton ON L8L 6E6	CA
Certificate #: Application Y Issue Date: Approval Typ Status: Application T Client Name: Client Addre. Client City:: Client Postal Project Desc Contaminant Emission Co	/ear: pe: Type: ss:: Code:: ription:: s::	9081-7KHQXH 2008 10/31/2008 Air Approved			
<u>111</u>	2 of 63	SSW/247.4	80.8	WESTINGHOUSE CANADA INC. 30 MILTON AVE., LOT 10/CONC. 1 HAMILTON CITY ON L8L 6E6	CA

312

Number of Direction/ Elevation Site DB Map Key Records Distance (m) (m)

Certificate #: 8-2158-92-Application Year: 92 Issue Date: 10/13/1992 Industrial air Approval Type: Status: Approved

Application Type: Client Name:: Client Address:: Client City:: Client Postal Code::

UPGRADE POWER GENERATING TEST FACILITY Project Description::

Nitrogen Oxides, Sulphur Dioxide, Methane (Incl. Hydrocarbons Expr. As Ch4, Carbon Monoxide Contaminants::

Emission Control:: No Controls

111 3 of 63 SSW/247.4 80.8 30 Milton Avenue CA Hamilton ON L8L 6E6

Certificate #: 6757-4N2RGJ

Application Year: 00 Issue Date: 8/14/00 Approval Type: Industrial air Approved Status: Application Type: Amended CofA

Siemens Westinghouse Inc. Client Name::

30 Milton Avenue Client Address:: Client City:: Hamilton Client Postal Code:: L8N 3K2

Project Description:: This application is for an air Certificate of Approval for the installation of a cartridge style dust collector unit for a

manufacturer of power generation equipment. The dust collector is to maintain a negative pressure in the shot peening chamber during operation and to provide the adequate amount of suction to recover shot from the chamber for transfer back to a blast tank for reuse. The duct collection is outside the building. The dust collector is

rated for 2380 CFM at 12" S.P. Filter cartridges total 1200 sq feet for air to cloth ratio of 1:98:1.

Contaminants:: **Emission Control:**:

> WESTINGHOUSE CANADA INC. SSW/247.4 80.8 111 4 of 63 CA 30 MILTON AVENUE

**HAMILTON CITY ON L8L 6E6** 

8-2061-94-Certificate #: Application Year: 94

4/25/1994 Issue Date: Approval Type: Industrial air Status: Approved

Application Type: Client Name:: Client Address:: Client City:: Client Postal Code::

INSTALL (2) NATURAL GAS-FIRED BOILERS Project Description::

Contaminants:: Nitrogen Oxides, Carbon Monoxide

**Emission Control::** 

111 5 of 63 SSW/247.4 80.8 WESTINGHOUSE CANADA INC.(PGC DIV.)

30 MILTON AVENUE

CA

Order No: 20161213053

HAMILTON CITY ON L8L 6E6

Certificate #: 8-2156-91-Application Year: 91 Issue Date: 8/9/1991

Number of Direction/ Elevation Site DB Map Key

Approval Type:

Industrial air

Distance (m)

Status:

Records

Cancelled

Application Type: Client Name:: Client Address:: Client City::

Client Postal Code:: Project Description::

**INSTALL EXHAUST EQUIPMENT** 

Contaminants:: **Emission Control::** 

> 6 of 63 SSW/247.4 WESTINGHOUSE CANADA INC. 111 80.8

(m)

30 MILTON AVENUE **HAMILTON CITY ON L8L 6E6**  CA

**EBR** 

**EBR** 

Order No: 20161213053

Certificate #: 8-2429-95-966

Application Year: 95 1/23/96 Issue Date: Approval Type: Industrial air

Received in 1995, Issued in 1996 Status:

Application Type: Client Name:: Client Address:: Client City:: Client Postal Code::

Project Description:: PAINT SPRAY BOOTH VENTILATION SYSTEM

Mineral Spirits Med., Xylene, Toluene(Pentyl Methane)(Methyl Benzene) Contaminants::

No Controls Emission Control::

7 of 63 SSW/247.4 80.8 111 Siemens Westinghouse Inc.

30 Milton Avenue **HAMILTON ON L8L 6E6** 

Company Name:

Year: 2000

Notice Date: EBR Registry No.: IA00E0805

Ministry Ref. No.:

Notice Type: Instrument

Instrument Type: EPA s. 9 - Approval for discharge into the natural environment other than water (i.e. Air) Proposal Date:

Location: 30 Milton Avenue, Hamilton, Ontario HAMILTON

Siemens Westinghouse Inc.30 Milton Avenue, Hamilton, Ontario, L8N 3K2 Proponent Address:

111 8 of 63 SSW/247.4 80.8 Siemens Power Generation

30 Milton Avenue Hamilton ON L8L 6E6

Company Name:

2009 Year:

Notice Date:

010-8115 EBR Registry No.: Ministry Ref. No.: 8765-7WNLFT Notice Type: Instrument Proposal

Instrument Type: (EPA s. 9) - Approval for discharge into the natural environment other than water (i.e. Air)

Proposal Date: October 19, 2009

30 Milton Avenue Hamilton L8N 3K2 Location:

Proponent Address: 32185 Derry Road West Mississauga Ontario Canada L5N 7A6 Map Key Number of Direction/ Elevation Site DB Records Distance (m) (m) SSW/247.4 80.8 Siemens Canada Limited 111 9 of 63 **EBR** 30 Milton Avenue Hamilton ON L8L 6E6

Company Name:

Year: 2004

Notice Date: EBR Registry No.:

IA04E1019 Ministry Ref. No.: 6188-62EQ9U Notice Type: Instrument Proposal Instrument Type: Approval for discharge into the natural environment other than water (i.e. Air) - EPA s. 9

Proposal Date: 30 Milton Avenue Hamilton Ontario Location:

30 Milton Avenue Hamilton Ontario L8N 3K2 Proponent Address:

111 10 of 63 SSW/247.4 80.8 30 Milton Avenue **EHS** Hamilton ON L8L 6E6

Postal Code: City: Address2: Address1: Provstate:

20110718044 Order No.:

Fire Insur. Maps and/or Site Plans Addit. Info Ordered::

7/27/2011 Report Date: Report Type: Custom Report

Search Radius (km): 0.25

SSW/247.4 111 11 of 63 80.8 30 Milton Way **EHS** Hamilton ON L8L 6E6

Postal Code: City: Address2: Address1: Provstate:

Order No.: 20050114008

Addit. Info Ordered::

1/24/2005 Report Date:

Report Type:

0.25 Search Radius (km):

SSW/247.4 80.8 SIEMENS CANADA LIMITED 12 of 63 111 GEN

30 Milton Ave **HAMILTON ON L8L 6E6** 

Order No: 20161213053

PO Box Num: Status:

Country: Generator #:

ON0187110 Approval Yrs::

03,04,05,06,07,08

SIC Code: 333611

SIC Description: Turbine & Turbine Generator Set Unit Mfg.

--Details--

Waste Code: 264

PHOTOPROCESSING WASTES Waste Description:

Waste Code: 267 Map Key Number of Direction/ Elevation Site DB
Records Distance (m) (m)

Waste Description: ORGANIC ACIDS

Waste Code: 262

Waste Description: DETERGENTS/SOAPS

Waste Code: 262

Waste Description: DETERGENTS/SOAPS

Waste Code: 111

Waste Description: SPENT PICKLE LIQUOR

Waste Code: 123

Waste Description: ALKALINE PHOSPHATES

Waste Code: 241

Waste Description: HALOGENATED SOLVENTS

Waste Code: 266

Waste Description: PHENOLIC WASTES

Waste Code: 112

Waste Description: ACID WASTE - HEAVY METALS

Waste Code: 122

Waste Description: ALKALINE WASTES - OTHER METALS

Waste Code: 146

Waste Description: OTHER SPECIFIED INORGANICS

Waste Code: 148

Waste Description: INORGANIC LABORATORY CHEMICALS

Waste Code: 212

Waste Description: ALIPHATIC SOLVENTS

Waste Code: 221

Waste Description: LIGHT FUELS

Waste Code: 232

Waste Description: POLYMERIC RESINS

Waste Code: 243
Waste Description: PCB'S

Waste Code: 251

Waste Description: OIL SKIMMINGS & SLUDGES

Waste Code: 270

Waste Description: OTHER SPECIFIED ORGANICS

Waste Code: 331

Waste Description: WASTE COMPRESSED GASES

Waste Code: 145

Waste Description: PAINT/PIGMENT/COATING RESIDUES

Waste Code: 211

Waste Description: AROMATIC SOLVENTS

Waste Code: 213

Waste Description: PETROLEUM DISTILLATES

Waste Code: 252

Waste Description: WASTE OILS & LUBRICANTS

Waste Code: 253

Map Key Number of Direction/ Elevation Site DB Records Distance (m) (m)

Waste Description: EMULSIFIED OILS

Waste Code: 263

Waste Description: ORGANIC LABORATORY CHEMICALS

Waste Code: 312

Waste Description: PATHOLOGICAL WASTES

111 13 of 63 SSW/247.4 80.8 Siemens Canada Limited

30 Milton Avenue Hamilton ON **GEN** 

GEN

Order No: 20161213053

PO Box Num:

Status: Country:

 Generator #:
 ON7736783

 Approval Yrs::
 2013

 SIC Code:
 333611

SIC Description: TURBINE AND TURBINE GENERATOR SET UNIT MANUFACTURING

--Details--

Waste Code: 252

Waste Description: WASTE OILS & LUBRICANTS

111 14 of 63 SSW/247.4 80.8 SIEMENS WESTINGHOUSE Inc.

30 MILTON AVENUE HAMILTON ON L8N 3K2

PO Box Num:

Status: Country:

Generator #: ON0187110

Approval Yrs:: 02

SIC Code: SIC Description:

--Details--

Waste Code: 145

Waste Description: PAINT/PIGMENT/COATING RESIDUES

Waste Code: 211

Waste Description: AROMATIC SOLVENTS

Waste Code: 213

Waste Description: PETROLEUM DISTILLATES

Waste Code: 252

Waste Description: WASTE OILS & LUBRICANTS

Waste Code: 253

Waste Description: EMULSIFIED OILS

Waste Code: 263

Waste Description: ORGANIC LABORATORY CHEMICALS

Waste Code: 312

Waste Description: PATHOLOGICAL WASTES

Map Key Number of Direction/ Elevation Site DB Records Distance (m) (m)

111 15 of 63 SSW/247.4 80.8 SIEMENS CANADA LIMITED 30 Milton Ave

30 Milton Ave HAMILTON ON L8L 6E6 **GEN** 

Order No: 20161213053

PO Box Num: Status:

Country:

 Generator #:
 ON0187110

 Approval Yrs::
 2012

 SIC Code:
 333611

SIC Description: Turbine and Turbine Generator Set Unit Manufacturing

--Details--

Waste Code: 221

Waste Description: LIGHT FUELS

Waste Code: 112

Waste Description: ACID WASTE - HEAVY METALS

Waste Code: 146

Waste Description: OTHER SPECIFIED INORGANICS

Waste Code: 145

Waste Description: PAINT/PIGMENT/COATING RESIDUES

Waste Code: 267

Waste Description: ORGANIC ACIDS

Waste Code: 122

Waste Description: ALKALINE WASTES - OTHER METALS

Waste Code: 312

Waste Description: PATHOLOGICAL WASTES

Waste Code: 263

Waste Description: ORGANIC LABORATORY CHEMICALS

Waste Code: 243
Waste Description: PCBS

Waste Code: 213

Waste Description: PETROLEUM DISTILLATES

Waste Code: 251

Waste Description: OIL SKIMMINGS & SLUDGES

Waste Code: 232

Waste Description: POLYMERIC RESINS

Waste Code: 331

Waste Description: WASTE COMPRESSED GASES

Waste Code: 211

Waste Description: AROMATIC SOLVENTS

Waste Code: 252

Waste Description: WASTE OILS & LUBRICANTS

Waste Code: 264

Waste Description: PHOTOPROCESSING WASTES

Waste Code: 262

Waste Description: DETERGENTS/SOAPS

Waste Code: 212

Map Key Number of Direction/ Elevation Site DB Records Distance (m) (m)

Waste Description: ALIPHATIC SOLVENTS

Waste Code: 253

Waste Description: EMULSIFIED OILS

Waste Code: 148

Waste Description: INORGANIC LABORATORY CHEMICALS

Waste Code: 270

Waste Description: OTHER SPECIFIED ORGANICS

Waste Code: 241

Waste Description: HALOGENATED SOLVENTS

111 16 of 63 SSW/247.4 80.8 WESTINGHOUSE CANADA INC.

TURBINE & GENERATOR DIV. 30 MILTON AVE.

**GEN** 

**GEN** 

Order No: 20161213053

HAMILTON ON L8L 6E6

PO Box Num: Status: Country:

 Generator #:
 ON0187108

 Approval Yrs::
 86,87

 SIC Code:
 0000

SIC Description: \*\*\* NOT DEFINED \*\*\*

111 17 of 63 SSW/247.4 80.8 Siemens Canada Limited Siemens Real Estate

30 Milton Avenue

Hamilton ON

PO Box Num:

Status: Country: Generator #:

Generator #: ON7736783
Approval Yrs:: As of April 2014

SIC Code: SIC Description:

--Details--

Waste Code: 252

Waste Description: Waste crankcase oils and lubricants

Waste Code: 243
Waste Description: PCB

111 18 of 63 SSW/247.4 80.8 WESTINGHOUSE CANADA INC. 42-028 GEN

30 MILTON AVENUE HAMILTON ON L8N 3K2

PO Box Num: Status:

Country:
Generator #:

 Generator #:
 ON0187110

 Approval Yrs::
 92,93,94,95,96

**SIC Code:** 3194

SIC Description: TURBINE, ETC. EQUIP.

--Details--

Waste Code: 111

Map Key Number of Direction/ Elevation Site DB
Records Distance (m) (m)

Waste Description: SPENT PICKLE LIQUOR

Waste Code: 112

Waste Description: ACID WASTE - HEAVY METALS

Waste Code: 122

Waste Description: ALKALINE WASTES - OTHER METALS

Waste Code: 123

Waste Description: ALKALINE PHOSPHATES

Waste Code: 145

Waste Description: PAINT/PIGMENT/COATING RESIDUES

Waste Code: 146

Waste Description: OTHER SPECIFIED INORGANICS

Waste Code: 148

Waste Description: INORGANIC LABORATORY CHEMICALS

Waste Code: 211

Waste Description: AROMATIC SOLVENTS

Waste Code: 212

Waste Description: ALIPHATIC SOLVENTS

Waste Code: 213

Waste Description: PETROLEUM DISTILLATES

Waste Code: 232

Waste Description: POLYMERIC RESINS

Waste Code: 241

Waste Description: HALOGENATED SOLVENTS

Waste Code: 243
Waste Description: PCB'S

Waste Code: 252

Waste Description: WASTE OILS & LUBRICANTS

Waste Code: 253

Waste Description: EMULSIFIED OILS

Waste Code: 263

Waste Description: ORGANIC LABORATORY CHEMICALS

Waste Code: 266

Waste Description: PHENOLIC WASTES

Waste Code: 33

Waste Description: WASTE COMPRESSED GASES

111 19 of 63 SSW/247.4 80.8 WESTINGHOUSE CANADA INC

30 MILTON AVENUE HAMILTON ON L8N 3K2 **GEN** 

Order No: 20161213053

PO Box Num: Status:

Country:

Generator #: ON0187110
Approval Yrs:: 97

SIC Code: 3194

SIC Description: TURBINE, ETC. EQUIP.

Map Key Number of Direction/ Elevation Site DB
Records Distance (m) (m)

--Details--

Waste Code: 111

Waste Description: SPENT PICKLE LIQUOR

Waste Code: 112

Waste Description: ACID WASTE - HEAVY METALS

Waste Code: 122

Waste Description: ALKALINE WASTES - OTHER METALS

Waste Code: 123

Waste Description: ALKALINE PHOSPHATES

Waste Code: 145

Waste Description: PAINT/PIGMENT/COATING RESIDUES

Waste Code: 211

Waste Description: AROMATIC SOLVENTS

Waste Code: 212

Waste Description: ALIPHATIC SOLVENTS

Waste Code: 213

Waste Description: PETROLEUM DISTILLATES

Waste Code: 232

Waste Description: POLYMERIC RESINS

Waste Code: 241

Waste Description: HALOGENATED SOLVENTS

Waste Code: 243
Waste Description: PCB'S

Waste Code: 252

Waste Description: WASTE OILS & LUBRICANTS

Waste Code: 253

Waste Description: EMULSIFIED OILS

Waste Code: 263

Waste Description: ORGANIC LABORATORY CHEMICALS

Waste Code: 266

Waste Description: PHENOLIC WASTES

Waste Code: 331

Waste Description: WASTE COMPRESSED GASES

Waste Code: 146

Waste Description: OTHER SPECIFIED INORGANICS

Waste Code: 148

20 of 63

Waste Description: INORGANIC LABORATORY CHEMICALS

SSW/247.4

80.8

WESTINGHOUSE SEE&USE ON0187110 42-319 TURBINE & GENERATOR DIV. 30 MILTON AVE.

HAMILTON ON L8L 6E6

PO Box Num: Status: Country:

111

**GEN** 

Number of Direction/ Elevation Site DB Map Key Records Distance (m) (m) ON0187108 Generator #: Approval Yrs:: 92,93,94,95,96,97 SIC Code: 3199 SIC Description: OTHER MACHINERY 21 of 63 80.8 111 SSW/247.4 **WESTINGHOUSE SEE&USE ON0187110 GEN** TURBINE & GENERATOR DIV. 30 MILTON AVE. HAMILTON ON L8L 6E6 PO Box Num: Status: Country: Generator #: ON0187108 Approval Yrs:: 88,89,90 SIC Code: 3199 SIC Description: OTHER MACHINERY --Details--Waste Code: 112 Waste Description: ACID WASTE - HEAVY METALS Waste Code: ALKALINE WASTES - OTHER METALS Waste Description: Waste Code: 241 HALOGENATED SOLVENTS Waste Description: 22 of 63 SSW/247.4 80.8 WESTINGHOUSE CANADA (SEE&USE 111 GEN ON0187110) **TURBINE & GENERATOR DIVISION 30 MILTON AVENUE HAMILTON ON L8L 6E6** PO Box Num: Status: Country: Generator #: ON0187108 Approval Yrs:: 98 3199 SIC Code: SIC Description: OTHER MACHINERY 111 23 of 63 SSW/247.4 80.8 SIEMENS CANADA LIMITED **GEN** 30 Milton Ave **HAMILTON ON L8L 6E6** PO Box Num: Status: Country: ON0187110 Generator #: 2009 Approval Yrs:: SIC Code: 333611 SIC Description: Turbine and Turbine Generator Set Unit Manufacturing --Details--Waste Code: 112

Order No: 20161213053

Waste Description:

ACID WASTE - HEAVY METALS

Waste Code:

ALKALINE WASTES - OTHER METALS Waste Description:

Map Key Number of Direction/ Elevation Site DB
Records Distance (m) (m)

Waste Code: 145

Waste Description: PAINT/PIGMENT/COATING RESIDUES

Waste Code: 146

Waste Description: OTHER SPECIFIED INORGANICS

Waste Code: 148

Waste Description: INORGANIC LABORATORY CHEMICALS

Waste Code: 211

Waste Description: AROMATIC SOLVENTS

Waste Code: 212

Waste Description: ALIPHATIC SOLVENTS

Waste Code: 213

Waste Description: PETROLEUM DISTILLATES

Waste Code: 22°

Waste Description: LIGHT FUELS

Waste Code: 232

Waste Description: POLYMERIC RESINS

Waste Code: 243
Waste Description: PCBS

Waste Code: 251

Waste Description: OIL SKIMMINGS & SLUDGES

Waste Code: 252

Waste Description: WASTE OILS & LUBRICANTS

Waste Code: 253

Waste Description: EMULSIFIED OILS

Waste Code: 262

Waste Description: DETERGENTS/SOAPS

Waste Code: 263

Waste Description: ORGANIC LABORATORY CHEMICALS

Waste Code: 264

Waste Description: PHOTOPROCESSING WASTES

Waste Code: 267

Waste Description: ORGANIC ACIDS

Waste Code: 270

Waste Description: OTHER SPECIFIED ORGANICS

Waste Code: 312

Waste Description: PATHOLOGICAL WASTES

Waste Code: 331

Waste Description: WASTE COMPRESSED GASES

111 24 of 63 SSW/247.4 80.8 SIEMENS WESTINGHOUSE 30 MILTON AVENUE

**HAMILTON ON L8N 3K2** 

PO Box Num: Status:

Map Key Number of Direction/ Elevation Site DB
Records Distance (m) (m)

 Country:

 Generator #:
 ON0187110

 Approval Yrs::
 98,99,00,01

 SIC Code:
 3194

SIC Description: TURBINE, ETC. EQUIP.

--Details--

Waste Code: 111

Waste Description: SPENT PICKLE LIQUOR

Waste Code: 112

Waste Description: ACID WASTE - HEAVY METALS

Waste Code: 122

Waste Description: ALKALINE WASTES - OTHER METALS

Waste Code: 123

Waste Description: ALKALINE PHOSPHATES

Waste Code: 145

Waste Description: PAINT/PIGMENT/COATING RESIDUES

Waste Code: 146

Waste Description: OTHER SPECIFIED INORGANICS

Waste Code: 148

Waste Description: INORGANIC LABORATORY CHEMICALS

Waste Code: 211

Waste Description: AROMATIC SOLVENTS

Waste Code: 212

Waste Description: ALIPHATIC SOLVENTS

Waste Code: 213

Waste Description: PETROLEUM DISTILLATES

Waste Code: 232

Waste Description: POLYMERIC RESINS

Waste Code: 24

Waste Description: HALOGENATED SOLVENTS

Waste Code: 243
Waste Description: PCB'S

Waste Code: 252

Waste Description: WASTE OILS & LUBRICANTS

Waste Code: 253

Waste Description: EMULSIFIED OILS

Waste Code: 263

Waste Description: ORGANIC LABORATORY CHEMICALS

Waste Code: 266

Waste Description: PHENOLIC WASTES

Waste Code: 312

Waste Description: PATHOLOGICAL WASTES

Waste Code: 331

Waste Description: WASTE COMPRESSED GASES

Map Key Number of Direction/ Elevation Site DB Records Distance (m) (m)

111 25 of 63 SSW/247.4 80.8 WESTINGHOUSE CANADA INC.

30 MILTON AVE. HAMILTON ON L8L 6E6 **GEN** 

**GEN** 

Order No: 20161213053

PO Box Num:

Status: Country:

 Generator #:
 ON0187110

 Approval Yrs::
 88,89

 SIC Code:
 3194

SIC Description: TURBINE, ETC. EQUIP.

--Details--

Waste Code: 112

Waste Description: ACID WASTE - HEAVY METALS

Waste Code: 122

Waste Description: ALKALINE WASTES - OTHER METALS

Waste Code: 123

Waste Description: ALKALINE PHOSPHATES

Waste Code: 145

Waste Description: PAINT/PIGMENT/COATING RESIDUES

Waste Code: 211

Waste Description: AROMATIC SOLVENTS

Waste Code: 241

Waste Description: HALOGENATED SOLVENTS

Waste Code: 252

Waste Description: WASTE OILS & LUBRICANTS

Waste Code: 253

Waste Description: EMULSIFIED OILS

Waste Code: 331

Waste Description: WASTE COMPRESSED GASES

Waste Code: 213

Waste Description: PETROLEUM DISTILLATES

111 26 of 63 SSW/247.4 80.8 SIEMENS CANADA LIMITED

30 Milton Ave

HAMILTON ON L8L 6E6

PO Box Num: Status:

 Country:
 Generator #:
 ON0187110

 Approval Yrs::
 2011

 SIC Code:
 333611

SIC Description: Turbine and Turbine Generator Set Unit Manufacturing

--Details--

Waste Code: 270

Waste Description: OTHER SPECIFIED ORGANICS

Waste Code: 252

Waste Description: WASTE OILS & LUBRICANTS

Map Key Number of Direction/ Elevation Site DB
Records Distance (m) (m)

Waste Code: 213

Waste Description: PETROLEUM DISTILLATES

Waste Code: 264

Waste Description: PHOTOPROCESSING WASTES

Waste Code: 251

Waste Description: OIL SKIMMINGS & SLUDGES

Waste Code: 221

Waste Description: LIGHT FUELS

Waste Code: 145

Waste Description: PAINT/PIGMENT/COATING RESIDUES

Waste Code: 263

Waste Description: ORGANIC LABORATORY CHEMICALS

Waste Code: 232

Waste Description: POLYMERIC RESINS

Waste Code: 253

Waste Description: EMULSIFIED OILS

Waste Code: 122

Waste Description: ALKALINE WASTES - OTHER METALS

Waste Code: 312

Waste Description: PATHOLOGICAL WASTES

Waste Code: 267

Waste Description: ORGANIC ACIDS

Waste Code: 243
Waste Description: PCBS

Waste Code: 262

Waste Description: DETERGENTS/SOAPS

Waste Code: 211

Waste Description: AROMATIC SOLVENTS

Waste Code: 146

Waste Description: OTHER SPECIFIED INORGANICS

Waste Code: 112

Waste Description: ACID WASTE - HEAVY METALS

Waste Code: 241

Waste Description: HALOGENATED SOLVENTS

Waste Code: 331

Waste Description: WASTE COMPRESSED GASES

Waste Code: 212

Waste Description: ALIPHATIC SOLVENTS

Waste Code: 148

Waste Description: INORGANIC LABORATORY CHEMICALS

111 27 of 63 SSW/247.4 80.8 SIEMENS CANADA LIMITED

30 Milton Ave HAMILTON ON L8L 6E6

Elevation Site Map Key Number of Direction/

Records

Distance (m) (m) DB

Order No: 20161213053

PO Box Num: Status: Country:

ON0187110 Generator #: Approval Yrs:: 2010 333611 SIC Code:

SIC Description: Turbine and Turbine Generator Set Unit Manufacturing

--Details--

Waste Code: 221

LIGHT FUELS Waste Description:

Waste Code: 145

PAINT/PIGMENT/COATING RESIDUES Waste Description:

Waste Code:

PATHOLOGICAL WASTES Waste Description:

253 Waste Code:

Waste Description: **EMULSIFIED OILS** 

Waste Code:

Waste Description: POLYMERIC RESINS

Waste Code:

HALOGENATED SOLVENTS Waste Description:

Waste Code: 146

OTHER SPECIFIED INORGANICS Waste Description:

Waste Code: 213

PETROLEUM DISTILLATES Waste Description:

Waste Code:

ALKALINE WASTES - OTHER METALS Waste Description:

262 Waste Code:

Waste Description: **DETERGENTS/SOAPS** 

Waste Code:

Waste Description: WASTE COMPRESSED GASES

Waste Code:

Waste Description: ACID WASTE - HEAVY METALS

264 Waste Code:

PHOTOPROCESSING WASTES Waste Description:

Waste Code:

OTHER SPECIFIED ORGANICS Waste Description:

Waste Code:

INORGANIC LABORATORY CHEMICALS Waste Description:

Waste Code: 267

ORGANIC ACIDS Waste Description:

Waste Code:

ORGANIC LABORATORY CHEMICALS Waste Description:

Waste Code:

WASTE OILS & LUBRICANTS Waste Description:

Waste Code: 211 Map Key Number of Direction/ Elevation Site DB

Waste Description: AROMATIC SOLVENTS

Distance (m)

Waste Code: 243
Waste Description: PCBS

Records

Waste Code: 212

Waste Description: ALIPHATIC SOLVENTS

Waste Code: 251

Waste Description: OIL SKIMMINGS & SLUDGES

111 28 of 63 SSW/247.4 80.8 WESTINGHOUSE CANADA INC.

30 MILTON AVE. P.O. BOX 2510, STN A HAMILTON ON L8L 6E6

Order No: 20161213053

PO Box Num:

Status: Country:

 Generator #:
 ON0187110

 Approval Yrs::
 90

 SIC Code:
 3194

SIC Description: TURBINE, ETC. EQUIP.

--Details--

Waste Code: 111

Waste Description: SPENT PICKLE LIQUOR

Waste Code: 112

Waste Description: ACID WASTE - HEAVY METALS

Waste Code: 122

Waste Description: ALKALINE WASTES - OTHER METALS

Waste Code: 123

Waste Description: ALKALINE PHOSPHATES

Waste Code: 145

Waste Description: PAINT/PIGMENT/COATING RESIDUES

Waste Code: 211

Waste Description: AROMATIC SOLVENTS

Waste Code: 212

Waste Description: ALIPHATIC SOLVENTS

Waste Code: 213

Waste Description: PETROLEUM DISTILLATES

Waste Code: 232

Waste Description: POLYMERIC RESINS

Waste Code: 241

Waste Description: HALOGENATED SOLVENTS

Waste Code: 252

Waste Description: WASTE OILS & LUBRICANTS

Waste Code: 253

Waste Description: EMULSIFIED OILS

Waste Code: 331

Waste Description: WASTE COMPRESSED GASES

Number of Direction/ Elevation Site DB Map Key

Records Distance (m) (m)

**HAMILTON ON L8L 6E6** 

Order No: 20161213053

SSW/247.4 80.8 SIEMENS WESTINGHOUSE INC. 111 29 of 63 **NPCB** PO BOX2510 30 MILTON AVENUE

Company Code: O0712G Industry: **ELECTRICAL** 

INSPECTED SITES (NON FEDERAL) Site Status:

Transaction Date: 6/21/2000 Inspection Date: 1/11/2001

--Details--

Label: DO80317 Contents:

STORED FOR DISPOSAL Status:

Manufacturer:

No. of Items:

Item/State: CTN R PCB ASKAREL/FULL

STORAGE CONTAINER A (CONTAINER 1 B) Location:

ASKAREL/PCB PCB Type/Code:

Serial No.:

OR53418 Label: Contents: 14 L

STORED FOR DISPOSAL Status:

Manufacturer:

No. of Items:

CAPACITOR/FULL Item/State:

WAS 14 KV MAL N SUBSTATION BUT NOT FOUND DURING INSP Location:

PCB Type/Code: ASKAREL/ASKAREL

Serial No.:

Label: DO80319 Contents: 2100 L

Status: STORED FOR DISPOSAL

Manufacturer:

No. of Items:

CTNR MINERAL OIL/FULL Item/State: Location: STORAGE CONTAINER B PCB Type/Code: MINERAL OIL/LOW

Serial No.:

DO80323 Label: Contents: KG

Status: STORED FOR DISPOSAL

Manufacturer:

No. of Items:

TRANSFORMER/FULL Item/State: STORAGE CONTAINER B Location: PCB Type/Code: MINERAL OIL/PCB

Serial No.:

Label: OR53417 1090 L Contents:

Status: STORED FOR DISPOSAL WESTINGHOUSE Manufacturer:

No. of Items:

TRANSFORMER/FULL Item/State:

Location: WASTE DISPOSAL FACILITY - STORAGE CONTAINER B

PCB Type/Code: ASKAREL/ASKAREL

Serial No.: 290524 DO80315 Label:

Contents:

Map Key Number of Direction/ Elevation Site DB
Records Distance (m) (m)

Status: STORED FOR DISPOSAL

Manufacturer:

No. of Items: 3

Item/State:CTNR LIGHT BALLASTS/FULLLocation:STORAGE CONTAINER A

PCB Type/Code: ASKAREL/PCB

Serial No.:

Label: DO80320

Contents:

Status: STORED FOR DISPOSAL

Manufacturer:

No. of Items:

Item/State:CTNR LIGHT BALLASTS/FULLLocation:STORAGE CONTAINER B

PCB Type/Code: ASKAREL/PCB

Serial No.:

 Label:
 DO80314

 Contents:
 1500 L

Status: STORED FOR DISPOSAL

Manufacturer:

No. of Items:

Item/State:CTNR MINERAL OIL/FULLLocation:STORAGE CONTAINER APCB Type/Code:MINERAL OIL/LOW

Serial No.:

 Label:
 DO80318

 Contents:
 410 L

Status: STORED FOR DISPOSAL

Manufacturer:

No. of Items:

Item/State:CTNRWATER/FULLLocation:STORAGE CONTAINER BPCB Type/Code:OTHER WASTE/UNKNOWN

Serial No.:

 Label:
 OR53405

 Contents:
 6.4 L

 Status:
 IN-USE

Manufacturer:

No. of Items:

Item/State: CAPACITOR/FULL

Location:
PCB Type/Code: ASKAREL/INERTEEN

Serial No.: 75J216BU

 Label:
 DO80321

 Contents:
 1040 KG

Status: STORED FOR DISPOSAL

Manufacturer:

No. of Items:

Item/State:CTNR OTHER SOLIDS/FULLLocation:STORAGE CONTAINER BPCB Type/Code:OTHER WASTE/LOW

Serial No.:

 Label:
 DO80316

 Contents:
 3120 KG

Status: STORED FOR DISPOSAL

Manufacturer:

No. of Items: 24

Item/State: CTNR OTHER SOLIDS/FULL

Location:

PCB Type/Code: OTHER WASTE/UNKNOWN

Map Key Number of Direction/ Elevation Site DB
Records Distance (m) (m)

Serial No.:

 Label:
 DO80322

 Contents:
 8740 KG

Status: STORED FOR DISPOSAL

Manufacturer:

No. of Items:

 Item/State:
 CTNR SOIL/GRAVEL/FULL

 Location:
 STORAGE CONTAINER B

 PCB Type/Code:
 OTHER WASTE/LOW

Serial No.:

 Label:
 OR53419

 Contents:
 14 L

Status: STORED FOR DISPOSAL

Manufacturer:

No. of Items:

Item/State: CAPACITOR/FULL

Location: WAS 14 KV MAL N SUBSTATION BUT NOT FOUND DURING INSP

PCB Type/Code: ASKAREL/ASKAREL

Serial No.:

 Label:
 OR53400

 Contents:
 6.7 L

 Status:
 IN-USE

Manufacturer:

No. of Items:

Item/State: CAPACITOR/FULL

Location:

PCB Type/Code: ASKAREL/INERTEEN

Serial No.: 75L 150AU

Status: IN-USE

Manufacturer:

No. of Items:

Item/State: CAPACITOR/FULL

Location:

PCB Type/Code: ASKAREL/INERTEEN

 Serial No.:
 75L 149AU

 Label:
 OR53401

 Contents:
 6.7 L

 Label:
 OR53402

 Serial No.:
 75L 145AU

PCB Type/Code: ASKAREL/INERTEEN

Location: Item/State: CAPACITOR/FULL

No. of Items:

Manufacturer:

Status: IN-USE Contents: 6.7 L

 Label:
 OR53403

 Serial No.:
 75L 148AU

PCB Type/Code: ASKAREL/INERTEEN

Location:

Item/State: CAPACITOR/FULL

No. of Items:

Manufacturer:

Status: IN-USE Contents: 6.4 L

 Label:
 OR53404

 Serial No.:
 75J5600U

PCB Type/Code: ASKAREL/INERTEEN

Location:

331

Мар Кеу	Number of Records	Direction/ Distance (m)	Elevation (m)	Site	DB
Item/State: No. of Items: Manufacturer Status: Contents:	:	CAPACITOR/FULL 1 IN-USE 6.4 L			
111	30 of 63	SSW/247.4	80.8	WESTINGHOUSE CANADA INC. BOX 510; 30 MILTON AVENUE HAMILTON ON L8L 6E6	NPCB
Company Cod	de:	O0712G			
Site Status: Transaction L Inspection Da		6/6/1991			
Details Label: Serial No.: PCB Type/Co Location: Item/State: No. of Items:	de:	Inerteen			
Manufacturer Status: Contents:	:	In-Use 4.70 L			
Label: Serial No.: PCB Type/Co Location: Item/State:	de:	Inerteen			
No. of Items: Manufacturer Status: Contents:	:	In-Use 4.90 L			
Label: Serial No.: PCB Type/Co Location: Item/State:	de:	Inerteen			
No. of Items: Manufacturer Status: Contents:	:	In-Use 6.40 L			
Label: Serial No.: PCB Type/Co Location: Item/State: No. of Items:		Inerteen			
Manufacturer Status: Contents:	:	In-Use 6.70 L			
Label: Serial No.: PCB Type/Co Location: Item/State: No. of Items:	de:	Inerteen			

DB Map Key Number of Direction/ Elevation Site Records Distance (m) (m) Manufacturer: Status: In-Use 95.00 L Contents: Label: Serial No.: PCB Type/Code: Inerteen Location: Item/State: No. of Items: Manufacturer: Status: In-Use 190.00 L Contents: SIEMENS WESTINGHOUSE 111 31 of 63 SSW/247.4 80.8 **NPCB** BOX 2510 30 MI L TON ST. **HAMILTON ON L8L 6E6** F0303 Company Code: **UNDEFINED** Industry: Site Status: Transaction Date: Inspection Date: SSW/247.4 80.8 SIEMENS WESTINGHOUSE INC. 111 32 of 63 **NPCB** 30 MILTON AVENUE P. O. BOX 2510 Hamilton ON L8L 6E6 Company Code: O0712G Industry: Electrical Site Status: In- Use Transaction Date: 2/25/1992 Inspection Date: 11/1/2001 --Details--Label: Serial No.: Contents: In-Use Status: Manufacturer: No. of Items: Item/State: 14 KV MAIN SUBSTATION Location: PCB Type/Code: Askarel/Inerteen Label: Contents: Status: Stored for disposal Manufacturer: No. of Items: Item/State: Location: was 14 KV MAIN SUBSTATION but not found during insp Askarel/Askarel PCB Type/Code: Serial No.: Label: Contents: Stored for disposal Status: Manufacturer: No. of Items: Item/State:

Map Key Number of Direction/ Elevation Site DB Records Distance (m) (m)

Location: Storage container A
PCB Type/Code: Askarel/PCB

Serial No.:

Label: Contents:

Stored for disposal

Status: Manufacturer: No. of Items: Item/State: Location:

Storage container B

PCB Type/Code: Askarel/PCB

Serial No.:

Label: Contents: Status:

s: Stored for disposal

Manufacturer: No. of Items: Item/State: Location:

PCB Type/Code:

Storage container A Mineral Oil/Low

Serial No.:

Label: Contents: Status:

Status: Stored for disposal

Manufacturer: No. of Items: Item/State:

Location: Storage container B
PCB Type/Code: Mineral Oil/Low

Serial No.:

Label: Contents: Status:

Status: Stored for disposal

Manufacturer: No. of Items: Item/State:

Location: Storage container B PCB Type/Code: Other Waste/Low

Serial No.:

Label: Contents:

Status: Stored for disposal

Manufacturer: No. of Items: Item/State:

Location: Storage container A PCB Type/Code: Other Waste/Unknown

Serial No.:

Label: Contents: Status:

Stored for disposal

Manufacturer: No. of Items: Item/State:

**Location:** Storage container A (container 1B)

PCB Type/Code: Askarel/PCB

Serial No.:

Label: Contents:

DB Map Key Number of Direction/ Elevation Site Records Distance (m) (m) Stored for disposal Status: Manufacturer: No. of Items: Item/State: Location: Storage container B PCB Type/Code: Other Waste/Low Serial No.: Label: Contents: Stored for disposal Status: Manufacturer: No. of Items: Item/State: Location: Storage container B PCB Type/Code: Other Waste/Unknown Serial No.: Label: Serial No.: Askarel/Askarel PCB Type/Code: Location: WASTE DISPOSAL FACILITY - Storage container B Item/State: No. of Items: Manufacturer: Stored for disposal Status: Contents: Label: Serial No.: PCB Type/Code: Mineral Oil/PCB Storage container B Location: Item/State: No. of Items: Manufacturer: Stored for disposal Status: Contents: 33 of 63 SSW/247.4 80.8 WESTINGHOUSE CANADA INC 111 **NPCB** 30 MILTON ST. **HAMILTON ON L8L 6E6** F0313 Company Code: Industry: Site Status: Transaction Date: 1/29/1996 Inspection Date: --Details--Label: Serial No.: PCB Type/Code: Askarel Location: Item/State: No. of Items: Manufacturer: Stored for Disposal Status: Contents: 0.00 KG 34 of 63 SSW/247.4 80.8 WESTINGHOUSE CANADA INC 111 **NPCB** 30 MILTON ST. MILTON ST.

DB Map Key Number of Direction/ Elevation Site Records Distance (m) (m) HAMILTON ON L8L 6E6 Company Code: F0308 Industry: Site Status: Transaction Date: Inspection Date: --Details--Label: Serial No.: PCB Type/Code: Location: Item/State: No. of Items: Manufacturer: In-Storage Status: Contents: 111 35 of 63 SSW/247.4 80.8 Westinghouse Canada Inc. **NPRI** 30 Milton Ave. PO Box 2510 Hamilton ON L8N 3K2 Longitude: -79.8412 NPRI #: 0000004550 1997 Year: Latitude: 43.2593 --Details--Units: tonnes Air: Water: Nickel (and its compounds) Substances Released: Land: SIEMENS CANADA LIMITED 111 36 of 63 SSW/247.4 80.8 **NPRI** 30 MILTON Avenue c/o P.O. Box 2510 Hamilton ON L8N3K2 -79.8412 Longitude: 0000004550 NPRI #: Year: 2004 Latitude: 43.2593 --Details--Units: tonnes Air: Water: Nitrous oxide Substances Released: Land: Units: tonnes Air: Water: Substances Released: Nitrogen oxides (expressed as NO2) Land:

Order No: 20161213053

tonnes

Units:

Air:

DB Map Key Number of Direction/ Elevation Site Records Distance (m) (m)

Water:

Substances Released: Carbon dioxide

Land:

Units: tonnes

Air: Water:

Carbon monoxide Substances Released:

Land:

Units: tonnes Air: .461

Water:

Substances Released: Iron (and its compounds)

Land:

Units: tonnes

Air: Water:

Substances Released: Sulphur dioxide

Land:

Units: tonnes

Air: Water:

Substances Released:

Methane

Land:

tonnes Units:

Air:

Water:

Substances Released: HFC-134a Hydrofluorocarbon

Land:

Units: tonnes Air: .003

Water:

Substances Released: Nickel (and its compounds)

Land:

Units: tonnes

Air: Water:

PM - Total Particulate Matter Substances Released:

Land:

Units: tonnes Air: 1.367

Water:

Substances Released: PM10 - Particulate Matter <= 10 Microns

Land:

Units: tonnes Air: .31

Water:

Substances Released: PM2.5 - Particulate Matter <= 2.5 Microns

Land:

Units: tonnes

Air: Water:

Volatile Organic Compounds (VOCs) Substances Released:

Land:

337

Мар Кеу	Number of Records	Direction/ Distance (m)	Elevation (m)	Site	DB
<u>111</u>	37 of 63	SSW/247.4	80.8	Westinghouse Canada Inc. Power Generation 30 Milton Avenue P.O. Box 2510 Hamilton ON L8N 3K2	NPRI
Longitude: NPRI #: Year: Latitude:		-79.8412 0000004550 1995 43.2593			
<u>Details</u> Units: Air:		tonnes			
Water: Substances Land:	Released:	Nickel (and its com	pounds)		
111	38 of 63	SSW/247.4	80.8	SIEMENS CANADA LIMITED 30 MILTON Avenue c/o P.O. Box 2510 Hamilton ON L8N3K2	NPRI
Longitude: NPRI #:		-79.8412 0000004550			
Year:		2009			
Latitude:		43.2593			
Details Units: Air:		tonnes			
Water: Substances Land:	Released:	Aluminum oxide (fit	orous forms)		
111	39 of 63	SSW/247.4	80.8	WESTINGHOUSE CANADA INC. POWER GENERATION 30 MILTON AVENUE P.O. BOX 2510 HAMILTON ON L8N 3K2	NPRI
Longitude: NPRI #: Year: Latitude:		-79.8412 0000004550 1994 43.2593			
Details Units: Air:		tonnes			
Water: Substances Land:	Released:	Nickel (and its com	pounds)		
111	40 of 63	SSW/247.4	80.8	SIEMENS WESTINGHOUSE 30 Milton Avenue Hamilton ON L8N 3K2	NPRI
Longitude: NPRI #: Year: Latitude:		-79.8412 0000004550 2002 43.2593			

Map Key Number of Direction/ Elevation Site DB Records Distance (m) (m)

--Details--

Units: tonnes Air: .025

Water:

Substances Released: Chromium (and its compounds)

Land:

Units: tonnes Air: .015

Water:

Substances Released: Nickel (and its compounds)

Land:

Units: tonnes Air: 2.137

Water:

**Substances Released:** PM10 - Particulate Matter <= 10 Microns

Land:

Units: tonnes Air: 2.02

Water:

**Substances Released:** PM2.5 - Particulate Matter <= 2.5 Microns

Land:

Units: tonnes Air: 10.44

Water:

Substances Released: Volatile Organic Compounds (VOCs)

Land:

111 41 of 63 SSW/247.4 80.8 Siemens-Westinghouse Inc.

30 Milton Ave. PO Box 2510 Hamilton ON L8N 3K2

 Longitude:
 -79.8412

 NPRI #:
 0000004550

 Year:
 1998

 Latitude:
 43.2593

--Details--

Units: tonnes

Air: Water:

Substances Released: Nickel (and its compounds)

Land:

111 42 of 63 SSW/247.4 80.8 SIEMENS CANADA LIMITED

30 MILTON Avenue c/o P.O. Box 2510

Hamilton ON L8N3K2

 Longitude:
 -79.8412

 NPRI #:
 0000004550

 Year:
 2006

 Latitude:
 43.2593

--Details--

Units: tonnes Air: 5.04

Water:

DB Number of Direction/ Elevation Site Map Key Records Distance (m) (m) Substances Released: MSG#1 - Heavy alkylate naphtha Land: Units: tonnes Air: .014 Water: Substances Released: Nickel (and its compounds) Land: Units: tonnes .746 Air: Water: PM10 - Particulate Matter <= 10 Microns Substances Released: Land: Units: tonnes 13.356 Air: Water: Volatile Organic Compounds (VOCs) Substances Released: Land: 111 43 of 63 SSW/247.4 80.8 Westinghouse Canada **NPRI** 30 Milton Avenue PO. Box 2510 Hamilton ON L8N 3K2 Longitude: -79.8412 0000004550 NPRI #: Year: 1996 Latitude: 43.2593 --Details-tonnes Units: Air: Water: Nickel (and its compounds) Substances Released: Land: 44 of 63 SSW/247.4 80.8 SIEMENS CANADA LIMITED 111 **NPRI** 30 MILTON Avenue Hamilton ON L8N3K2 Longitude: -79.8412 0000004550 NPRI #: Year: 2003 Latitude: 43.2593 --Details--Units: tonnes .181 Air: Water: Methyl isobutyl ketone Substances Released: Land: Units: tonnes Air: .6 Water: Substances Released: Toluene Land:

Order No: 20161213053

tonnes

.6

Units:

Air:

Map Key Number of Direction/ Elevation Site DB Records Distance (m) (m)

Water:

Substances Released: Xylene (all isomers)

Land:

Units: tonnes Air: .13

Water:

Substances Released: Methyl ethyl ketone

Land:

Units: tonnes

Air: Water:

Substances Released: Nickel (and its compounds)

Land:

Units: tonnes Air: 2.09

Water:

**Substances Released:** PM10 - Particulate Matter <= 10 Microns

Land:

Units: tonnes Air: 2.042

Water:

**Substances Released:** PM2.5 - Particulate Matter <= 2.5 Microns

Land:

Units: tonnes Air: 7.72

Water:

Substances Released: Volatile Organic Compounds (VOCs)

Land:

111 45 of 63 SSW/247.4 80.8 SIEMENS CANADA LIMITED

30 MILTON Avenue c/o P.O. Box 2510

Hamilton ON L8N3K2

 Longitude:
 -79.8412

 NPRI #:
 0000004550

 Year:
 2005

 Latitude:
 43.2593

--Details--

Units: tonnes Air: .773

Water:

Substances Released: Nickel (and its compounds)

Land:

Units: tonnes Air: 1.389

Water:

Substances Released: PM10 - Particulate Matter <= 10 Microns

Land:

Units: tonnes Air: 13.127

Water:

Substances Released: Volatile Organic Compounds (VOCs)

Land:

341

**NPRI** 

Map Key	Number of Records	Direction/ Distance (m)	Elevation (m)	Site	DB
111	46 of 63	SSW/247.4	80.8	SIEMENS CANADA LIMITED 30 MILTON Avenue c/o P.O. Box 2510 Hamilton ON L8N3K2	NPRI
Longitude:		-79.8412			
NPRI #: Year:		0000004550 2007			
Latitude:		43.2593			
Details Units: Air:		tonnes			
Water: Substances Land:	Released:	Aluminum oxide (fik	orous forms)		
Units: Air:		tonnes 15.34			
Water:					
Substances Land:	Released:	Volatile Organic Co	empounds (VOCs)		
111	47 of 63	SSW/247.4	80.8	SIEMENS CANADA LTD. 30 MILTON Avenue Hamilton ON L8N3K2	NPRI
Longitude:		-79.8412			
NPRI #: Year:		0000004550 2010			
Latitude:		43.2593			
Details Units: Air:		tonnes			
Water: Substances Land:	Released:	Aluminum oxide (fib	orous forms)		
111	48 of 63	SSW/247.4	80.8	Siemens Westinghouse 30 Milton Ave. Hamilton ON L8N 3K2	NPRI
Longitude: NPRI #: Year:		-79.8412 0000004550 2001			
Latitude:		43.2593			
Details Units: Air: Water:		tonnes			
Substances Land:	Released:	Nickel (and its com 0	pounds)		
111	49 of 63	SSW/247.4	80.8	SIEMENS CANADA LIMITED 30 MILTON Avenue c/o P.O. Box 2510 Hamilton ON L8N3K2	NPRI

DB Map Key Number of Direction/ Elevation Site Records Distance (m) (m)

Longitude: -79.8412 NPRI #: 0000004550 Year: 2008 Latitude: 43.2593

--Details--

tonnes Units:

Air: Water:

Substances Released: Aluminum oxide (fibrous forms)

Land:

Units: tonnes 19.54 Air:

50 of 63

Water:

Substances Released: Volatile Organic Compounds (VOCs)

SSW/247.4

Land:

111

80.8

Siemens Westinghouse 30 Milton Ave. Hamilton ON L8N 3K2

NPRI

**OPCB** 

Order No: 20161213053

Longitude: -79.8412 NPRI #: 0000004550 2000 Year: Latitude: 43.2593

--Details--

Units: tonnes

Air: Water:

Nickel (and its compounds) Substances Released:

Land:

111 51 of 63 SSW/247.4 80.8 WESTINGHOUSE CANADA INC

30 MILTON ST.

**HAMILTON ON L8N 3K2** 

1998 Year: Site Number: 20188A345

Name Owner:

Additional Site Information:

--Details--

Quantity: 845.00

Number of Drums of Ballasts with High Level PCBs (>1000 ppm) Description:

Address Site:

Quantity: 169000.00

Description: Calculated Weight (Kg) of Drums of Ballasts with High Level PCBs (>1000 ppm)

Address Site:

Quantity:

Description: Number of Capacitors with High Level PCBs (>1000 ppm)

Address Site:

Quantity:

Description: Weight of Bulk Liquid with Low Level PCBs (< 1000 ppm) kg

Address Site:

Number of Direction/ Elevation Site DB Map Key Records Distance (m) (m) Quantity: 4205.00 Address Site: Description: Weight of Drums of Soil with Low Level PCBs (< 1000 ppm) kg 8740.00 Quantity: Address Site: Weight of Drums of Other Material with Low Level PCBs (< 1000 ppm) kg Description: 111 52 of 63 SSW/247.4 80.8 SIEMENS WESTINGHOUSE **OPCB** 30 MILTON ST. BOX 2510 **HAMILTON ON L8N 3K2** 2004 Year: 20188A345 Site Number: Name Owner: Additional Site Information: --Details--1250 Quantity: Address Site: Weight of Bulk Liquid with Low Level PCBs (< 1000 ppm) kg Description: Quantity: Address Site: Description: Number of Drums of Other Material with Low Level PCBs (< 1000 ppm) kg Quantity: Address Site: Description: Calculated Weight of Drums of Other Material with Low Level PCBs (< 1000 ppm) kg 53 of 63 SSW/247.4 80.8 SIEMENS WESTINGHOUSE 111 **OPCB** 30 MILTON ST. BOX 2510 **HAMILTON ON L8N 3K2** 2003 Year: Site Number: 20188A345 Name Owner: Additional Site Information: SIEMENS WESTINGHOUSE SSW/247.4 80.8 111 54 of 63 **OPCB** 30 MILTON ST. BOX 2510 **HAMILTON ON L8N 3K2** 1999 Year: Site Number: 20188A345 Name Owner: Additional Site Information: --Details--Quantity: 845.00 Address Site: Description: Number of Drums of Ballasts with High Level PCBs (>1000 ppm) 169000.00 Quantity: Address Site: Description: Calculated Weight (Kg) of Drums of Ballasts with High Level PCBs (>1000 ppm) Quantity: 403.00

Number of Site DB Map Key Direction/ Elevation Records Distance (m) (m)

Address Site: Description: Number of Capacitors with High Level PCBs (>1000 ppm)

Quantity: 4210.00

Address Site: Description:

Weight of Bulk Liquid with Low Level PCBs (< 1000 ppm) kg

4205.00 Quantity:

Address Site:

Description: Weight of Drums of Soil with Low Level PCBs (< 1000 ppm) kg

Quantity: 8740.00

Address Site:

Description: Weight of Drums of Other Material with Low Level PCBs (< 1000 ppm) kg

SSW/247.4 SIEMENS WESTINGHOUSE 111 55 of 63 80.8

30 MILTON ST. BOX 2510 **HAMILTON ON L8N 3K2** 

**OPCB** 

**OPCB** 

Order No: 20161213053

2000 Year. Site Number: 20188A345

Name Owner:

Additional Site Information:

--Details--

Quantity: 4210.00 Address Site:

Description: Weight of Bulk Liquid with Low Level PCBs (< 1000 ppm) kg

Quantity: 845.00

Address Site:

Description: Number of Drums of Ballasts with High Level PCBs (>1000 ppm)

169000.00 Quantity:

Address Site:

Description: Calculated Weight (Kg) of Drums of Ballasts with High Level PCBs (>1000 ppm)

Quantity: 4205.00

Address Site:

Description: Weight of Drums of Soil with Low Level PCBs (< 1000 ppm) kg

403.00 Quantity:

Address Site:

Description: Number of Capacitors with High Level PCBs (>1000 ppm)

Quantity:

Address Site:

Description: Weight of Drums of Other Material with Low Level PCBs (< 1000 ppm) kg

56 of 63 SSW/247.4 80.8 WESTINGHOUSE CANADA INC 111

30 MILTON ST.

**HAMILTON ON L8N 3K2** 

Year: 1995

Site Number: 20188A345

Name Owner:

Additional Site Information:

--Details--

Quantity:

Address Site:

3.00

Мар Кеу	Number of Records	Direction/ Distance (m)	Elevation (m)	Site	DB		
Description:		Number of Drums of	f Ballasts with High I	Level PCBs (>1000 ppm)			
Quantity: Address Site:		600.00					
Description:		Weight of Drums of	Ballasts with High L	evel PCBs (>1000 ppm) kg			
Quantity:		3789.00					
Address Site: Description:		Weight of Bulk Liqui	d with Low Level PC	CBs (< 1000 ppm) kg			
Quantity:		22.00					
Address Site: Description:		Number of Drums of	f Soil with Low Leve	PCBs (< 1000 ppm) kg			
Quantity:		8800.00					
Address Site: Description:		Weight of Drums of	Soil with Low Level	PCBs (< 1000 ppm) kg			
Quantity:		20.00					
Address Site: Description:		Number of Drums of	f Other Material with	Low Level PCBs (< 1000 ppm) kg			
Quantity:		3000.00					
Address Site: Description:		Weight of Drums of	Other Material with I	Low Level PCBs (< 1000 ppm) kg			
<u>111</u>	57 of 63	SSW/247.4	80.8	SIEMENS CANADA LIMITED 30 Milton Ave Hamilton ON L8L 6E6	SCT		
Established: Plant Size (ft²) Employment:	Ŀ	1903 500000 800					
Details Description: SIC/NAICS Co	de:	Turbine and Turbine 333611	Generator Set Unit	Manufacturing			
111	58 of 63	SSW/247.4	80.8	WESTINGHOUSE CANADA INC. 30 MILTON AVE HAMILTON ON L8L 6E6	SCT		
Established: Plant Size (ft²) Employment:	i:	1903 500000 800					
Details Description: SIC/NAICS Co	de:	STEAM, GAS, AND 3511	HYDRAULIC TURE	BINES, AND TURBINE GENERATOR SET UNITS			
111	59 of 63	SSW/247.4	80.8	Siemens Westinghouse Inc Div. of Siemens Canada Limited. 30 Milton Ave Hamilton ON L8L 6E6	SCT		
Established: Plant Size (ft²) Employment:	:	1903 500000 800					

Map Key Number of Records		Direction/ Distance (m)	Elevation (m)	Site	DB	
<u>111</u>	60 of 63	SSW/247.4	80.8	SIEMENS WESTINGHOUSE INC. 30 MILTON AVE HAMILTON ON L8L 6E6	SCT	
Established Plant Size (f Employmen	t²):	1903 500000 800				
Details Description SIC/NAICS (		Turbine and Turbin 333611	e Generator Set U	nit Manufacturing		
111	61 of 63	SSW/247.4	80.8	Siemens Power Generation 30 Milton Ave Hamilton ON L8L 6E6	SCT	
Established Plant Size (f Employmen	t²):	01-AUG-03 500000				
Details Description: SIC/NAICS Code:		Turbine and Turbine Generator Set Unit Manufacturing 333611				
Description: SIC/NAICS Code:		Turbine and Turbin 333611	e Generator Set U	nit Manufacturing		
111	62 of 63	SSW/247.4	80.8	WESTINGHOUSE CANADA INC. VAPOUR TANK SYSTEM POWER SYSTEMS ON MYLER AVE. HAMILTON CITY ON	SPL	
Ref NO: Contaminan Contaminan	nt Name: nt Quantity:	14184	.00			
Incident Cau Incident Dt: Incident Rea Incident Sur MOE Report Environmen	ason:: mmary:: ted Dt: tal Impact::	OTHER CAUSE (N 1/27/1989 OVERSTRESS/OV WESTINGHOUSE 1/27/1989 NOT ANTICIPATE	ERPRESSURE - 50 L SOLVEN	IT (N.O.S.) TO ROOF FROM VAPOR TANK VENT.		
Nature of Im Receiving N SAC Action Sector Sour Site Municip	ledium:: Class: ce Type:	LAND 16101				
<u>111</u>	63 of 63	SSW/247.4	80.8	WESTINGHOUSE CANADA INC. 30 MILTON AVE. POWER SYSTEMS ON MYLER AVE. HAMILTON CITY ON L8L 6E6	SPL	
Ref NO: Contaminan		119240				

Order No: 20161213053

Contaminant Code: Contaminant Name: Contaminant Quantity:

Number of Direction/ Site DB Map Key Elevation Records Distance (m) Incident Cause:: OTHER CONTAINER LEAK Incident Dt: 10/3/1995 **ERROR** Incident Reason:: WESTINGHOUSE CANADA INC. - 45 L OF LUBE OIL TO ROAD FROM TURBINE. Incident Summary:: MOE Reported Dt: 10/3/1995 **NOT ANTICIPATED** Environmental Impact:: Nature of Impact:: LAND Receiving Medium:: SAC Action Class: Sector Source Type: 16101 Site Municipality: SW/247.5 81.8 Triple Crown Enterprises Ltd. 112 1 of 6 **EBR** 20 Myler Street Hamilton L8L 0B9 CITY OF **HAMILTON** ON Company Name: Year: 2015 Notice Date: October 12, 2016 EBR Registry No.: 012-5652 6479-9ZAHH5 Ministry Ref. No.: Notice Type: Instrument Decision (EPA Part II.1-air) - Environmental Compliance Approval (project type: air) Instrument Type: Proposal Date: November 05, 2015 Location: 20 Myler Street Hamilton L8L 0B9 CITY OF HAMILTON Proponent Address: 665 Parkdale avenue North, Hamilton Ontario, Canada L8H 5Z1 SW/247.5 Triple Crown Enterprises Ltd. 112 2 of 6 81.8 **ECA** 20 Myler St Hamilton ON Record Type: **ECA** PDF URL: https://www.accessenvironment.ene.gov.on.ca/instruments/6479-9ZAHH5-13.pdf Full Address: CofA Number: 6056-AE8Q6U Date: 10/5/2016 Approved Status: Project Type: Air SW/247.5 81.8 AZZ Blenkhorn & Sawle Limited 3 of 6 112 **GEN** 20 Myler Street 20 Myler Street Hamilton ON PO Box Num: Status: Country: Generator #: ON3903915 As of May 2015 Approval Yrs:: SIC Code: SIC Description: --Details--Waste Code: Waste Description: Wastes from the use of pigments, coatings and paints 4 of 6 SW/247.5 81.8 Triple Crown EnterPrises LTD. 112 **GEN** 20 MYLER STREET Building R

Map Key Number of Direction/ Elevation Site DB

Records Distance (m) (m)

Hamilton ON L8L 6E6

PO Box Num:

Status:RegisteredCountry:CanadaGenerator #:ON4303704Approval Yrs::As of Sep 2016SIC Code:

SIC Description:

--Details--

Waste Code: 145 L

Waste Description: Wastes from the use of pigments, coatings and paints

Waste Code: 211 L

Waste Description: Aromatic solvents and residues

Waste Code: 263 I

Waste Description: Misc. waste organic chemicals

112 5 of 6 SW/247.5 81.8 Triple Crown EnterPrises LTD. 20 MYLER STREET Building R

Hamilton ON

PO Box Num:

Status: Country:

Generator #: ON4303704
Approval Yrs:: As of April 2014

SIC Code: SIC Description:

--Details--

Waste Code: 145

Waste Description: Wastes from the use of pigments, coatings and paints

Waste Code: 211

Waste Description: Aromatic solvents and residues

112 6 of 6 SW/247.5 81.8 AZZ Blenkhorn & Sawle Limited 20 Myler Street 20 Myler Street

Hamilton ON L7L 0B9

Order No: 20161213053

PO Box Num:

Status:RegisteredCountry:CanadaGenerator #:ON3903915Approval Yrs::As of Sep 2016

SIC Code: SIC Description:

--Details--

Waste Code: 145 L

Waste Description: Wastes from the use of pigments, coatings and paints

Waste Code: 145 I

Waste Description: Wastes from the use of pigments, coatings and paints

Map Key Number of Direction/ Elevation Site DB Records Distance (m) (m)

UTM Reliability::

1 of 1 ESE/247.9 79.8 113 ON

7242517 Well ID: Lot:

Construction Date:: Concession: Primary Water Use:: Concession Name: Sec. Water Use:: Easting NAD83:: Final Well Status:: Northing NAD83:: Zone::

Specific Capacity:: HAMILTON CITY (BARTON) Municipality:

WENTWORTH County:

**Bore Hole Information** 

1005398862 Bore Hole ID:

DP2BR: Code OB:

Code OB Description:

Open Hole:

Date Completed: 24-MAR-15

Remarks: Zone: 17 East 83: 594617 4790597 North 83: UTMRC:

**UTMRC** Description: margin of error: 30 m - 100 m

Location Method: UTM83 Org CS:

Elevation: Elevrc: Elevrc Description:

Location Source Date: Source Revision Comment: Improvement Location Source: Improvement Location Method:

Supplier Comment: Spatial Status:

114 1 of 1 NE/247.9 79.8

Borehole ID: 622704 Borehole Type:

Use:

594624 Easting::

Location Accuracy:: Elev. Reliability Note::

Total Depth m:: 9.6

Township::

Drill Method::

Lot::

Completion Date:: MAY-1963

Primary Water Use::

--Details--

Stratum ID: 218426733

Bottom Depth(m): 0.3

Stratum ID: 218426734

Bottom Depth(m): 0.9

ON

Status::

UTM Zone::

Orig. Ground Elev m::

DEM Ground Elev m::

Static Water Level::

Sec. Water Use::

Top Depth(m):

Primary Name::

Concession:: Municipality:

Northing::

Stratum Desc: FILL, GRAVEL. MAN-MADE, DENSE, AGE

17

77.7

78.9

-999.9

4790993

POST-GLACIAL.

**WWIS** 

**BORE** 

Top Depth(m):

SILT, SAND, CLAY. RED, DENSE, GRANULAR, Stratum Desc:

Order No: 20161213053

AGE GLACIAL.

erisinfo.com | Environmental Risk Information Services

Мар Кеу	Number of Records	Direction/ Distance (m)	Elevation (m)	Site	DB
Stratum ID: Bottom Depti	218426735 <b>n(m):</b> 1.6	5		Top Depth(m): Stratum Desc:	0.9 SILT,CLAY. BROWN,DENSE,GRANULAR, AGE GLACIAL.
Stratum ID: Bottom Depth	218426736 n(m): 5.0	3		Top Depth(m): Stratum Desc:	1.6 CLAY,SILT. GREEN,VERY SOFT,UNIFORM, AGE GLACIAL.
Stratum ID: Bottom Depth	218426737 n(m): 6.6	7		Top Depth(m): Stratum Desc:	5.0 CLAY,SILT. GREEN,STIFF,UNIFORM, AGE GLACIAL.
Stratum ID: Bottom Depth	218426738 <b>n(m):</b> 9.1	3		Top Depth(m): Stratum Desc:	6.6 CLAY,SILT. GREEN,FIRM,UNIFORM, AGE GLACIAL.
Stratum ID: Bottom Depth	218426739 n(m): 9.6	)		Top Depth(m): Stratum Desc:	9.1 SILT,CLAY,GRAVEL. GREEN,FIRM,UNIFORM, AGE GLACIAL. 00250

115 1 of 1 SW/248.0 81.3

HAMILTON ON WWIS

*Well ID*: 7240880

Construction Date::
Primary Water Use::
Sec. Water Use::
Final Well Status::

Test Hole
Monitoring
Observation Wells

Specific Capacity::

Municipality: HAMILTON CITY (BARTON)

County: WENTWORTH

Bore Hole Information

Bore Hole ID: 1005337604

DP2BR:

Code OB: Code OB Description:

Open Hole:

Date Completed: 13-FEB-15

Remarks:

**Zone:** 17 **East 83:** 593922 **North 83:** 4790463

UTMRC:

UTMRC Description: margin of error : 30 m - 100 m

Location Method: wwr Org CS: UTM83

Elevation: Elevrc:

Elevrc Description: Location Source Date: Source Revision Comment: Improvement Location Source: Improvement Location Method:

Supplier Comment: Spatial Status:

Overburden and Bedrock

Materials Interval

--

**Formation ID:** 1005601591

Lot:

Concession: Concession Name: Easting NAD83:: Northing NAD83::

Order No: 20161213053

Zone::

UTM Reliability::

Map Key Number of Records	Direction/ Distance (m)	Elevation (m)	Site	DB
Layer: General Color: Most Common Material: Other Materials: Other Materials: Formation Top Depth: Formation End Depth UOM:	1 GREY GRAVEL SOFT 0 2 ft			
Formation ID: Layer: General Color: Most Common Material: Other Materials: Other Materials: Formation Top Depth: Formation End Depth UOM:	1005601592 2 BLACK FINE SAND SILT SOFT 2 4 ft			
Formation ID: Layer: General Color: Most Common Material: Other Materials: Other Materials: Formation Top Depth: Formation End Depth UOM:	1005601593 3 BROWN TILL SILT SOFT 4 15 ft			
Annular Space/Abandonment Sealing Record				
 Plug ID: Layer: Plug From: Plug To: Plug Depth UOM:	1005601601 1 0 1 ft			
 Plug ID: Layer: Plug From: Plug To: Plug Depth UOM:	1005601602 2 1 4 ft			
 Plug ID: Layer: Plug From: Plug To: Plug Depth UOM:	1005601603 3 4 15 ft			
Method of Construction & Well Use				
Method Construction ID: Method Construction Code: Method Construction: Other Method Construction:	1005601600 2 Rotary (Convent.)			
Pipe Information Pipe ID: Casing Number: Comment: Alt Name:	 1005601590 0			

Construction Record - Casing

Map Key	Number of Records	Direction/ Distance (m)	Elevation (m)	Site	DB
'					
Casing ID:		1005601596			
Layer:	u Mataulala	PLASTIC			
Open Hole o					
Depth From:		0 5			
Depth To: Casing Diam	otor:	2			
Casing Diam		inch			
Casing Dept		ft			
	ii oom.				
Construction	Record - Screen				
Screen ID:		1005601597			
Layer:		1			
Slot:		10			
Screen Top	Depth:	5			
Screen End		15			
Screen Mate		5			
Screen Dept		ft			
Screen Diam		inch			
Screen Diam	eter:	2.25			
Hole Diamet	er				
		4005004504			
Hole ID: Diameter:		1005601594 6			
Depth From:		0			
Depth To:		15			
Hole Depth l	IOM·	ft			
Hole Diamet		inch			
	J.III.				

Order No: 20161213053

## Unplottable Summary

Total: 130 Unplottable sites

DB	Company Name/Site Name	Address	City	Postal
CA	R.M. OF HAMILTON- WENTWORTH	BRANT STREET PH. 3	HAMILTON CITY ON	
CA	R.M. OF HAMILTON- WENTWORTH	BRANT ST. PH. 3	HAMILTON CITY ON	
CA	R.M. OF HAMILTON- WENTWORTH	PT.LOT 10,C.1/HILLYARD ST.	HAMILTON ON	
CA	PHILIP ENTERPRISES INC.		HAMILTON CITY ON	
CA	Newalta Industrial Services Inc.	Mobile Facility	Hamilton ON	
CA		Sherman Avenue North	Hamilton ON	
CA	Newalta Industrial Services Inc.	Mobile Facility	Hamilton ON	
CONV	PHILIP ENTERPRISES INC.		ON	
CONV	CANADIAN WASTE SERVICES INC.		ON	
CONV	PHILIP ENTERPRISES INC.		ON	
CONV	CANADIAN WASTE SERVICES INC.		ON	
CONV	Dofasco Inc.	Burlington Street East	Hamilton ON	
CONV	PHILIP ENTERPRISES INC.		ON	
CONV	AIR LIQUIDE CANADA INC.		ON	
CONV	BRANDER TRUCKING LTD.		ON	
CONV	WMI WASTE MANAGEMENT OF CANADA		ON	
CONV	AMCAN CASTINGS LTD.		ON	

CONV	CANADIAN WASTE SERVICES INC.		ON		
CONV	BRANDER TRUCKING LIMITED		ON		
CONV	PHILIP SERVICES INC.		ON		
CONV	PHILIP ENTERPRISES INC.		ON		
CONV	CANADIAN WASTE SERVICES INC.		ON		
EBR	Philip Enterprises Inc.		City of Hamilton ON		
EBR	Philip Enterprises Inc.		City of Hamilton ON	City of Hamilton ON	
EBR	Philip Enterprises Inc.		City of Hamilton ON		
EBR	Philip Enterprises Inc.		City of Hamilton ON		
EBR	Canadian Waste Services Inc.One Connie Street		City of Hamilton ON		
EHS		Burlington St E	Hamilton ON		
FST	ARCELORMITTAL DOFASCO G.P.	GTE10 BURLINGTON ST E	HAMILTON ON	NULL	
FST	ARCELORMITTAL DOFASCO G.P.	GATE 10 BURLINGTON ST E	HAMILTON ON	NULL	
FST	ARCELORMITTAL DOFASCO G.P.	GATE 10 BURLINGTON ST E	HAMILTON ON	NULL	
FST	ARCELORMITTAL DOFASCO G.P.	GTE10 BURLINGTON ST E	HAMILTON ON	NULL	
FSTH	ARCELORMITTAL DOFASCO INC	GTE10 BURLINGTON ST E	HAMILTON ON		
FSTH	DOFASCO INC ATTN PL MCGLOIN	GTE10 BURLINGTON ST E	HAMILTON ON		
FSTH	ARCELORMITTAL DOFASCO	GTE10 BURLINGTON ST E	HAMILTON ON		
FSTH	DOFASCO INC	GATE 10 BURLINGTON ST E	HAMILTON ON		
FSTH	DOFASCO INC ATTN PL MCGLOIN	GTE10 BURLINGTON ST E	HAMILTON ON		
FSTH	DOFASCO INC	GATE 10 BURLINGTON ST E	HAMILTON ON		
GEN	TOROMONT	BURLINGTON STREET, DOFASCO	HAMILTON ON	L8N 3J5	

GEN	FEDNAV LIMITED	WENTWORTH STREET NORHT PIER #14	HAMILTON ON	
GEN	FEDNAV LIMITED	WENTWORTH STREET NORHT PIER #14	HAMILTON ON	
GEN	FEDNAV LIMITED	WENTWORTH STREET NORHT PIER #14	HAMILTON ON	L8L 7W9
GEN	FEDNAV LIMITED	WENTWORTH STREET NORHT PIER #14	HAMILTON ON	L8L 7W9
GEN	FEDNAV LIMITED	WENTWORTH STREET NORHT PIER #14	HAMILTON ON	
GEN	FEDNAV LIMITED	WENTWORTH STREET NORHT PIER #14	HAMILTON ON	L8L 7W9
GEN	FEDNAV LIMITED	WENTWORTH STREET NORHT PIER #14	HAMILTON ON	L8L 7W9
GEN	FEDNAV LIMITED	WENTWORTH STREET NORHT PIER #14	HAMILTON ON	L8L 7W9
GEN	PGM Rail Services Ltd.	Hamilton Port Authority Sherman Ave North	Hamilton ON	L8L 1K1
GEN	PGM Rail Services Ltd.	Hamilton Port Authority Sherman Ave North	Hamilton ON	
GEN	PGM Rail Services Ltd.	Hamilton Port Authority Sherman Ave North	Hamilton ON	
GEN	PGM Rail Services Ltd.	Hamilton Port Authority Sherman Ave North	Hamilton ON	L8L 1K1
GEN	PGM Rail Services Ltd.	Hamilton Port Authority Sherman Ave North	Hamilton ON	
GEN	PGM Rail Services Ltd.	Hamilton Port Authority Sherman Ave North	Hamilton ON	L8L 1K1
GEN	PGM Rail Services Ltd.	Hamilton Port Authority Sherman Ave North	Hamilton ON	L8L 1K1
GEN	PGM Rail Services Ltd.	Hamilton Port Authority Sherman Ave North	Hamilton ON	
GEN	Strongco	Burlington Street, Dofasco	Hamilton ON	L8N 3J5
GEN	TOROMONT LTD.	BURLINGTON STREET, DOFASCO	HAMILTON ON	L8N 3J5
GEN	TOROMONT	BURLINGTON STREET, DOFASCO	HAMILTON ON	
GEN	Strongco	Burlington Street, Dofasco	Hamilton ON	
GEN	TOROMONT	BURLINGTON STREET, DOFASCO	HAMILTON ON	L8N 3J5
GEN	TOROMONT	BURLINGTON STREET, DOFASCO	HAMILTON ON	L8N 3J5
GEN	TOROMONT	BURLINGTON STREET, DOFASCO	HAMILTON ON	
GEN	TOROMONT	BURLINGTON STREET, DOFASCO	HAMILTON ON	

GEN	Strongco	Burlington Street, Dofasco	Hamilton ON	L8N 3J5
GEN	Strongco	Burlington Street, Dofasco	Hamilton ON	L8N 3J5
GEN	Strongco	Burlington Street, Dofasco	Hamilton ON	L8N 3J5
GEN	TOROMONT	BURLINGTON STREET, DOFASCO	HAMILTON ON	L8N 3J5
GEN	FEDNAV LIMITED	WENTWORTH STREET NORHT PIER #14	HAMILTON ON	
GEN	TOROMONT	BURLINGTON STREET, DOFASCO	HAMILTON ON	
NCPL	Newalta Corporation	Stoney Creek	Hamilton ON	
NPCB	DOFASCO INC.	BURLINGTON ST. NO. 13 STORES	HAMILTON ON	
NPCB	DOFASCO INC.	NO. 13 STORES; BURLINGTON ST.	HAMILTON ON	
NPCB	DOFASCO INC.	BURLINGTON ST. NO. 13 STORES	HAMILTON ON	
ОРСВ	DOFASCO INC.	NO. 13 STORES BURLINGTON ST.	HAMILTON ON	
ОРСВ	DOFASCO INC.	NO. 13 STORES BURLINGTON ST.	HAMILTON ON	
ОРСВ	DOFASCO INC.	NO. 13 STORES BURLINGTON ST.	HAMILTON ON	
ОРСВ	DOFASCO INC.	NO. 13 STORES BURLINGTON ST.	HAMILTON ON	
ОРСВ	DOFASCO INC.	NO. 13 STORES BURLINGTON ST.	HAMILTON ON	
ОРСВ	DOFASCO INC.	NO. 13 STORES BURLINGTON ST.	HAMILTON ON	
PRT	DOFASCO INC ATTN MK MATHEWSON	GTE10 BURLINGTON ST E	HAMILTON ON	
PRT	DOFASCO INC	GATE 10 BURLINGTON ST E	HAMILTON ON	
PRT	DOFASCO INC	GATE 10 BURLINGTON ST E	HAMILTON ON	
PRT	DOFASCO INC ATTN MK MATHEWSON	GTE10 BURLINGTON ST E	HAMILTON ON	
REC	DOFASCO INC.	NO. 13 STORES DOFASCO'S BAY FRONT PROPER BURLINGTON STREET	HAMILTON ON	
SCT	Hotz Ferrous Inc.		ON	
SPL	DOFASCO INC.	#1 ACID REGENERATION PLANT BURLINGTON ST EAST, HAMILTON	HAMILTON ON	

SPL	Dofasco Inc.	Burlington St. E, between Kenilworth & Ottawa Sts.	Hamilton ON
SPL	Dofasco Inc.	Burlington St. E, between Kenilworth & Ottawa Sts.	Hamilton ON
SPL	Les Transport <unofficial></unofficial>	Burlington St E	Hamilton ON
SPL	RENTAL COMPANY	BURLINGTON ST., NEAR DOFASCO	HAMILTON ON
SPL	Dofasco Inc.	Burlington St. E, between Kenilworth & Ottawa Sts.	Hamilton ON
SPL	Horizon Utilities Corporation	Burlington St E	Hamilton ON
SPL		Burlington Street East;	Hamilton; Hamilton ON
SPL	City of Hamilton	Burlington St. E, between Kenilworth & Ottawa Sts.	Hamilton ON
SPL	Dofasco Inc.	Burlington St. E, between Kenilworth & Ottawa Sts.	Hamilton ON
SPL	DOFASCO INC.	BURLINGTON BAY BURLINGTON STREET EAST HAMILTON PLANT-#1 DOCK SOUTH END	HAMILTON ON
SPL	Dofasco Inc.	Burlington St. E, between Kenilworth & Ottawa Sts.	Hamilton ON
SPL	DOFASCO INC.	BURLINGTON ST. TRANSPORT TRUCK (CARGO)	HAMILTON CITY ON
SPL	Laidlaw Carriers Tank GP Inc.	Burlington Street on ramp to QEW Toronto Bound	Hamilton ON
SPL	Canada Cartage Systems Limited	Burlington Street @ Sherman	Hamilton ON
SPL		Dry ditch on edge of Toronto-bound QEW offramp to Burlington Street <unofficial></unofficial>	Hamilton ON
SPL		Along Burlington Street and into Woodward Treatment Plant	Hamilton ON
SPL	Stelco Inc.	Burlington St. HAMILTON STEEL - STELCO <unofficial></unofficial>	Hamilton ON
SPL	Acon Construction <unofficial></unofficial>	West of Burlington Street, Hamilton RED HILL CREEK <unofficial></unofficial>	Hamilton ON
SPL	PHILIP ENTERPRISES	BURLINGTON STREET JUST WEST OF PARKDALE HAMILTON WASTE DISPOSAL SITE.	HAMILTON CITY ON
SPL	UNKNOWN	PARKING LOT AT SOUTH WEST CORNER OF BURLINGTON ST/SHERMAN AVE.	HAMILTON CITY ON
SPL	NORJOHN CONTRACTING LTD.	ON BURLINGTON ST. NEAR MONTANK	HAMILTON CITY ON

SPL	Dofasco Inc.	Burlington St	Hamilton ON	
SPL	CANADIAN NATIONAL RAILWAY	BURLINGTON ST. TRAIN	HAMILTON CITY ON	
SPL	DOFASCO INC.	BURLINGTON ST AT DOFASCO'S GATE # 10. TANK TRUCK (CARGO)	HAMILTON CITY ON	
SPL	Amcan Castings Limited	Brant Street	Hamilton ON	
SPL	HAMILTON-WENTWORTH, R.M. OF	HAMILTON HARBOUR, BIRCH ST. SANITARY SEWER	HAMILTON CITY ON	
SPL	UNKNOWN	BIRCH STREET STORM OUTFALL	HAMILTON CITY ON	
SPL	Dofasco Inc.	Burlington St. E, between Kenilworth & Ottawa Sts.	Hamilton ON	
SPL		Burlington St East Ramp	Hamilton ON	
SPL		Burlington St East Ramp	Hamilton ON	NA
SPL	Slater Steels - Hamilton Specialty Bar	SLATER STEELS <unofficial></unofficial>	Hamilton ON	
SPL	City of Hamilton	Hamilton Harbor @ the foot of Wentworth Street <unofficial></unofficial>	Hamilton ON	
SPL	PHILIP ENVIRONMENTAL INC.	MOTOR VEHICLE (OPERATING FLUID)	HAMILTON CITY ON	
SPL	PHILIP ENTERPRISES	HAMILTON WASTE DISPOSAL SITE.	HAMILTON CITY ON	
SPL	PHILIP ENTERPRISES	TRANSPORT TRUCK (CARGO)	HAMILTON CITY ON	
SPL	PHILIP ENVIRONMENTAL INC.	MOTOR VEHICLE (OPERATING FLUID)	HAMILTON CITY ON	
SPL	PHILIP ENTERPRISES	HAMILTON WASTE DISPOSAL SITE.	HAMILTON CITY ON	
SPL	PHILIP ENTERPRISES	HAMILTON WASTE DISPOSAL SITE.	HAMILTON CITY ON	
SPL	City of Hamilton; Hamilton Street Railway Company		Hamilton ON	
SPL	Hamilton Street Railway Company		Hamilton ON	
WDS	PSC Industrial Services Canada Inc.		Hamilton ON	
WDS	Newalta Industrial Services Inc.		Hamilton ON	
WDS	Newalta Corporation	former City of Stoney Creek	Hamilton ON	

WWIS HAMILTON ON

## Unplottable Report

Site: R.M. OF HAMILTON-WENTWORTH

BRANT STREET PH. 3 HAMILTON CITY ON

Certificate #: 3-0016-89-Application Year: 89

Issue Date: 1/19/1989
Approval Type: Municipal sewage
Status: Approved

Status: Application Type: Client Name:: Client Address:: Client City:: Client Postal Code:: Project Description::

Contaminants:: Emission Control::

Site: R.M. OF HAMILTON-WENTWORTH

BRANT ST. PH. 3 HAMILTON CITY ON

 Certificate #:
 7-0017-89 

 Application Year:
 89

 Issue Date:
 1/19/1989

 Approval Type:
 Municipal water

 Status:
 Approved

Application Type: Client Name:: Client Address:: Client City:: Client Postal Code:: Project Description:: Contaminants::

**Emission Control::** 

Site: R.M. OF HAMILTON-WENTWORTH

PT.LOT 10,C.1/HILLYARD ST. HAMILTON ON

Certificate #:7-0032-98-Application Year:98Issue Date:2/3/1998Approval Type:Municipal waterStatus:Approved

Application Type: Client Name:: Client Address:: Client City:: Client Postal Code:: Project Description:: Contaminants:: Emission Control::

<u>Site:</u> PHILIP ENTERPRISES INC. HAMILTON CITY ON

**Certificate #:** 8-2027-85-000

Database: CA

Database:

Database:

Database: CA

CA

Application Year: 85 1/11/90 Issue Date: Industrial air Approval Type:

Status:

Application Type: Client Name:: Client Address:: Client City:: Client Postal Code:: Project Description::

Contaminants:: **Emission Control::**  **Application Cancelled** 

Site: Newalta Industrial Services Inc.

Mobile Facility Hamilton ON

Database: CA

3151-6UFJFA Certificate #: Application Year: 2007 1/18/2007 Issue Date:

Waste Management Systems Approval Type:

Amended Status:

Application Type: Client Name:: Client Address:: Client City:: Client Postal Code:: Project Description:: Contaminants::

**Emission Control::** 

Site: Database: CA

Sherman Avenue North Hamilton ON

0752-5BRMKV Certificate #:

Application Year: 02 Issue Date: 7/19/02

Municipal & Private water Approval Type:

Approved Status:

Application Type: New Certificate of Approval

Client Name:: City of Hamilton

Client Address:: 71 Main Street West, 2nd Floor

Client City:: Hamilton L8N 3T4 Client Postal Code::

Project Description:: This application is for the construction of watermains and appurtenances on Sherman Avenue North from King

Street to Cannon Street.

Contaminants::

Emission Control::

Site: Newalta Industrial Services Inc. Mobile Facility Hamilton ON

Database: CA

Order No: 20161213053

Certificate #: 3151-6UFJFA Application Year: 2007 10/31/2007 Issue Date:

Approval Type: Waste Management Systems

Status: Approved

Application Type: Client Name:: Client Address:: Client City::

Client Postal Code:: Project Description:: Contaminants:: **Emission Control:**:

PHILIP ENTERPRISES INC. Site: Database: CONV

File No.:

**Publication Title: Publication City:** 

UrI:

Crown Brief No.: 96-0040-0131 Ministry District: **HAMILTON** 

WEST CENTRAL REGION Region:

Description:: TRANSPORTING BEEF TALLOW, FAT TRAP AND PAPER SLUDGE WASTE TO A SITE NOT CURRENTLY

OPERATING UNDER A CERTIFICATE OF APPROVAL.

--Details--

**Publication Date:** 

Count: EPA Act: Act/Regulation/Section: EPA- -186(3) 8/14/97 Date Charged:

Charge Disposition: SUSPENDED SENTENCE

Fine: \$500.00

Site: CANADIAN WASTE SERVICES INC. Database: CONV ON

File No.: **Publication Title:** 

**Publication City:** 

Url:

Crown Brief No.:

98-0000-9002

Ministry District:

WEST CENTRAL REGION

Region:

THIS IS THE WEST CENTRAL BRIEF FOR ALL P.O.A. TICKETS. Description::

--Details--

**Publication Date:** 

Count:

**EPA** Act: EPA- -186(3) Act/Regulation/Section: Date Charged: 3/16/98

Charge Disposition: SUSPENDED SENTENCE

\$300.00 Fine:

PHILIP ENTERPRISES INC. Site: Database:

CONV

Order No: 20161213053

File No.:

**Publication Title: Publication City:** 

ON

Url:

98-0000-9002 Crown Brief No.:

**Ministry District:** 

WEST CENTRAL REGION Region:

THIS IS THE WEST CENTRAL BRIEF FOR ALL P.O.A. TICKETS. Description::

--Details--

**Publication Date:** 

1 Count: Act: EPA

Act/Regulation/Section: EPA- -186(3) Date Charged: 10/27/99

SUSPENDED SENTENCE Charge Disposition:

\$300.00 Fine:

**Publication Date:** 

1 Count: **EPA** Act:

Act/Regulation/Section: EPA-347-17(10)

Date Charged: 11/8/99

Charge Disposition: SUSPENDED SENTENCE

Fine: \$200.00

Site: CANADIAN WASTE SERVICES INC.

Database: ON CONV

File No.:

**Publication Title: Publication City:** 

Url:

Crown Brief No.: 98-0000-9002

Ministry District:

WEST CENTRAL REGION Region:

Description:: THIS IS THE WEST CENTRAL BRIEF FOR ALL P.O.A. TICKETS.

--Details--

Count: 1

**Publication Date:** 

Act: **EPA** 

Act/Regulation/Section: EPA-347-16(3)

Date Charged: 8/19/99

SUSPENDED SENTENCE Charge Disposition:

Fine: \$305.00

Site: Dofasco Inc. Database: **Burlington Street East Hamilton ON** CONV

File No.: 021602

**Publication Title: Publication City:** 

Crown Brief No.: **Ministry District:** 

Region:

Description:: Dofasco Inc. has been fined \$60,000 ' plus a victim fine surcharge ' after being found guilty of one count under the

Ontario Water Resources Act (OWRA). Dofasco Inc. is an integrated steel mill on Burlington Street East in Hamilton, Ontario. Hamilton Harbour is a habitat for both aquatic life and a number of different bird species. The court heard that an investigation by Ministry of the Environment (MOE) staff found that, on January 21, 2000, a significant amount of wash oil spilled from a company by-product mill storm sewer outfall eventually discharging into the Hamilton Harbour. The spill resulted in the deaths of more than 100 ducks, birds and waterfowl as well as numerous fish. Dofasco Inc. officials did not report the spill until approximately 3.5 hours after the oil was spotted in the boat slip. The court found that the company should have reported the spill immediately to MOE rather than delay the report while it investigated the cause of the spill. By failing to forthwith notify the minister of a discharge of wash oil into the Hamilton Harbour that may impair the quality of the water of any waters, Dofasco Inc. acted contrary to Section 30(2) under the OWRA. The company was found guilty of the single charge and was fined

Order No: 20161213053

\$60,000 plus a \$15,000 victim fine surcharge, for a total fine of \$75,000.

--Details--

**Publication Date:** Count:

Act: **OWRA** OWRA- -30(2) Act/Regulation/Section: Date Charged: 2/14/2005

Fine, plus victim fine surcharge Charge Disposition:

Fine: \$75.000 <u>Site:</u> PHILIP ENTERPRISES INC.

Database:

ON CONV

File No.:

Publication Title: Publication City:

UrI:

Crown Brief No.: 99-0108-0288
Ministry District: HAMILTON

Region: WEST CENTRAL REGION

Description:: STORING WASTE ON SITE BEYOND TIME ALLOTTED AND FAILING TO LABEL ALL DRUMS AND

CONTAINERS WITH WASTES AND RECYCLABLE MATERIALS

--Details--

**Publication Date:** 

 Count:
 1

 Act:
 EPA

 Act/Pegulation/Section:
 EPA

Act/Regulation/Section: EPA- -186(3)
Date Charged: 9/21/00

Charge Disposition: SUSPENDED SENTENCE

**Fine:** \$2,000.00

Publication Date:

 Count:
 1

 Act:
 EPA

 Act/Regulation/Section:
 EPA- -186(3)

Date Charged:9/21/00Charge Disposition:SUSPENDED SENTENCE

Fine: \$2,000.00

Site: AIR LIQUIDE CANADA INC. Database:

File No.:

Publication Title: Publication City:

Url:

Crown Brief No.: 00-0137-0295
Ministry District: HAMILTON

Region: WEST CENTRAL REGION

DESCRIPTION:: DISCHARGE A CONTAMINANT, NAMELY NOISE INTO THE NATURAL ENVIRONMENT THAT WAS LIKELY TO

CAUSE AN ADVERSE EFFECT.

--Details--

**Publication Date:** 

 Count:
 1

 Act:
 EPA

 Act/Regulation/Section:
 EPA- -14(1)

 Date Charged:
 11/28/00

Charge Disposition: SUSPENDED SENTENCE

**Fine:** \$25,000.00

<u>Site:</u> BRANDER TRUCKING LTD. Database:

ON CONV

Order No: 20161213053

File No.:

Publication Title: Publication City:

Url:

**Crown Brief No.:** 98-0000-9002

Ministry District:

Region: WEST CENTRAL REGION

THIS IS THE WEST CENTRAL BRIEF FOR ALL P.O.A. TICKETS. Description::

--Details--

Publication Date:

Count: Act: **EPA** Act/Regulation/Section: EPA- -18(1) Date Charged: 12/29/00

Charge Disposition: SUSPENDED SENTENCE

Fine: \$305.00

**Publication Date:** 

Count: **EPA** Act: Act/Regulation/Section: EPA- -186(3) Date Charged: 12/29/00

SUSPENDED SENTENCE Charge Disposition:

Fine: \$305.00

WMI WASTE MANAGEMENT OF CANADA Site:

Database: CONV ON

File No.:

**Publication Title: Publication City:** 

Url:

Crown Brief No.: 98-0000-9002

Ministry District:

WEST CENTRAL REGION Region:

THIS IS THE WEST CENTRAL BRIEF FOR ALL P.O.A. TICKETS. Description::

--Details--

**Publication Date:** 

Count: **EPA** Act:

EPA-347-16(3) Act/Regulation/Section: Date Charged: 1/13/98

SUSPENDED SENTENCE Charge Disposition:

\$300.00 Fine:

AMCAN CASTINGS LTD. Site: Database:

**CONV** ON

File No.:

**Publication Title: Publication City:** 

UrI:

99-0275-0183 Crown Brief No.: **Ministry District: HAMILTON** 

Region: WEST CENTRAL REGION

USING AND OPERATING FURNACES, BAGHOUSE EXHAUSTS AND GENERAL EXHAUST FANS WITHOUT Description::

Order No: 20161213053

AN APPROVAL HAVING BEEN ISSUED BY THE DIRECTOR.

--Details--

**Publication Date:** 

Count: **EPA** Act: Act/Regulation/Section: EPA- -9(7) Date Charged: 7/20/00

SUSPENDED SENTENCE Charge Disposition:

\$8,000.00 Fine:

CANADIAN WASTE SERVICES INC. Site: Database: **CONV** 

ON

File No.:

**Publication Title: Publication City:** 

Crown Brief No.:

98-0000-9002

**Ministry District:** 

WEST CENTRAL REGION

Region:

Description:: THIS IS THE WEST CENTRAL BRIEF FOR ALL P.O.A. TICKETS.

--Details--

**Publication Date:** 

1 Count: Act: EPA Act/Regulation/Section: EPA- -186{3)

Date Charged: 10/17/01 Charge Disposition: SUSPENDED SENTENCE

\$305.00 Fine:

**Publication Date:** 

Count: 1 Act: **EPA** Act/Regulation/Section: EPA- -186{3)

Date Charged: 10/17/01 Charge Disposition: SUSPENDED SENTENCE

\$305.00 Fine:

Site: **BRANDER TRUCKING LIMITED** ON

Database: CONV

File No.: **Publication Title: Publication City:** 

Url:

98-0000-9002 Crown Brief No.:

Ministry District:

WEST CENTRAL REGION Region:

THIS IS THE WEST CENTRAL BRIEF FOR ALL P.O.A. TICKETS. Description::

--Details--

**Publication Date:** 

Count: **EPA** Act: Act/Regulation/Section: EPA- -186(3) Date Charged: 9/10/02

SUSPENDED SENTENCE Charge Disposition:

Fine: \$305.00

PHILIP SERVICES INC. Site:

Database: CONV

File No.:

**Publication Title: Publication City:** 

Crown Brief No.: 98-0000-9002

Ministry District: Region:

WEST CENTRAL REGION

Description::

THIS IS THE WEST CENTRAL BRIEF FOR ALL P.O.A. TICKETS.

--Details--

**Publication Date:** 

Count: 1
Act: EPA

Act/Regulation/Section: EPA- -186(3)
Date Charged: 5/23/01

Charge Disposition: SUSPENDED SENTENCE

**Fine:** \$305.00

Site: PHILIP ENTERPRISES INC. Database: CONV

File No.:

Publication Title: Publication City:

Url:

Crown Brief No.: 98-0182-0169
Ministry District: HAMILTON

Region: WEST CENTRAL REGION

Description:: PERMIT THE OPERATION OF A HEAVY DIESEL-FUELLED MOTOR VEHICLE THAT CONTRAVENES THE

EMISSION STANDARDS.

--Details--

**Publication Date:** 

Count: 1
Act: EPA

Act/Regulation/Section: EPA-361/98-12(5)

Date Charged: 1/5/99

Charge Disposition: SUSPENDED SENTENCE

**Fine:** \$200.00

Site: CANADIAN WASTE SERVICES INC. Database:
ON CONV

File No.:

Publication Title: Publication City:

Url:

Crown Brief No.: 01-0153-0515
Ministry District: HAMILTON

Region: WEST CENTRAL REGION

Description:: OPERATE A WASTE MANAGEMENT SYSTEM WHEN THE VEHICLE BODY IS NOT LEAK PROOF.

--Details--

Publication Date:

Count: 1
Act: EPA

Act/Regulation/Section: EPA-347-16 (3)

Date Charged: 12/4/01

Charge Disposition: SUSPENDED SENTENCE

**Fine:** \$305.00

Site: Philip Enterprises Inc. Database: EBR

Order No: 20161213053

Company Name:

Year: 1996 Notice Date:

EBR Registry No.: IA6E1509

Ministry Ref. No.:

Notice Type: Instrument

Instrument Type: EPA s. 9 - Approval for discharge into the natural environment other than water (i.e. Air)

10/9/96 Proposal Date: Location: City of Hamilton

Philip Enterprises Inc., Hamilton division, P.O. Box 423, Depot 1, 651 Burlington Street East, Hamilton, Ontario, L8L Proponent Address:

7W2

Site: Philip Enterprises Inc.

City of Hamilton ON

Database: **EBR** 

Company Name:

Year: 1997

Notice Date:

IA7E0692 EBR Registry No.:

Ministry Ref. No.:

Notice Type: Instrument

EPA s. 9 - Approval for discharge into the natural environment other than water (i.e. Air) Instrument Type:

Proposal Date: 5/13/97

Location: City of Hamilton

Proponent Address: Philip Enterprises Inc., Hamilton division, P.O. Box 423, Depot 1, 651 Burlington Street East, Hamilton, Ontario, L8L

7W2

Site: Philip Enterprises Inc.

City of Hamilton ON

Database: **EBR** 

Company Name:

1998 Year:

Notice Date:

EBR Registry No.: IA8E0219

Ministry Ref. No.:

Notice Type: Instrument

EPA s. 9 - Approval for discharge into the natural environment other than water (i.e. Air) Instrument Type:

Proposal Date: 2/23/98

City of Hamilton Location:

Proponent Address: Philip Enterprises Inc.,651 Burlington Street East, Hamilton, Ontario, L8L 7W2

Site: Philip Enterprises Inc.

City of Hamilton ON

Database: **EBR** 

Company Name:

1997 Year: Notice Date:

IA7E0008 EBR Registry No.:

Ministry Ref. No.:

Notice Type: Instrument

Instrument Type: EPA s. 9 - Approval for discharge into the natural environment other than water (i.e. Air)

Proposal Date: 1/9/97

City of Hamilton Location:

Proponent Address: Philip Enterprises Inc., Hamilton division, P.O. Box 423, Depot 1, 651 Burlington Street East, Hamilton, Ontario, L8L

7W2

Canadian Waste Services Inc. One Connie Street Site:

City of Hamilton ON

Database:

Order No: 20161213053

Company Name:

Year: 1997

Notice Date: EBR Registry No.: IA7E0898

Ministry Ref. No.:

Notice Type: Instrument

Instrument Type: EPA s. 27 - Approval for a waste disposal site.

6/19/97 Proposal Date: Location: City of Hamilton

Proponent Address: Canadian Waste Services Inc.One Connie Street, North York, Ontario, M6L 2H8 Site: Database:

Burlington St E Hamilton ON

Postal Code: City: Address2: Address1: Provstate:

Order No.: 20050321025

Addit. Info Ordered::

**Report Date:** 3/23/2005

Report Type:

Search Radius (km): 0.35

Site: ARCELORMITTAL DOFASCO G.P.

GTE10 BURLINGTON ST E HAMILTON ON NULL

Database: FST

**FST** 

**FST** 

Order No: 20161213053

Instance Number:

Cont Name:

Instance Type: FS Liquid Fuel Tank

Fuel Type:DieselStatus:ActiveCapacity:45460Tank Material:Steel

Corrosion Protection: Impressed Current Tank Type: Single Wall UST

Install Year: 1978

Parent Facility Type: Fuels Safety Private Fuel Outlet - Self Serve

10776131

Facility Type: FS Liquid Fuel Tank

Site: ARCELORMITTAL DOFASCO G.P. Database:

GATE 10 BURLINGTON ST E HAMILTON ON NULL

Instance Number: Cont Name: 10777505

Instance Type:

FS Liquid Fuel Tank

Fuel Type:DieselStatus:ActiveCapacity:44463Tank Material:Steel

Corrosion Protection: Impressed Current Tank Type: Single Wall UST

Install Year: 1978

Parent Facility Type: Fuels Safety Private Fuel Outlet - Self Serve

Facility Type: FS Liquid Fuel Tank

<u>Site:</u> ARCELORMITTAL DOFASCO G.P. Database:

GATE 10 BURLINGTON ST E HAMILTON ON NULL

Instance Number:

10777522

Cont Name: Instance Type:

FS Liquid Fuel Tank

Fuel Type:DieselStatus:ActiveCapacity:45460Tank Material:Steel

Corrosion Protection:Impressed CurrentTank Type:Single Wall UST

Install Year: 1978

Parent Facility Type: Fuels Safety Private Fuel Outlet - Self Serve

Facility Type: FS Liquid Fuel Tank

ARCELORMITTAL DOFASCO G.P. Site:

GTE10 BURLINGTON ST E HAMILTON ON NULL

Instance Number: 10776149

Cont Name:

Instance Type: FS Liquid Fuel Tank

Fuel Type: Diesel Active Status: Capacity: 44463 Tank Material: Steel

Impressed Current **Corrosion Protection:** Tank Type: Single Wall UST

Install Year: 1978

Parent Facility Type: Fuels Safety Private Fuel Outlet - Self Serve

FS Liquid Fuel Tank Facility Type:

Site: ARCELORMITTAL DOFASCO INC

Database: **FSTH** GTE10 BURLINGTON ST E HAMILTON ON 1/17/1991

License Issue Date: Tank Status: Licensed Tank Status As Of: December 2008 Private Fuel Outlet Operation Type:

Gasoline Station - Self Serve Facility Type:

--Details--

1978 Year of Installation: Active Status:

**Corrosion Protection:** 

45460 Capacity:

Tank Fuel Type: Liquid Fuel Single Wall UST - Diesel

DOFASCO INC ATTN PL MCGLOIN Site: Database: GTE10 BURLINGTON ST E HAMILTON ON **FSTH** 

1/17/1991 License Issue Date: Tank Status: Licensed Tank Status As Of: August 2007 Private Fuel Outlet Operation Type:

Facility Type: Gasoline Station - Self Serve

--Details--

Status: Active Year of Installation: 1978

**Corrosion Protection:** 

Capacity: 44463

Tank Fuel Type: Liquid Fuel Single Wall UST - Diesel

ARCELORMITTAL DOFASCO INC Site: Database: **FSTH** 

GTE10 BURLINGTON ST E HAMILTON ON

License Issue Date: 1/17/1991 Tank Status: Licensed Tank Status As Of: December 2008

Operation Type: Private Fuel Outlet Gasoline Station - Self Serve Facility Type:

--Details--

Active Status: Year of Installation: 1978

**Corrosion Protection:** 

Database: **FST** 

**Capacity:** 44463

Tank Fuel Type: Liquid Fuel Single Wall UST - Diesel

Site: DOFASCO INC

GATE 10 BURLINGTON ST E HAMILTON ON

Database: FSTH

License Issue Date:1/11/1991Tank Status:LicensedTank Status As Of:August 2007Operation Type:Private Fuel Outlet

Facility Type: Gasoline Station - Self Serve

--Details--

Status: Active
Year of Installation: 1978
Corrosion Protection:
Capacity: 44463

Tank Fuel Type: Liquid Fuel Single Wall UST - Diesel

Site: DOFASCO INC ATTN PL MCGLOIN

GTE10 BURLINGTON ST E HAMILTON ON

Database: FSTH

License Issue Date:1/17/1991Tank Status:LicensedTank Status As Of:August 2007Operation Type:Private Fuel Outlet

Facility Type: Gasoline Station - Self Serve

--Details--

Status: Active Year of Installation: 1978

Corrosion Protection:

**Capacity:** 45460

Tank Fuel Type: Liquid Fuel Single Wall UST - Diesel

Site: DOFASCO INC

GATE 10 BURLINGTON ST E HAMILTON ON

Database: FSTH

License Issue Date:1/11/1991Tank Status:LicensedTank Status As Of:August 2007Operation Type:Private Fuel Outlet

Facility Type: Gasoline Station - Self Serve

--Details--

Status: Active Year of Installation: 1978

Corrosion Protection:

Capacity: 45460

Tank Fuel Type: Liquid Fuel Single Wall UST - Diesel

Site: TOROMONT

BURLINGTON STREET, DOFASCO HAMILTON ON L8N 3J5

Database: GEN

Order No: 20161213053

PO Box Num:

 Status:
 Registered

 Country:
 Canada

 Generator #:
 ON1767316

 Approval Yrs::
 As of Sep 2016

SIC Code:

SIC Description:

--Details--

Waste Code: 213 I

Waste Description: Petroleum distillates

Waste Code: 252 L

Waste Description: Waste crankcase oils and lubricants

Site: FEDNAV LIMITED

WENTWORTH STREET NORHT PIER #14 HAMILTON ON

Database: GEN

PO Box Num:

Status: Country: Generator #:

Generator #: ON0655301
Approval Yrs:: 2011
SIC Code: 488320, 493110

SIC Description: Marine Cargo Handling, General Warehousing and Storage

--Details--

Waste Code: 252

Waste Description: WASTE OILS & LUBRICANTS

Waste Code: 213

Waste Description: PETROLEUM DISTILLATES

Site: FEDNAV LIMITED

WENTWORTH STREET NORHT PIER #14 HAMILTON ON

Database: GEN

PO Box Num:

Status: Country:

 Generator #:
 ON0655301

 Approval Yrs::
 2013

 400000 4000
 400000 4000

**SIC Code:** 488320, 493110

SIC Description: MARINE CARGO HANDLING, GENERAL WAREHOUSING AND STORAGE

--Details--

Waste Code: 213

Waste Description: PETROLEUM DISTILLATES

Waste Code: 252

Waste Description: WASTE OILS & LUBRICANTS

Site: FEDNAV LIMITED

WENTWORTH STREET NORHT PIER #14 HAMILTON ON L8L 7W9

Database: GEN

Order No: 20161213053

PO Box Num:

Status: Country:

Generator #: ON0655301 Approval Yrs:: As of May 2015

SIC Code: SIC Description:

--Details--

Waste Code: 213

Waste Description: Petroleum distillates

Waste Code: 252

Waste Description: Waste crankcase oils and lubricants

**FEDNAV LIMITED** Database: Site: WENTWORTH STREET NORHT PIER #14 HAMILTON ON L8L 7W9

PO Box Num: Status: Country:

Generator #: ON0655301 Approval Yrs:: 04,07,08 488320 SIC Code:

SIC Description: Marine Cargo Handling

--Details--

Waste Code: 213

Waste Description: PETROLEUM DISTILLATES

Waste Code: 252

Waste Description: WASTE OILS & LUBRICANTS

**FEDNAV LIMITED** Database: Site: WENTWORTH STREET NORHT PIER #14 HAMILTON ON

PO Box Num: Status: Country:

ON0655301 Generator #: Approval Yrs:: 2010

SIC Code: 488320, 493110

SIC Description: Marine Cargo Handling, General Warehousing and Storage

--Details--

Waste Code: 213

Waste Description: PETROLEUM DISTILLATES

Waste Code:

Waste Description: WASTE OILS & LUBRICANTS

**FEDNAV LIMITED** Site: Database: WENTWORTH STREET NORHT PIER #14 HAMILTON ON L8L 7W9

PO Box Num: Status: Country:

Generator #: ON0655301 Approval Yrs:: 2012 488320, 493110 SIC Code:

Marine Cargo Handling, General Warehousing and Storage SIC Description:

--Details--

Waste Code:

PETROLEUM DISTILLATES Waste Description:

Waste Code: 252

WASTE OILS & LUBRICANTS Waste Description:

Site: **FEDNAV LIMITED** Database:

WENTWORTH STREET NORHT PIER #14 HAMILTON ON L8L 7W9

PO Box Num:

**GEN** 

**GEN** 

**GEN** 

Status: Country:

ON0655301 Generator #: Approval Yrs:: 05,06,07,08 SIC Code: 488320

SIC Description: Marine Cargo Handling

--Details--

213 Waste Code:

Waste Description: PETROLEUM DISTILLATES

Waste Code: 252

Waste Description: WASTE OILS & LUBRICANTS

Site: FEDNAV LIMITED

WENTWORTH STREET NORHT PIER #14 HAMILTON ON L8L 7W9

Database: **GEN** 

Database: **GEN** 

Database: **GEN** 

Order No: 20161213053

PO Box Num:

Status: Registered Country: Canada Generator #: ON0655301 Approval Yrs:: As of Sep 2016

SIC Code: SIC Description:

--Details--

Waste Code: 213 T

Waste Description: Petroleum distillates

Waste Code: 252 L

Waste Description: Waste crankcase oils and lubricants

Site: PGM Rail Services Ltd.

Hamilton Port Authority Sherman Ave North Hamilton ON L8L 1K1

PO Box Num:

Status: Country:

Generator #: ON7335656 Approval Yrs:: 2012 SIC Code: 482112

Short-Haul Freight Rail Transportation SIC Description:

--Details--

266 Waste Code:

PHENOLIC WASTES Waste Description:

Site: PGM Rail Services Ltd.

Hamilton Port Authority Sherman Ave North Hamilton ON

PO Box Num:

Status: Country:

Generator #: ON7335656 2009 Approval Yrs:: SIC Code: 482112

SIC Description: Short-Haul Freight Rail Transportation

--Details--

Waste Code: 266

Waste Description: PHENOLIC WASTES Site: PGM Rail Services Ltd.

Hamilton Port Authority Sherman Ave North Hamilton ON

Database: GEN

PO Box Num:

Status: Country:

 Generator #:
 ON7335656

 Approval Yrs::
 2013

 SIC Code:
 482112

SIC Description:

--Details--

Waste Code: 266

Waste Description: PHENOLIC WASTES

Site: PGM Rail Services Ltd.

Hamilton Port Authority Sherman Ave North Hamilton ON L8L 1K1

Database: GEN

PO Box Num: Status: Country:

Generator #: ON7335656
Approval Yrs:: As of May 2015

SIC Code: SIC Description:

--Details--

Waste Code: 266

Waste Description: Phenolic waste streams

Site: PGM Rail Services Ltd.

Hamilton Port Authority Sherman Ave North Hamilton ON

Database: GEN

PO Box Num: Status: Country:

 Generator #:
 ON7335656

 Approval Yrs::
 2010

 SIC Code:
 482112

SIC Description: Short-Haul Freight Rail Transportation

--Details--

Waste Code: 266

Waste Description: PHENOLIC WASTES

Site: PGM Rail Services Ltd.

Hamilton Port Authority Sherman Ave North Hamilton ON L8L 1K1

Database: GEN

Order No: 20161213053

PO Box Num:

Status:RegisteredCountry:CanadaGenerator #:ON7335656Approval Yrs::As of Sep 2016

SIC Code: SIC Description:

--Details--

Waste Code: 266 B

Waste Description: Phenolic waste streams

Site: PGM Rail Services Ltd.

Hamilton Port Authority Sherman Ave North Hamilton ON L8L 1K1

Database: GEN

PO Box Num: Status: Country: Generator #:

 Generator #:
 ON7335656

 Approval Yrs::
 07,08

 SIC Code:
 482112

SIC Description: Short-Haul Freight Rail Transportation

--Details--

Waste Code: 266

Waste Description: PHENOLIC WASTES

Site: PGM Rail Services Ltd.

Hamilton Port Authority Sherman Ave North Hamilton ON

Database: GEN

PO Box Num: Status: Country: Generator #:

 Generator #:
 ON7335656

 Approval Yrs::
 2011

 SIC Code:
 482112

SIC Description: Short-Haul Freight Rail Transportation

--Details--

Waste Code: 266

Waste Description: PHENOLIC WASTES

Site: Strongco

Burlington Street, Dofasco Hamilton ON L8N 3J5

Database: GEN

PO Box Num: Status: Country:

 Generator #:
 ON9132024

 Approval Yrs::
 2012

 SIC Code:
 417210

SIC Description: Construction and Forestry Machinery Equipment and Supplies Wholesaler-Distributors

--Details--

Waste Code: 252

Waste Description: WASTE OILS & LUBRICANTS

Waste Code: 213

Waste Description: PETROLEUM DISTILLATES

Site: TOROMONT LTD.

BURLINGTON STREET, DOFASCO HAMILTON ON L8N 3J5

Database: GEN

Order No: 20161213053

PO Box Num: Status: Country:

 Generator #:
 ON1767316

 Approval Yrs::
 97,98,99

 SIC Code:
 5622

SIC Description: PLUMBING, ETC., WH.

--Details--

Waste Code: 212

Waste Description: ALIPHATIC SOLVENTS

Site: TOROMONT

BURLINGTON STREET, DOFASCO HAMILTON ON

Database: GEN

PO Box Num:

Status: Country:

 Generator #:
 ON1767316

 Approval Yrs::
 2009

 SIC Code:
 488490

SIC Description: Other Support Activities for Road Transportation

--Details--

Waste Code: 212

Waste Description: ALIPHATIC SOLVENTS

Waste Code: 213

Waste Description: PETROLEUM DISTILLATES

Waste Code: 252

Waste Description: WASTE OILS & LUBRICANTS

Site: Strongco

Burlington Street, Dofasco Hamilton ON

Database: GEN

PO Box Num:

Status: Country:

 Generator #:
 ON9132024

 Approval Yrs::
 2013

 SIC Code:
 417210

SIC Description: CONSTRUCTION AND FORESTRY MACHINERY, EQUIPMENT AND SUPPLIES WHOLESALER-

DISTRIBUTORS

--Details--

Waste Code: 252

Waste Description: WASTE OILS & LUBRICANTS

Waste Code: 213

Waste Description: PETROLEUM DISTILLATES

Site: TOROMONT

BURLINGTON STREET, DOFASCO HAMILTON ON L8N 3J5

Database: GEN

Order No: 20161213053

PO Box Num:

Status: Country:

Generator #: ON1767316
Approval Yrs:: As of May 2015

SIC Code: SIC Description:

--Details--

Waste Code: 213

Waste Description: Petroleum distillates

Waste Code: 252

Waste Description: Waste crankcase oils and lubricants

<u>Site:</u> TOROMONT Database:
BURLINGTON STREET, DOFASCO HAMILTON ON L8N 3J5
GEN

PO Box Num: Status: Country:

Generator #: ON1767316

**Approval Yrs::** 00,01,02,03,04,05,06,07,08

**SIC Code:** 5622

SIC Description: PLUMBING, ETC., WH.

--Details--

Waste Code: 212

Waste Description: ALIPHATIC SOLVENTS

Waste Code: 213

Waste Description: PETROLEUM DISTILLATES

Site: TOROMONT Database:
BURLINGTON STREET, DOFASCO HAMILTON ON GEN

PO Box Num: Status: Country:

 Generator #:
 ON1767316

 Approval Yrs::
 2013

 SIC Code:
 488490

SIC Description: OTHER SUPPORT ACTIVITIES FOR ROAD TRANSPORTATION

--Details--

Waste Code: 213

Waste Description: PETROLEUM DISTILLATES

Waste Code: 212

Waste Description: ALIPHATIC SOLVENTS

Waste Code: 252

Waste Description: WASTE OILS & LUBRICANTS

Site: TOROMONT Database: BURLINGTON STREET, DOFASCO HAMILTON ON GEN

Order No: 20161213053

PO Box Num: Status: Country:

 Generator #:
 ON1767316

 Approval Yrs::
 2010

 SIC Code:
 488490

SIC Description: Other Support Activities for Road Transportation

--Details--

Waste Code: 212

Waste Description: ALIPHATIC SOLVENTS

Waste Code: 213

Waste Description: PETROLEUM DISTILLATES

Waste Code: 252

Waste Description: WASTE OILS & LUBRICANTS

Site: Strongco

Burlington Street, Dofasco Hamilton ON L8N 3J5

Database: GEN

PO Box Num:

Status: Country:

Generator #: ON9132024
Approval Yrs:: As of April 2014

SIC Code: SIC Description:

--Details--

Waste Code: 252

Waste Description: Waste crankcase oils and lubricants

Waste Code: 213

Waste Description: Petroleum distillates

Site: Strongco

Burlington Street, Dofasco Hamilton ON L8N 3J5

Database: GEN

PO Box Num: Status:

Status: Country:

 Generator #:
 ON9132024

 Approval Yrs::
 2010

 SIC Code:
 417210

SIC Description: Construction and Forestry Machinery Equipment and Supplies Wholesaler-Distributors

--Details--

Waste Code: 213

Waste Description: PETROLEUM DISTILLATES

Waste Code: 252

Waste Description: WASTE OILS & LUBRICANTS

Site: Strongco

Burlington Street, Dofasco Hamilton ON L8N 3J5

Database: GEN

PO Box Num:

Status: Country:

 Generator #:
 ON9132024

 Approval Yrs::
 2011

 SIC Code:
 417210

SIC Description: Construction and Forestry Machinery Equipment and Supplies Wholesaler-Distributors

--Details--

Waste Code: 213

Waste Description: PETROLEUM DISTILLATES

Waste Code: 252

Waste Description: WASTE OILS & LUBRICANTS

Site: TOROMONT

BURLINGTON STREET, DOFASCO HAMILTON ON L8N 3J5

Database: GEN

Order No: 20161213053

PO Box Num: Status:

Country:

 Generator #:
 ON1767316

 Approval Yrs::
 2012

 SIC Code:
 488490

SIC Description: Other Support Activities for Road Transportation

--Details--

Waste Code: 213

Waste Description: PETROLEUM DISTILLATES

Waste Code: 252

Waste Description: WASTE OILS & LUBRICANTS

Waste Code: 212

Waste Description: ALIPHATIC SOLVENTS

Site: FEDNAV LIMITED

WENTWORTH STREET NORHT PIER #14 HAMILTON ON

Database: GEN

PO Box Num: Status: Country:

 Generator #:
 ON0655301

 Approval Yrs::
 2009

 SIC Code:
 488320, 493110

SIC Code. 400320, 493110

SIC Description: Marine Cargo Handling, General Warehousing and Storage

--Details--

Waste Code: 213

Waste Description: PETROLEUM DISTILLATES

Waste Code: 252

Waste Description: WASTE OILS & LUBRICANTS

Site: TOROMONT

BURLINGTON STREET, DOFASCO HAMILTON ON

Database:

GEN

PO Box Num:

Status: Country:

 Generator #:
 ON1767316

 Approval Yrs::
 2011

 SIC Code:
 488490

SIC Description: Other Support Activities for Road Transportation

--Details--

Waste Code: 213

Waste Description: PETROLEUM DISTILLATES

Waste Code: 212

Waste Description: ALIPHATIC SOLVENTS

Waste Code: 252

Waste Description: WASTE OILS & LUBRICANTS

Site: Newalta Corporation
Stoney Creek Hamilton ON

Year: 2010
Discharge Type: Air Emissions

Sector: Miscellaneous Industrial

Database: NCPL

Type of Concern: Legislation Non-Compliance

Contaminant:: SUSPENDED PARTICULATE MATTER

Status Report::

--Details--

*Incident Date:* 7/27/2010

Ministry Action: Assessment Complete - Incident Resolved

Facility Action: Other Quantity Min/Max: 112/146

Limit/Unit/Freq: 100 μg/m³ /30min avg

Incident Date: 7/30/2010

Ministry Action: Assessment Complete - Incident Resolved

Facility Action: Other Quantity Min/Max: 132/373

Limit/Unit/Freq: 100 μg/m³/30min avg

*Incident Date:* 7/30/2010

Ministry Action: Assessment Complete - Incident Resolved

Facility Action: Other
Quantity Min/Max: 120/124

Limit/Unit/Freq: 100 μg/m³ /30min avg

Incident Date: 8/3/2010

Ministry Action: Assessment Complete - Incident Resolved

Facility Action: Other Quantity Min/Max: 122/166

Limit/Unit/Freq: 100 μg/m³ /30min avg

Incident Date: 8/4/2010

Ministry Action: Assessment Complete - Incident Resolved

Facility Action: Other Quantity Min/Max: 115/311

Limit/Unit/Freq: 100 μg/m³ /30min avg

*Incident Date:* 8/10/2010

Ministry Action: Assessment Complete - Incident Resolved

Facility Action: Other Quantity Min/Max: 118/118

Limit/Unit/Freq: 100 μg/m³ /30min avg

Incident Date: 8/17/2010

Ministry Action: Assessment Complete - Incident Resolved

Facility Action: Other Quantity Min/Max: 158/171

Limit/Unit/Freq: 100 μg/m³ /30min avg

Incident Date: 8/18/2010

Ministry Action: Assessment Complete - Incident Resolved

Facility Action: Other Quantity Min/Max: 104/171

Limit/Unit/Freq: 100 μg/m³ /30min avg

*Incident Date:* 8/19/2010

Ministry Action: Assessment Complete - Incident Resolved

Facility Action: Other Quantity Min/Max: 103/261

Limit/Unit/Freq: 100 μg/m³ /30min avg

*Incident Date:* 8/20/2010

Ministry Action: Assessment Complete - Incident Resolved

Facility Action: Other Quantity Min/Max: 161/184

Limit/Unit/Freq: 100 μg/m³ /30min avg

*Incident Date:* 9/1/2010

Ministry Action: Assessment Complete - Incident Resolved

Facility Action: Other

Quantity Min/Max: 112/230

Limit/Unit/Freq: 100 μg/m³ /30min avg

*Incident Date:* 9/2/2010

Ministry Action: Assessment Complete - Incident Resolved

Facility Action: Other Quantity Min/Max: 178/178

Limit/Unit/Freq: 100 μg/m³ /30min avg

Incident Date: 9/7/2010

Ministry Action: Assessment Complete - Incident Resolved

Facility Action: Other Quantity Min/Max: 298/325

Limit/Unit/Freq: 100 μg/m³ /30min avg

*Incident Date:* 9/8/2010

Ministry Action: Assessment Complete - Incident Resolved

Facility Action: Other Quantity Min/Max: 106/120

Limit/Unit/Freq: 100 μg/m³ /30min avg

*Incident Date:* 9/21/2010

Ministry Action: Assessment Complete - Incident Resolved

Facility Action: Other Quantity Min/Max: 109/175

Limit/Unit/Freq: 100 μg/m³ /30min avg

*Incident Date:* 9/22/2010

Ministry Action: Assessment Complete - Incident Resolved

Facility Action: None Required Quantity Min/Max: 167/100

Limit/Unit/Freq: 100 μg/m³ /30min avg

*Incident Date:* 9/24/2010

Ministry Action: Assessment Complete - Incident Resolved

Facility Action: Other Quantity Min/Max: 122/170

Limit/Unit/Freq: 100 μg/m³ /30min avg

*Incident Date:* 10/18/2010

Ministry Action: Assessment Complete - Incident Resolved

Facility Action: Other Quantity Min/Max: 168/168

Limit/Unit/Freq: 100 μg/m³ /30min avg

**Quantity Min/Max:** 149/149

Limit/Unit/Freq: 100 μg/m³ /30min avg

Incident Date: 1/9/2010
Facility Action: Other

Ministry Action: Assessment Complete - Incident Resolved

*Incident Date:* 1/30/2010

Limit/Unit/Freq: 100 μg/m³ /30min avg

**Quantity Min/Max:** 111/111 **Facility Action:** None Required

Ministry Action: Assessment Complete - Incident Resolved

*Incident Date:* 10/20/2010

Limit/Unit/Freq: 100 μg/m³ /30min avg

**Quantity Min/Max:** 108/144 **Facility Action:** Other

Ministry Action: Assessment Complete - Incident Resolved

*Incident Date:* 10/25/2010

Limit/Unit/Freq: 100 μg/m³ /30min avg

Quantity Min/Max:270/270Facility Action:None Required

Ministry Action: Assessment Complete - Incident Resolved

*Incident Date:* 10/27/2010

Limit/Unit/Freq: 100 μg/m³ /30min avg

**Quantity Min/Max:** 102/145 **Facility Action:** None Required

Ministry Action: Assessment Complete - Incident Resolved

*Incident Date:* 10/28/2010

Limit/Unit/Freq: 100 μg/m³ /30min avg

**Quantity Min/Max:** 106/106 **Facility Action:** Other

Ministry Action: Assessment Complete - Incident Resolved

*Incident Date:* 11/1/2010

Limit/Unit/Freq: 100 μg/m³ /30min avg

**Quantity Min/Max:** 108/210 **Facility Action:** Other

Ministry Action: Assessment Complete - Incident Resolved

*Incident Date:* 11/2/2010

Limit/Unit/Freq: 100 μg/m³ /30min avg

**Quantity Min/Max:** 125/125 **Facility Action:** Other

Ministry Action: Assessment Complete - Incident Resolved

Incident Date: 11/3/2010

Limit/Unit/Freq: 100 μg/m³ /30min avg

**Quantity Min/Max:** 124/124 **Facility Action:** Other

Ministry Action: Assessment Complete - Incident Resolved

*Incident Date:* 12/6/2010

Limit/Unit/Freq: 100 μg/m³ /30min avg

**Quantity Min/Max:** 112/112 **Facility Action:** Other

Ministry Action: Assessment Complete - Incident Resolved

*Incident Date:* 12/7/2010

Limit/Unit/Freq: 100 μg/m³ /30min avg

**Quantity Min/Max:** 102/132 **Facility Action:** Other

Ministry Action: Assessment Complete - Incident Resolved

Incident Date: 4/3/2010

Limit/Unit/Freq: 100 μg/m³ /30min avg

Quantity Min/Max: 135/323

Facility Action: Operational Process Modification

Ministry Action: Assessment Complete - Incident Resolved

Incident Date: 4/5/2010

Limit/Unit/Freq: 100 μg/m³ /30min avg

**Quantity Min/Max:** 107/131 **Facility Action:** Other

Ministry Action: Assessment Complete - Incident Resolved

*Incident Date:* 4/16/2010

Limit/Unit/Freq: 100 μg/m³ /30min avg

**Quantity Min/Max:** 128/128 **Facility Action:** Other

Ministry Action: Assessment Complete - Incident Resolved

*Incident Date:* 5/3/2010

Limit/Unit/Freq: 100 μg/m³ /30min avg

**Quantity Min/Max:** 107/127 **Facility Action:** Other

Ministry Action: Assessment Complete - Incident Resolved

Incident Date: 5/20/2010

Limit/Unit/Freq: 100 μg/m³/30min avg

**Quantity Min/Max:** 103/143

Facility Action: Other

Ministry Action: Assessment Complete - Incident Resolved

*Incident Date:* 5/27/2010

Limit/Unit/Freq: 100 μg/m³ /30min avg

**Quantity Min/Max:** 104/178 **Facility Action:** Other

Ministry Action: Assessment Complete - Incident Resolved

Incident Date: 5/29/2010

Limit/Unit/Freq: 100 μg/m³ /30min avg

**Quantity Min/Max:** 123/123 **Facility Action:** Other

Ministry Action: Assessment Complete - Incident Resolved

*Incident Date:* 5/31/2010

Limit/Unit/Freq: 100 μg/m³ /30min avg

**Quantity Min/Max:** 106/106 **Facility Action:** Other

Ministry Action: Assessment Complete - Incident Resolved

*Incident Date:* 6/18/2010

Limit/Unit/Freq: 100 μg/m³ /30min avg

**Quantity Min/Max:** 103/156 **Facility Action:** Other

Ministry Action: Assessment Complete - Incident Resolved

*Incident Date:* 6/21/2010

Limit/Unit/Freq: 100 μg/m³ /30min avg

**Quantity Min/Max:** 105/249 **Facility Action:** Other

Ministry Action: Assessment Complete - Incident Resolved

*Incident Date:* 6/23/2010

Limit/Unit/Freq: 100 μg/m³ /30min avg

**Quantity Min/Max:** 107/112 **Facility Action:** Other

Ministry Action: Assessment Complete - Incident Resolved

*Incident Date:* 6/24/2010

Limit/Unit/Freq: 100 μg/m³/30min avg

**Quantity Min/Max:** 142/326 **Facility Action:** Other

Ministry Action: Assessment Complete - Incident Resolved

*Incident Date:* 6/25/2010

Limit/Unit/Freq: 100 μg/m³ /30min avg

**Quantity Min/Max:** 114/141 **Facility Action:** Other

Ministry Action: Assessment Complete - Incident Resolved

*Incident Date:* 6/29/2010

Limit/Unit/Freq: 100 μg/m³ /30min avg

**Quantity Min/Max:** 113/718 **Facility Action:** Other

Ministry Action: Assessment Complete - Incident Resolved

*Incident Date:* 6/30/2010

Limit/Unit/Freq: 100 μg/m³ /30min avg

Quantity Min/Max: 104/261 Facility Action: Other

Ministry Action: Assessment Complete - Incident Resolved

Incident Date: 7/5/2010

Limit/Unit/Freq: 100 μg/m³ /30min avg

**Quantity Min/Max:** 145/295 **Facility Action:** Other

Ministry Action: Assessment Complete - Incident Resolved

Incident Date: 7/6/2010

100 µg/m³ /30min avg Limit/Unit/Freq:

Quantity Min/Max: 163/512 Facility Action: Other

**Ministry Action:** Assessment Complete - Incident Resolved

Incident Date: 7/7/2010

100 µg/m³ /30min avg Limit/Unit/Freq:

Quantity Min/Max: 106/192 Facility Action: None Required

**Ministry Action:** Assessment Complete - Incident Resolved

Incident Date: 7/15/2010

Limit/Unit/Freq: 100 µg/m³ /30min avg

Quantity Min/Max: 121/123 Other Facility Action:

Ministry Action: Assessment Complete - Incident Resolved

7/16/2010 Incident Date:

Limit/Unit/Frea: 100 µg/m³ /30min avg

Quantity Min/Max: 124/210 Other Facility Action:

Ministry Action: Assessment Complete - Incident Resolved

Incident Date:

100 µg/m³ /30min avg Limit/Unit/Freq:

Quantity Min/Max: 147/147 Facility Action: Other

Assessment Complete - Incident Resolved **Ministry Action:** 

7/21/2010 Incident Date:

Limit/Unit/Freq: 100 µg/m³ /30min avg

Quantity Min/Max: 101/130 Facility Action: Other

Assessment Complete - Incident Resolved **Ministry Action:** 

Incident Date: 7/23/2010

Limit/Unit/Freq: 100 µg/m³ /30min avg

Quantity Min/Max: 106/106 Facility Action: Other

**Ministry Action:** Assessment Complete - Incident Resolved

Incident Date: 7/26/2010

100 µg/m³ /30min avg Limit/Unit/Freq:

Quantity Min/Max: 116/194 Facility Action: Other

Assessment Complete - Incident Resolved **Ministry Action:** 

Database:

Order No: 20161213053

Site: DOFASCO INC.

**BURLINGTON ST. NO. 13 STORES HAMILTON ON** 

Company Code: **UNDEFINED** Industry:

Site Status: Transaction Date: Inspection Date:

--Details--

F036000 Label: Serial No.:

PCB Type/Code: ASKAREL/ASKAREL Location: Item/State: TRANSFORMER/FULL

No. of Items:

Manufacturer:

STORED FOR DISPOSAL Status:

176126 KG Contents:

Label: F036001

Serial No.:

PCB Type/Code: ASKAREL/ASKAREL

Location:

Item/State: TRANSFORMER/FULL

No. of Items:

Manufacturer:

Status: STORED FOR DISPOSAL

Contents: 3636 KG

Site: DOFASCO INC.

NO. 13 STORES; BURLINGTON ST. HAMILTON ON

Database: **NPCB** 

Company Code:

Industry:

Site Status:

Transaction Date:

1/29/1996

F0371

Inspection Date:

DOFASCO INC. Site:

**BURLINGTON ST. NO. 13 STORES HAMILTON ON** 

Database: **NPCB** 

F0360 Company Code: Industry: Undefined Site Status: Stored for Disposal 12/30/1995 Transaction Date:

Inspection Date:

--Details--Label: Serial No.:

PCB Type/Code: Askarel/Askarel

Location: Item/State: No. of Items: Manufacturer:

Status: Stored for disposal

Contents:

Label: Serial No.:

PCB Type/Code: Askarel/Askarel

Location: Item/State: No. of Items: Manufacturer:

Status: Stored for disposal

Contents:

DOFASCO INC. Site:

NO. 13 STORES BURLINGTON ST. HAMILTON ON

Database: OPCB

Order No: 20161213053

2003 Year: Site Number: 20194A004

Name Owner:

Additional Site Information:

--Details--

Quantity: 1731.00

Address Site:

Description: Weight of Bulk Liquid with High Level PCBs (>1000 ppm) kg

**Quantity:** 4634.00

Address Site: Description:

Weight of Liquid in Transformer with High Level PCBs (>1000 ppm) kg

Quantity: 5.00

Address Site:

**Description:** Number of Transformers with High Level PCBs (>1000 ppm)

Site: DOFASCO INC.

NO. 13 STORES BURLINGTON ST. HAMILTON ON

Database: OPCB

 Year:
 1998

 Site Number:
 20194A004

Name Owner:

Additional Site Information:

--Details--

**Quantity:** 2159.00

Address Site:

Description: Weight of Bulk Liquid with High Level PCBs (>1000 ppm) kg

**Quantity:** 160413.00

Address Site:

Description: Weight of Liquid in Transformer with High Level PCBs (>1000 ppm) kg

**Quantity:** 97.00

Address Site:

Description: Number of Transformers with High Level PCBs (>1000 ppm)

Quantity: 1.00

Address Site:

Description: Number of Drums of Ballasts with High Level PCBs (>1000 ppm)

**Quantity:** 200.00

Address Site:

**Description:** Calculated Weight (Kg) of Drums of Ballasts with High Level PCBs (>1000 ppm)

**Quantity:** 9.00

Address Site:

**Description:** Number of Capacitors with High Level PCBs (>1000 ppm)

Quantity: 15.00

Address Site:

Description: Number of Drums of Soil with Low Level PCBs (< 1000 ppm) kg

**Quantity:** 6000.00

Address Site:

Description: Calculated Weight (Kg) of Drums of Soil with Low Level PCBs (< 1000 ppm) kg

**Quantity:** 34.00

Address Site:

Description: Number of Drums of Other Material with Low Level PCBs (< 1000 ppm) kg

**Quantity:** 5100.00

Address Site:

**Description:** Calculated Weight of Drums of Other Material with Low Level PCBs (< 1000 ppm) kg

Site: DOFASCO INC.

NO. 13 STORES BURLINGTON ST. HAMILTON ON

Database: OPCB

Order No: 20161213053

 Year:
 2004

 Site Number:
 20194A004

Name Owner:

## Additional Site Information:

--Details--

Quantity: 2

Address Site:

**Description:** Number of Drums of Ballasts with High Level PCBs (>1000 ppm)

**Quantity:** 400

Address Site:

Description: Calculated Weight (Kg) of Drums of Ballasts with High Level PCBs (>1000 ppm)

Quantity: 2700

Address Site:

Description: Calculated Weight (Kg) of Drums of Other Material with High Level PCBs (>1000 ppm) kg

Quantity: 24

Address Site:

**Description:** Number of Transformers with High Level PCBs (>1000 ppm)

**Quantity:** 7

Address Site:

**Description:** Number of Capacitors with High Level PCBs (>1000 ppm)

**Quantity:** 6

Address Site:

**Description:** Number of Drums of Soil with High Level PCBs (>1000 ppm)

Quantity: 2400

Address Site:

Description: Calculated Weight (Kg) of Drums of Soil with High Level PCBs (>1000 ppm)

**Quantity:** 18

Address Site:

**Description:** Number of Drums of Other Material with High Level PCBs (>1000 ppm)

Site: DOFASCO INC.

NO. 13 STORES BURLINGTON ST. HAMILTON ON

Database: OPCB

Order No: 20161213053

 Year:
 1995

 Site Number:
 20194A004

Name Owner:

Additional Site Information:

--Details--

**Quantity:** 533.00

Address Site:

Description: Weight of Bulk Liquid with High Level PCBs (>1000 ppm) kg

**Quantity:** 13835.00

Address Site:

Description: Weight of Liquid in Transformer with High Level PCBs (>1000 ppm) kg

Quantity: 58.00

Address Site:

**Description:** Number of Transformers with High Level PCBs (>1000 ppm)

Quantity: 1.00

Address Site:

**Description:** Number of Drums of Other Material with High Level PCBs (>1000 ppm)

**Quantity:** 150.00

Address Site:

**Description:** Weight of Drums of Other Material with High Level PCBs (>1000 ppm) kg

DOFASCO INC. Database: Site: **OPCB** 

NO. 13 STORES BURLINGTON ST. HAMILTON ON

Year: 1999 20194A004 Site Number:

Name Owner:

Additional Site Information:

--Details--

Weight of Liquid in Transformer with High Level PCBs (>1000 ppm) kg Description:

Address Site:

Quantity: 176126.00

Quantity: Address Site:

112.00

Description: Number of Transformers with High Level PCBs (>1000 ppm)

Quantity: 19.00

Address Site:

Number of Capacitors with High Level PCBs (>1000 ppm) Description:

Quantity:

Address Site:

Description: Number of Drums of Other Material with High Level PCBs (>1000 ppm)

Quantity: 15000.00

Address Site:

Calculated Weight (Kg) of Drums of Other Material with High Level PCBs (>1000 ppm) kg Description:

3636.00 Quantity:

Address Site:

Description: Weight of Liquid in Transformers with Low Level PCBs (< 1000 ppm) kg

Quantity: 1.00

Address Site:

Description: Number of Transformers with Low Level PCBs (< 1000 ppm) kg

Site: DOFASCO INC. Database: **OPCB** NO. 13 STORES BURLINGTON ST. HAMILTON ON

Order No: 20161213053

Year: 2000 Site Number: 20194A004

Name Owner:

Additional Site Information:

--Details--

Quantity: 176126.00

Address Site:

Description: Weight of Liquid in Transformer with High Level PCBs (>1000 ppm) kg

Quantity: 3636.00

Address Site:

Description: Weight of Liquid in Transformers with Low Level PCBs (< 1000 ppm) kg

112.00 Quantity:

Address Site:

Description: Number of Transformers with High Level PCBs (>1000 ppm)

Quantity: 1.00

Address Site:

Description: Number of Transformers with Low Level PCBs (< 1000 ppm) kg

19.00 Quantity:

Address Site:

Number of Capacitors with High Level PCBs (>1000 ppm) Description:

100.00 Quantity:

Address Site:

Number of Drums of Other Material with High Level PCBs (>1000 ppm) Description:

Quantity:

Address Site:

Description: Calculated Weight (Kg) of Drums of Other Material with High Level PCBs (>1000 ppm) kg

DOFASCO INC ATTN MK MATHEWSON Site: GTE10 BURLINGTON ST E HAMILTON ON Database: **PRT** 

Location ID: 5864 private Type:

Expiry Date:

45460.00 Capacity (L): Licence #: 0001056202

**DOFASCO INC** Site:

GATE 10 BURLINGTON ST E HAMILTON ON

Database: **PRT** 

Location ID: 5912 Type: private Expiry Date: Capacity (L): 44463.00 0001054996 Licence #:

Site: **DOFASCO INC** 

GATE 10 BURLINGTON ST E HAMILTON ON

Database: PRT

5912 Location ID: Type: retail

Expiry Date:

45460

DOFASCO INC ATTN MK MATHEWSON

Capacity (L): 0001055002 Licence #:

> Database: PRT

GTE10 BURLINGTON ST E HAMILTON ON 5864

Location ID: Type:

Expiry Date:

44463

retail

Site:

Capacity (L): Licence #: 0001056213

Site: DOFASCO INC.

NO. 13 STORES DOFASCO'S BAY FRONT PROPER BURLINGTON STREET HAMILTON ON

Database: **REC** 

Order No: 20161213053

Receiver #:: 201-94A004

Facility Type: PCB STORAGE SITE

02,03,04,05 Approval Yrs::

--Details--

243 Waste Code: Waste Description: PCB'S

Hotz Ferrous Inc. Site: Database: SCT ON

Established: Plant Size (ft2): Employment:

--Details--

Ref NO:

Description: Non-Ferrous Metal (except Copper and Aluminum) Rolling, Drawing, Extruding and Alloying

SIC/NAICS Code:

Recyclable Metal Wholesaler-Distributors Description:

190051

SIC/NAICS Code: 418110

DOFASCO INC. Site:

#1 ACID REGENERATION PLANT BURLINGTON ST EAST, HAMILTON HAMILTON ON

Database: SPL

Order No: 20161213053

Contaminant Code:

Contaminant Name: Contaminant Quantity:

Incident Cause:: OTHER CAUSE (N.O.S.)

Incident Dt: 11/8/2000 Incident Reason:: **OTHER** 

Incident Summary:: DOFASCO-3 HR MEDIUM IRON OXIDE DUST FROM #1 ACID REGEN PLANT. SHUT DOWN.

11/8/2000 MOE Reported Dt: Environmental Impact:: **POSSIBLE** Nature of Impact:: Air Pollution Receiving Medium:: AIR

SAC Action Class:

Sector Source Type:

Site Municipality: 16103

Site: Dofasco Inc. Database: **SPL** Burlington St. E, between Kenilworth & Ottawa Sts. Hamilton ON

Ref NO: 6334-64GKQY

Contaminant Code: 41

Contaminant Name: EFFLUENT (NOT OTHERWISE SPECIFIED)

Contaminant Quantity:

Incident Cause:: Discharge Or Bypass To A Watercourse

Incident Dt:

Incident Reason:: Unknown - Reason not determined

Dofasco: Effluent to Storm Sewer, 1 Gal/Min Incident Summary::

MOE Reported Dt: 9/3/2004 Possible Environmental Impact::

Nature of Impact:: Surface Water Pollution

Water Receiving Medium:: SAC Action Class: Spills

Sector Source Type: Other Plant - Iron and Steel (MISA)

Hamilton Site Municipality:

Database: Site: Dofasco Inc. Burlington St. E, between Kenilworth & Ottawa Sts. Hamilton ON

0365-5YST95 Ref NO:

Contaminant Code: 13

Contaminant Name: **DIESEL FUEL** 

Contaminant Quantity:

Pipe Or Hose Leak Incident Cause:: Incident Dt: 5/8/2004 Incident Reason:: **Equipment Failure** 

Incident Summary:: Dofasco-9 L diesel to grnd/sewer.

MOE Reported Dt: 5/8/2004 Environmental Impact:: Possible

Nature of Impact:: Surface Water Pollution Receiving Medium:: Water

SAC Action Class: Spill to Inland Watercourses; Spill to Land

Sector Source Type: Other Motor Vehicle

Site Municipality: Hamilton

<u>Site:</u> Les Transport<UNOFFICIAL> Burlington St E Hamilton ON

Database: SPL

Database: SPL

Order No: 20161213053

**Ref NO:** 3776-7XY3WU

Contaminant Code: 13

Contaminant Name: DIESEL FUEL

Contaminant Quantity: 100 L

Incident Cause:: Other Discharges

Incident Dt:

Incident Reason:: Other - Reason not otherwise defined
Incident Summary:: Les Transport: saddle tank hit by vehicle

MOE Reported Dt:11/19/2009Environmental Impact::ConfirmedNature of Impact::Other Impact(s)

Receiving Medium::

SAC Action Class: Primary Assessment of Spills

**Sector Source Type:** Transport Truck

Site Municipality:

Site: RENTAL COMPANY

BURLINGTON ST., NEAR DOFASCO HAMILTON ON

185548

Contaminant Code: Contaminant Name: Contaminant Quantity:

Ref NO:

Incident Cause:: PIPE/HOSE LEAK
Incident Dt: 8/28/2000

Incident Reason:: EQUIPMENT FAILURE

Incident Summary:: VENETOR CRANE & EQPMT: 90 L HYDRAULIC OIL TO ROAD. CLEANED.

MOE Reported Dt: 8/28/2000
Environmental Impact:: POSSIBLE
Nature of Impact:: Soil contamination

Receiving Medium:: LAND

SAC Action Class:

Sector Source Type:

Site Municipality: 16103

Site: Dofasco Inc. Database: Burlington St. E, between Kenilworth & Ottawa Sts. Hamilton ON SPL

**Ref NO:** 5706-62M357

Contaminant Code: 41

Contaminant Name: FLUSHING LIQUOR

Contaminant Quantity:

Incident Cause::
Incident Dt:

Incident Dt: 7/5/2004 Incident Reason::

Incident Summary:: Dofasco - flushing liquor spill.

MOE Reported Dt: 7/5/2004

Environmental Impact::

Nature of Impact::

Receiving Medium:: Land SAC Action Class:

Sector Source Type:

Site Municipality: Hamilton

Horizon Utilities Corporation Site: Burlington St E Hamilton ON Database: SPL

Order No: 20161213053

Ref NO: 8020-99ENPZ

Contaminant Code: 15

Contaminant Name: TRANSFORMER OIL (N.O.S.)

Contaminant Quantity: 256 L Leak/Break Incident Cause:: Incident Dt: 2013/07/08 **Equipment Failure** Incident Reason::

Incident Summary:: Horizon Utilities: 256 L of non-PCB transformer oil to soil

**MOE** Reported Dt: 2013/07/08 Environmental Impact:: Confirmed

Nature of Impact:: Soil Contamination

Receiving Medium::

SAC Action Class: Land Spills Sector Source Type: Transformer Site Municipality: Hamilton

Site: Database: Burlington Street East; Hamilton; Hamilton ON

Ref NO: 2237-79CLFQ

Contaminant Code:

Contaminant Name: SEWAGE, RAW UNCHLORINATED

Contaminant Quantity: 300 L

Incident Cause:: Other Discharges Incident Dt:

Incident Reason:: Error- Operator error

Incident Summary:: Venetian Meat & Salami-Sewage pumped to ST./C.B.

MOE Reported Dt: 11/27/2007 Confirmed Environmental Impact:: Nature of Impact:: Soil Contamination

Land Receiving Medium::

SAC Action Class:

Sector Source Type: Other

Hamilton; Hamilton Site Municipality:

Site: City of Hamilton Database: Burlington St. E, between Kenilworth & Ottawa Sts. Hamilton ON

8366-63WQEY Ref NO:

Contaminant Code: Contaminant Name: Contaminant Quantity: Incident Cause::

8/16/2004 Incident Dt:

Incident Reason::

Dofasco, uknwn substance to bayfront slip Incident Summary::

8/16/2004 MOE Reported Dt: Environmental Impact:: Possible

Nature of Impact:: Surface Water Pollution

Receiving Medium:: Water

SAC Action Class:

Other Plant - Metal Casting (MISA) Sector Source Type:

Site Municipality: Hamilton

Site: Database: SPL Burlington St. E, between Kenilworth & Ottawa Sts. Hamilton ON

Ref NO: 4377-658RTN

Contaminant Code:

FLUSHING LIQUOR Contaminant Name:

**Contaminant Quantity:** 

Incident Cause:: Unknown Incident Dt: 9/27/2004

 Incident Reason::
 Unknown - Reason not determined

 Incident Summary::
 Dofasco: 400 gal flushing liquor to ground

MOE Reported Dt:9/27/2004Environmental Impact::Not AnticipatedNature of Impact::Soil Contamination

Receiving Medium:: Land

SAC Action Class:

Sector Source Type: Other Plant - Iron and Steel (MISA)

189100

Site Municipality: Hamilton

Site: DOFASCO INC.

BURLINGTON BAY BURLINGTON STREET EAST HAMILTON PLANT-#1 DOCK SOUTH END HAMILTON ON

Database: SPL

Database: SPL

Order No: 20161213053

Ref NO:

Contaminant Code: Contaminant Name: Contaminant Quantity:

Incident Cause::UNKNOWNIncident Dt:10/24/2000Incident Reason::UNKNOWN

Incident Summary:: DOFASCO INC:OIL SPILL TO HAMILTON HARBOUR, QUANTITY UNKNOWN, CLEANING UP

MOE Reported Dt: 10/24/2000
Environmental Impact:: POSSIBLE

Nature of Impact:: Water course or lake

Receiving Medium:: WATER

SAC Action Class:

Sector Source Type:

Site Municipality: 16103

Site: Dofasco Inc.

Burlington St. E, between Kenilworth & Ottawa Sts. Hamilton ON

**Ref NO:** 2458-62QJZU

Contaminant Code: 41

Contaminant Name: SCRUBBER WATER (N.O.S.)

Contaminant Quantity:

Incident Cause:: Unknown Incident Dt: 7/9/2004

Incident Reason::

Incident Summary:: Dofasco - process water to Hamilton Harbour.

MOE Reported Dt: 7/9/2004
Environmental Impact:: Possible

Nature of Impact:: Surface Water Pollution

Receiving Medium:: Water

SAC Action Class:

Sector Source Type: Other Plant - Iron and Steel (MISA)

Site Municipality: Hamilton

Site: DOFASCO INC.
BURLINGTON ST. TRANSPORT TRUCK (CARGO) HAMILTON CITY ON
Database: SPL

**Ref NO:** 125379

Contaminant Code: Contaminant Name: Contaminant Quantity:

Incident Cause:: OTHER CONTAINER LEAK

Incident Dt: 4/22/1996
Incident Reason:: UNKNOWN

Incident Summary:: DOFASCO - TRUCK LOAD OF AMMONIA SULPHATE SPILLED TO ROADWAY FROM TRANSPORT

MOE Reported Dt: 4/22/1996
Environmental Impact:: POSSIBLE
Nature of Impact:: Soil contamination

Receiving Medium:: LAND

SAC Action Class:

Sector Source Type:

Site Municipality: 16101

Site: Laidlaw Carriers Tank GP Inc.

Burlington Street on ramp to QEW Toronto Bound Hamilton ON

Database: **SPL** 

Ref NO: 8173-6YECEK

Contaminant Code: 13

Contaminant Name: **DIESEL FUEL** 

Contaminant Quantity: 600 L

Incident Cause:: Other Transport Accident

Incident Dt:

Incident Reason:: Weather Incident Summary:: MVA: 600 L diesel MOE Reported Dt: 2/14/2007 Environmental Impact:: Confirmed

Nature of Impact:: Other Impact(s); Soil Contamination; Vegetation Damage

Receiving Medium:: Land

SAC Action Class:

Sector Source Type: Tank Truck Hamilton Site Municipality:

Site: Canada Cartage Systems Limited

Burlington Street @ Sherman Hamilton ON

Ref NO: 6385-756QYQ

Contaminant Code: 13

DIESEL FUEL Contaminant Name:

Contaminant Quantity: 200 L

Incident Cause:: Other Transport Accident

Incident Dt:

Site:

Incident Reason:: Other - Reason not otherwise defined Incident Summary:: Canada Cartage - 50 L diesel to road and c/b

MOE Reported Dt: 7/16/2007 Not Anticipated Environmental Impact:: Nature of Impact:: Surface Water Pollution

Receiving Medium:: Water

SAC Action Class:

**Transport Truck** Sector Source Type: Site Municipality: Hamilton

Dry ditch on edge of Toronto-bound QEW offramp to Burlington Street<UNOFFICIAL> Hamilton ON

Ref NO: Contaminant Code:

Contaminant Name: FUEL (N.O.S.)

Contaminant Quantity:

Incident Cause:: Other Transport Accident

9/27/2005 Incident Dt:

Incident Reason:: Equipment/Vehicles

Ryder Truck, 3-4L fuel to dry ditch off QEW Incident Summary::

4251-6GMNBE

9/27/2005 MOE Reported Dt: Environmental Impact:: Not Anticipated Soil Contamination Nature of Impact::

Receiving Medium:: Land

SAC Action Class: Spills to Land Sector Source Type: Other Motor Vehicle

Site Municipality: Hamilton

erisinfo.com | Environmental Risk Information Services

Database: **SPL** 

SPL

Order No: 20161213053

Database:

Site: Database: SPL

Along Burlington Street and into Woodward Treatment Plant Hamilton ON

Ref NO: 7122-72H652

Contaminant Code: 24

Contaminant Name: SOLVENT (N.O.S.) Contaminant Quantity: unknown unknown Incident Cause:: Other Discharges

Incident Dt:

Unknown - Reason not determined Incident Reason:: Incident Summary:: Ukn solvent to sanitary & Woodward STP

**MOE** Reported Dt: 4/21/2007 Possible Environmental Impact::

Nature of Impact:: Other Impact(s); Surface Water Pollution

Receiving Medium:: Water

SAC Action Class:

Sector Source Type: Unknown Site Municipality: Hamilton

Site: Stelco Inc. Database: Burlington St. HAMILTON STEEL - STELCO<UNOFFICIAL> Hamilton ON

1386-6S6C9P Ref NO: Contaminant Code: 15 Contaminant Name: **TALLOW** 

Contaminant Quantity: 3637 L

Incident Cause:: Other Discharges Incident Dt: 7/29/2006

Incident Reason:: Spill

Incident Summary:: Hamilton Steel - Stelco: spill 3637L tallow sol on grnd.

MOE Reported Dt: 7/29/2006 Environmental Impact:: Possible

Nature of Impact:: Soil Contamination

Receiving Medium:: Land

SAC Action Class:

Sector Source Type: Other Plant - Iron and Steel (MISA)

Hamilton Site Municipality:

Acon Construction<UNOFFICIAL> Site: Database:

West of Burlington Street, Hamilton RED HILL CREEK<UNOFFICIAL> Hamilton ON

Contaminant Code: 15

OIL (PETROLEUM BASED, NOT SPECIFIED) Contaminant Name:

3086-6SRKGJ

Contaminant Quantity: Not specified

Incident Cause:: Discharge Or Bypass To A Watercourse

Incident Dt: 8/17/2006

Incident Reason::

Ref NO:

Red Hill Creek: oily substance discharged to creek Incident Summary::

8/17/2006 MOE Reported Dt: Environmental Impact:: Possible

Nature of Impact:: Surface Water Pollution

Receiving Medium:: Water

SAC Action Class:

Sector Source Type: Sewer Site Municipality: Hamilton

Site: **PHILIP ENTERPRISES** Database: BURLINGTON STREET JUST WEST OF PARKDALE HAMILTON WASTE DISPOSAL SITE. HAMILTON CITY ON

Ref NO: 35386

Contaminant Code: Contaminant Name: Contaminant Quantity:

397

Order No: 20161213053 erisinfo.com | Environmental Risk Information Services

Incident Cause:: OTHER TRANSPORTATION ACCIDENT

Incident Dt: 5/28/1990

**EQUIPMENT FAILURE** Incident Reason::

PHILIP ENTERPRISES- 1 TONNE FOUNDRY SAND TO ROADWAY AFTER GATE OPENS Incident Summary::

**MOE** Reported Dt: 5/28/1990

Environmental Impact::

Nature of Impact::

Receiving Medium:: LAND

SAC Action Class: Sector Source Type:

16101 Site Municipality:

Site: PARKING LOT AT SOUTH WEST CORNER OF BURLINGTON ST/SHERMAN AVE. HAMILTON CITY ON Database: SPL

Order No: 20161213053

Ref NO: 101090

Contaminant Code: Contaminant Name: Contaminant Quantity:

OTHER CAUSE (N.O.S.) Incident Cause::

Incident Dt: 6/12/1994

Incident Reason:: INTENTIONAL/PLANNED

Incident Summary:: 3 DRUMS DUMPED ON PRIVATEPROERTY, OILY/SLUDGE MAT'LTO PAVEMENT & CATCH BASIN

MOE Reported Dt: 6/12/1994

Environmental Impact:: **NOT ANTICIPATED** 

Nature of Impact::

Receiving Medium:: LAND / WATER

SAC Action Class:

Sector Source Type:

Site Municipality: 16101

Site: NORJOHN CONTRACTING LTD. Database: SPL ON BURLINGTON ST. NEAR MONTANK HAMILTON CITY ON

Ref NO: 167031

Contaminant Code: Contaminant Name: Contaminant Quantity:

Incident Cause:: CONTAINER OVERFLOW

Incident Dt: 4/26/1999 Incident Reason:: **OTHER** 

NORJOHN CONTRACTING LTD. - 25 L OF ASHALT CEMENT TO ROAD. Incident Summary::

4/26/1999 MOE Reported Dt:

Environmental Impact:: NOT ANTICIPATED

Nature of Impact::

Receiving Medium:: LAND

SAC Action Class: Sector Source Type:

Site Municipality: 16101

Dofasco Inc. Database: Site: **Burlington St Hamilton ON** SPL

2126-6GRG85 Ref NO:

Contaminant Code:

Contaminant Name: HYDROCHLORIC ACID (MURIATIC ACID)

**Contaminant Quantity:** 

Incident Cause:: Pipe Or Hose Leak

Incident Dt: 10/1/2005

Incident Reason:: Unknown - Reason not determined

Incident Summary:: Dofasco #6 Pickle Line: 273L HCl to gravel grnd, clng.

MOE Reported Dt: 10/1/2005 Environmental Impact:: Confirmed

Nature of Impact:: Soil Contamination Receiving Medium:: Land SAC Action Class: Spills to Land

Sector Source Type: Other Plant - Metal Mining and Refining (MISA)

Site Municipality: Hamilton

Site: CANADIAN NATIONAL RAILWAY

**BURLINGTON ST. TRAIN HAMILTON CITY ON** 

Database: SPL

Order No: 20161213053

**Ref NO:** 94532

Contaminant Code: Contaminant Name: Contaminant Quantity:

Incident Cause::UNKNOWNIncident Dt:12/16/1993Incident Reason::UNKNOWN

Incident Summary:: CANADIAN NATIONAL RAILW.-135L DIESEL FUEL ALONG 100M FROM TRAIN FUEL TANK

MOE Reported Dt:12/16/1993Environmental Impact::POSSIBLENature of Impact::Soil contamination

Receiving Medium:: LAND

SAC Action Class:

Sector Source Type:

Site Municipality: 16101

Site: DOFASCO INC. Database: BURLINGTON ST AT DOFASCO'S GATE # 10. TANK TRUCK (CARGO) HAMILTON CITY ON SPL

**Ref NO:** 235066

Contaminant Code: Contaminant Name: Contaminant Quantity:

Incident Cause:: CONTAINER OVERFLOW

Incident Dt: 8/7/2002
Incident Reason:: ERROR

Incident Summary:: DOFASCO-3 L TAR ALONG RD FROM OVERFILLED TRUCK, CONTAINED & CLEANED UP

MOE Reported Dt: 8/7/2002

Environmental Impact:: NOT ANTICIPATED

Nature of Impact::

Receiving Medium:: LAND

SAC Action Class: Sector Source Type:

Site Municipality: 16103

Site: Amcan Castings Limited Database:
Brant Street Hamilton ON SPL

**Ref NO:** 2312-64EM8K

Contaminant Code: 15

Contaminant Name: HYDRAULIC OIL

Contaminant Quantity: 18 L

Incident Cause:: Pipe Or Hose Leak

Incident Dt: 9/1/2004

Incident Reason:: Equipment Failure

Incident Summary:: Amcan Castings: 18 L of Hyd. Oil to Road

MOE Reported Dt:9/1/2004Environmental Impact::PossibleNature of Impact::Other Impact(s)

Receiving Medium:: Land SAC Action Class: Spill to Land

Sector Source Type: Other Plant - Metal Casting (MISA)

Site Municipality: Hamilton

<u>Site:</u> HAMILTON-WENTWORTH, R.M. OF

HAMILTON HARBOUR, BIRCH ST. SANITARY SEWER HAMILTON CITY ON

**Ref NO:** 162296

Contaminant Code: Contaminant Name: Contaminant Quantity:

Incident Cause:: WASTEWATER DISCHARGE TO WATERCOURSE

Incident Dt: 11/23/1998

Incident Reason:: OVERSTRESS/OVERPRESSURE

Incident Summary:: HAMILTON WENTWORTH REGION RAW SEWAGE TO HAMILTON HARBOUR. BLOCKED SEWER.

Database: SPL

Order No: 20161213053

MOE Reported Dt: 11/23/1998
Environmental Impact:: POSSIBLE

Nature of Impact:: Water course or lake

Receiving Medium:: WATER

SAC Action Class:

Sector Source Type:

Site Municipality: 16101

Site: UNKNOWN Database: BIRCH STREET STORM OUTFALL HAMILTON CITY ON SPL

**Ref NO:** 132363

Contaminant Code: Contaminant Name: Contaminant Quantity:

Incident Cause::UNKNOWNIncident Dt:9/25/1996Incident Reason::UNKNOWN

Incident Summary:: UNKNOWN: FUEL OIL ODOURS IN STORMSEWER & HOMES: OIL NOTED AT S.S. OUTFALL

MOE Reported Dt: 9/26/1996
Environmental Impact:: 9/26/1996

Nature of Impact:: Water course or lake Receiving Medium:: WATER / AIR

SAC Action Class:

Sector Source Type:

Site Municipality: 16101

Site: Dofasco Inc. Database: Burlington St. E, between Kenilworth & Ottawa Sts. Hamilton ON SPL

**Ref NO:** 0838-648JWU

Contaminant Code: 32
Contaminant Name: LIME DUST
Contaminant Quantity: 10 min (duration)

Incident Cause:: Discharge or Emission to Air

Incident Dt: 8/26/2004

Incident Reason:: Equipment Failure - Malfunction of system components

Incident Summary:: Dofasco: Lime Dust to Atm, 10 Mins.

MOE Reported Dt: 8/26/2004
Environmental Impact:: Possible
Nature of Impact:: Air Pollution
Receiving Medium:: Air

SAC Action Class: Spill to Air

Sector Source Type: Other Plant - Iron and Steel (MISA)

Site Municipality: Hamilton

Site:

Burlington St East Ramp Hamilton ON

Database:
SPL

**Ref NO:** 4853-9EPF2T

Contaminant Code: 13

Contaminant Name: DIESEL FUEL

Contaminant Quantity: 100 L

Incident Cause:: Collision/Accident Incident Dt: 2013/12/24 Incident Reason:: Weather Conditions

MVA QEW on ramp at Red Hill Valley Pkwy, dsl 100L Incident Summary::

**MOE** Reported Dt: Environmental Impact:: Confirmed Nature of Impact:: Other Impact(s)

Receiving Medium::

SAC Action Class: Highway Spills (usually highway accidents)

Sector Source Type: Truck - Only Saddle Tanks

Site Municipality: Hamilton

Site: Burlington St East Ramp Hamilton ON NA

Ref NO: 8348-A4VVYB

Contaminant Code:

**DIESEL FUEL** Contaminant Name:

Contaminant Quantity: 300 L

Incident Cause::

Incident Dt: 12/4/2015 Incident Reason:: Unknown / N/A

MVA, up to 300 L dsl to road/ditch/drain Incident Summary::

MOE Reported Dt: 12/4/2015

Environmental Impact:: Nature of Impact:: Receiving Medium::

Highway Spills (usually highway accidents) SAC Action Class:

Sector Source Type: Unknown / N/A Site Municipality: Hamilton

Slater Steels - Hamilton Specialty Bar Site:

SLATER STEELS<UNOFFICIAL> Hamilton ON

Ref NO: 4605-5LMT9V

Contaminant Code:

SEWAGE, RAW UNCHLORINATED Contaminant Name:

Contaminant Quantity:

Incident Cause::

Incident Dt: 4/15/2003

Incident Reason::

Slater Steels - sanitary sewer leak. Incident Summary::

4/15/2003 MOE Reported Dt:

Environmental Impact::

Nature of Impact::

Receiving Medium:: Land & Water

SAC Action Class: Sector Source Type:

Site Municipality: Hamilton

City of Hamilton Site:

Hamilton Harbor @ the foot of Wentworth Street<UNOFFICIAL> Hamilton ON

6156-6G2KVW Ref NO:

Contaminant Code:

Contaminant Name: **SEWAGE Contaminant Quantity:** 90

Incident Cause:: Discharge Or Bypass To A Watercourse

Incident Dt: 9/8/2005

Incident Reason:: **Equipment Failure** 

Incident Summary:: Ongoing Sewage Spill to Hamilton Harbor

MOE Reported Dt: 9/8/2005 Environmental Impact:: Not Anticipated

Nature of Impact:: Surface Water Pollution

erisinfo.com | Environmental Risk Information Services

Database: SPL

Database:

SPL

Order No: 20161213053

Database: SPL

Receiving Medium:: Water

SAC Action Class: Sewage Bypasses / Overflows

Sector Source Type: Sewer Site Municipality: Hamilton

Site: PHILIP ENVIRONMENTAL INC.

MOTOR VEHICLE (OPERATING FLUID) HAMILTON CITY ON

Database: SPL

Order No: 20161213053

**Ref NO:** 79819

Contaminant Code: Contaminant Name: Contaminant Quantity:

Incident Cause::PIPE/HOSE LEAKIncident Dt:12/11/1992

Incident Reason:: EQUIPMENT FAILURE

Incident Summary:: PHILIP ENVIRONMENTAL SERVICES - DIESEL FUEL SPILL TO LAND AND WATER.

MOE Reported Dt: 12/11/1992 Environmental Impact:: POSSIBLE

Nature of Impact:: Water course or lake Receiving Medium:: LAND / WATER

SAC Action Class:

Sector Source Type:

Site Municipality: 16101

<u>Site:</u> PHILIP ENTERPRISES Database: SPL
HAMILTON WASTE DISPOSAL SITE. HAMILTON CITY ON SPL

Ref NO: 11242

Contaminant Code: Contaminant Name: Contaminant Quantity:

Incident Cause:: VALVE/FITTING LEAK OR FAILURE

Incident Dt: 11/4/1988
Incident Reason:: ERROR

Incident Summary:: PHILIPS TANKER TRUCK 7500 LITRES SPENT PICKLE LIQUOR TO GROUND/SEWER

**MOE Reported Dt:** 11/4/1988

Environmental Impact::

Nature of Impact::

Receiving Medium:: LAND / WATER

SAC Action Class:

Sector Source Type:

Site Municipality: 16101

Site: PHILIP ENTERPRISES Database: TRANSPORT TRUCK (CARGO) HAMILTON CITY ON SPL

**Ref NO:** 74892

Contaminant Code: Contaminant Name: Contaminant Quantity:

Incident Cause:: OTHER CAUSE (N.O.S.)

*Incident Dt:* 8/18/1992

Incident Reason:: FIRE/EXPLOSION

Incident Summary:: PHILIP ENTERPRISES - SMOKE TO AIR FOR 25 MIN. DUE TO FIRE.

MOE Reported Dt: 8/18/1992
Environmental Impact:: CONFIRMED
Nature of Impact:: Soil contamination

Receiving Medium:: LAND

SAC Action Class:

Sector Source Type:

Site Municipality: 16101

<u>Site:</u> PHILIP ENVIRONMENTAL INC.

MOTOR VEHICLE (OPERATING FLUID) HAMILTON CITY ON

**Ref NO:** 66274

Contaminant Code: Contaminant Name: Contaminant Quantity:

Incident Cause:: PIPE/HOSE LEAK

Incident Dt: 1/21/1992

Incident Reason:: OVERSTRESS/OVERPRESSURE

Incident Summary:: PHILIP ENVIRONMENTAL: 25 L HYDRAULIC OIL TO GROUND FROM VEHICLE

**MOE Reported Dt:** 1/21/1992

Environmental Impact:: NOT ANTICIPATED

Nature of Impact::

Receiving Medium:: LAND

SAC Action Class:

Sector Source Type:

Site Municipality: 16101

Site: PHILIP ENTERPRISES

HAMILTON WASTE DISPOSAL SITE. HAMILTON CITY ON

Database: SPL

Database: SPL

**Ref NO:** 53954

Contaminant Code: Contaminant Name: Contaminant Quantity:

Incident Cause:: OTHER CONTAINER LEAK

Incident Dt: 7/12/1991
Incident Reason:: ERROR

Incident Summary:: PHILLIP ENVIRONMENTAL-15 LITRES FREON TO ASPHALT PARKING LOT, CONTAINED

**MOE Reported Dt:** 7/12/1991

Environmental Impact:: NOT ANTICIPATED

Nature of Impact::

Receiving Medium:: LAND

SAC Action Class: Sector Source Type:

Site Municipality: 16101

Site: PHILIP ENTERPRISES

HAMILTON WASTE DISPOSAL SITE. HAMILTON CITY ON

Database:

**Ref NO:** 56722

Contaminant Code: Contaminant Name: Contaminant Quantity:

Incident Cause:: PIPE/HOSE LEAK

Incident Dt: 9/5/1991

Incident Reason:: OVERSTRESS/OVERPRESSURE

Incident Summary:: PHILIP ENTERPRISES - 14 L OF HYDRAULIC OIL TO GROUND AT TRANSFER STA.

**MOE Reported Dt:** 9/5/1991

Environmental Impact:: NOT ANTICIPATED

Nature of Impact::

Receiving Medium:: LAND

SAC Action Class:

Sector Source Type:

Site Municipality: 16101

Site: City of Hamilton; Hamilton Street Railway Company

Hamilton ON

Ref NO: 3017-8YPMAN

Contaminant Code: 13

Contaminant Name: DIESEL FUEL

Contaminant Quantity: 200 L

Database: SPL

Order No: 20161213053

Incident Cause::OtherIncident Dt:02-OCT-12Incident Reason::Equipment Failure

Incident Summary:: 200L Diesel Spill From Bus to road

MOE Reported Dt: 02-OCT-12

Environmental Impact::

Nature of Impact:: Other Impact(s)

Receiving Medium::

Ref NO:

SAC Action Class:Land SpillsSector Source Type:Motor VehicleSite Municipality:Hamilton

Site: Hamilton Street Railway Company

Hamilton ON

5604-8LF7DJ

Contaminant Code: Contaminant Name:

COOLANT N.O.S.

Contaminant Quantity: 10 L

Incident Cause:: Other Discharges

Incident Dt: 9/5/2011

Incident Reason:: Equipment Failure - Malfunction of system components

Incident Summary:: HSRC-10 L Coolant to rd & C.B.

MOE Reported Dt: 9/6/2011
Environmental Impact:: Confirmed

Nature of Impact:: Soil Contamination

Receiving Medium::

SAC Action Class: Watercourse Spills
Sector Source Type: Motor Vehicle
Site Municipality: Hamilton

Site: PSC Industrial Services Canada Inc.

Hamilton ON

Database: WDS

Order No: 20161213053

Database: SPL

 Certificate No.:
 A130404

 Issue Date:
 6/30/2005

 Status:
 Approved

Application Status:

Concession:

Lot:

Region/County: Proponent: Address: City:

Facility Type:
District Office:

Municipalities Served:

Total Area (ha): Landfill Capacity (m³):

Landfill Monitoring:
Landfill Control Type:

Est. Closure Date:

Transfer Area (ha):

Transfer Capacity (m³):

Transfer Sites Certificate No.:

Incinerator Area (ha): Incinerator Capacity (t):

Processing Area (m³): Processing Capacity (m³/d): Processing Volume (m³):

Processing Feed (m³):

Mobile Units:

Mobile Description: Mobile Capacity:

Mobile Unit Certificate No.:

Waste Type:

Waste Type Other:

Waste Class:

Other Approvals/Permits: Approval Description: Waste Description: Site Closing Description:

PDF URL: Record Type: Project Type:

Site: Newalta Industrial Services Inc. Hamilton ON

Database:

Database:

Order No: 20161213053

Certificate No.: A181008 10/9/2007 Issue Date: Approved Status:

**Application Status:** 

Concession:

Lot:

Region/County: Proponent: Address: City:

Facility Type: District Office:

Municipalities Served:

Total Area (ha):

Landfill Capacity (m³): Landfill Monitoring: Landfill Control Type: Est. Closure Date: Transfer Area (ha): Transfer Capacity (m3):

Transfer Sites Certificate No.:

Incinerator Area (ha): Incinerator Capacity (t): Processing Area (m3): Processing Capacity (m³/d): Processing Volume (m³): Processing Feed (m³): Mobile Units:

Mobile Description:

Mobile Capacity:

Mobile Unit Certificate No.:

Waste Type: Waste Type Other: Waste Class:

Other Approvals/Permits: Approval Description: Waste Description: Site Closing Description:

PDF URL: Record Type:

Project Type:

Site: **Newalta Corporation** 

former City of Stoney Creek Hamilton ON

Certificate No.: A130404 Issue Date: 19-JUL-13 Status: Approved

Application Status:

Concession:

Lot:

Region/County: Hamilton

Proponent:

Address:

City:

Facility Type: District Office:

Municipalities Served:

Total Area (ha):

Landfill Capacity (m³):

Landfill Monitoring:

Landfill Control Type:

Est. Closure Date:

Transfer Area (ha):

Transfer Capacity (m³):

Transfer Sites Certificate No.:

Incinerator Area (ha):

Incinerator Capacity (t):

Processing Area (m3):

Processing Capacity (m³/d):

Processing Volume (m³):

Processing Feed (m³):

Mobile Units:

Mobile Description:

Mobile Capacity:

Mobile Unit Certificate No.:

Waste Type:

Waste Type Other:

Waste Class:

Other Approvals/Permits:

Approval Description:

Waste Description:

Site Closing Description:

PDF URL: Record Type:

Project Type:

Database: Site: **WWIS HAMILTON ON** 

6814368 Well ID:

Construction Date:: Primary Water Use::

Sec. Water Use::

Final Well Status:: **Observation Wells** 

Specific Capacity::

HAMILTON CITY Municipality: County: WENTWORTH

**Bore Hole Information** 

Bore Hole ID: 11327577

DP2BR:

Code OB:

Code OB Description: Overburden

Open Hole:

11-DEC-05 Date Completed:

Remarks: Zone: East 83: North 83: **UTMRC:** 

**UTMRC** Description:

Location Method: na

Org CS: Elevation: Elevrc:

Elevrc Description: Location Source Date: Source Revision Comment: Lot:

Concession:

Concession Name: Easting NAD83:: Northing NAD83::

Order No: 20161213053

Zone::

UTM Reliability::

Improvement Location Source: Improvement Location Method:

Supplier Comment: Spatial Status:

<del>--</del>

Overburden and Bedrock Materials Interval

Formation ID: 933036418
Layer: 1
General Color: GREY
Most Common Material: GRAVEL
Other Materials: SAND
Other Materials:

Formation Top Depth: 0
Formation End Depth: .3
Formation End Depth UOM: m

**Formation ID:** 933036419

Layer: 2
General Color: BLACK
Most Common Material: SAND

Other Materials:

Other Materials:

Formation Top Depth: .3
Formation End Depth: 1.2
Formation End Depth UOM: m

**Formation ID:** 933036420

Layer:3General Color:GREYMost Common Material:SILTOther Materials:SANDOther Materials:SOFTFormation Top Depth:1.2Formation End Depth:7.6Formation End Depth UOM:m

**Formation ID:** 933036421

Layer: 4
General Color: GREY
Most Common Material: CLAY
Other Materials: SILTY
Other Materials: SAND
Formation Top Depth: 7.6
Formation End Depth UOM: m

-- --

**Formation ID:** 933036422

Layer: 5

General Color:

Most Common Material:SANDOther Materials:GRAVEL

Other Materials: WATER-BEARING

Formation Top Depth: 28
Formation End Depth: 29
Formation End Depth UOM: m
-- -- -Annular Space/Abandonment

Sealing Record

-

**Plug ID:** 933280248

 Layer:
 1

 Plug From:
 0

 Plug To:
 .3

 Plug Depth UOM:
 m

**Plug ID:** 933280249

Layer: 2

Order No: 20161213053

Plug From: .3 Plug To: 24.4 Plug Depth UOM: m Method of Construction & Well Use **Method Construction ID:** 966814368 **Method Construction Code:** Boring **Method Construction:** Other Method Construction: Pipe Information Pipe ID: 11342432 Casing Number: Comment: Alt Name: Construction Record - Casing Casing ID: 930872461 Layer: PLASTIC Open Hole or Material: Depth From: Depth To: 27.4 Casing Diameter: 5 Casing Diameter UOM: cm Casing Depth UOM: m Construction Record - Screen 933415336 Screen ID: Layer: 1 Slot: 10 Screen Top Depth: 27.4 Screen End Depth: 29 Screen Material: Screen Depth UOM: m Screen Diameter UOM: cm Screen Diameter: 6.4 Water Details 934067032 Water ID: Layer: Kind Code: **FRESH** Kind: Water Found Depth: 28 Water Found Depth UOM: m Hole Diameter Hole ID: 11548640 Diameter: 21 0 Depth From: Depth To: 29 Hole Depth UOM: m Hole Diameter UOM: cm

Order No: 20161213053

# Appendix: Database Descriptions

Environmental Risk Information Services (ERIS) can search the following databases. The extent of historical information varies with each database and current information is determined by what is publicly available to ERIS at the time of update. **Note:** Databases denoted with " \* " indicates that the database will no longer be updated. See the individual database description for more information.

### Abandoned Aggregate Inventory:

Provincial

**AAGR** 

The MAAP Program maintains a database of abandoned pits and quarries. Please note that the database is only referenced by lot and concession and city/town location. The database provides information regarding the location, type, size, land use, status and general comments.\*

Government Publication Date: Sept 2002\*

Aggregate Inventory:

Provincial AGR

The Ontario Ministry of Natural Resources maintains a database of all active pits and quarries. The database provides information regarding the registered owner/operator, location name, operation type, approval type, and maximum annual tonnage.

Government Publication Date: Up to Sep 2016

### **Abandoned Mine Information System:**

Provincial

AMIS

The Abandoned Mines Information System contains data on known abandoned and inactive mines located on both Crown and privately held lands. The information was provided by the Ministry of Northern Development and Mines (MNDM), with the following disclaimer: "the database provided has been compiled from various sources, and the Ministry of Northern Development and Mines makes no representation and takes no responsibility that such information is accurate, current or complete". Reported information includes official mine name, status, background information, mine start/end date, primary commodity, mine features, hazards and remediation.

Government Publication Date: Oct 31, 2014

### Anderson's Waste Disposal Sites:

Private

ANDR

The information provided in this database was collected by examining various historical documents which aimed to characterize the likely position of former waste disposal sites from 1860 to present. The research initiative behind the creation of this database was to identify those sites that are missing from the Ontario MOE Waste Disposal Site Inventory, as well as to provide revisions and corrections to the positions and descriptions of sites currently listed in the MOE inventory. In addition to historic waste disposal facilities, the database also identifies certain auto wreckers and scrap yards that have been extrapolated from documentary sources. Please note that the data is not warranted to be complete, exhaustive or authoritative. The information was collected for research purposes only.

Government Publication Date: 1860s-Present

### **Automobile Wrecking & Supplies:**

Private

AUWR

Order No: 20161213053

This database provides an inventory of known locations that are involved in the scrap metal, automobile wrecking/recycling, and automobile parts & supplies industry. Information is provided on the company name, location and business type.

Government Publication Date: Oct 31, 2016

Borehole: Provincial BORE

A borehole is the generalized term for any narrow shaft drilled in the ground, either vertically or horizontally. The information here includes geotechnical investigations or environmental site assessments, mineral exploration, or as a pilot hole for installing piers or underground utilities. Information is from many sources such as the Ministry of Transportation (MTO) boreholes from engineering reports and projects from the 1950 to 1990's in Southern Ontario. Boreholes from the Ontario Geological Survey (OGS) including The Urban Geology Analysis Information System (UGAIS) and the York Peel Durham Toronto (YPDT) database of the Conservation Authority Moraine Coalition. This database will include fields such as location, stratigraphy, depth, elevation, year drilled, etc. For all water well data or oil and gas well data for Ontario please refer to WWIS and OOGW.

Government Publication Date: 1875-Jul 2014

Certificates of Approval: Provincial CA

This database contains the following types of approvals: Air & Noise, Industrial Sewage, Municipal & Private Sewage, Waste Management Systems and Renewable Energy Approvals. The MOE in Ontario states that any facility that releases emissions to the atmosphere, discharges contaminants to ground or surface water, provides potable water supplies, or stores, transports or disposes of waste, must have a Certificate of Approval before it can operate lawfully. Fields include approval number, business name, address, approval date, approval type and status. This database will no longer be updated, as CofA's have been replaced by either Environmental Activity and Sector Registry (EASR) or Environmental Compliance Approval (ECA). Please refer to those individual databases for any information after Oct.31, 2011.

Government Publication Date: 1985-Oct 30, 2011\*

Commercial Fuel Oil Tanks:

Provincial CFOT

Since May 2002, Ontario developed a new act where it became mandatory for fuel oil tanks to be registered with Technical Standards & Safety Authority (TSSA). This data would include all commercial underground fuel oil tanks in Ontario with fields such as location, registration number, tank material, age of tank and tank size.

Government Publication Date: Oct 31, 2016

<u>Chemical Register:</u> Private CHEM

This database includes information from both a one time study conducted in 1992 and private source and is a listing of facilities that manufacture or distribute chemicals. The production of these chemical substances may involve one or more chemical reactions and/or chemical separation processes (i.e. fractionation, solvent extraction, crystallization, etc.).

Government Publication Date: Oct 31, 2016

### Compressed Natural Gas Stations:

Private

CNG

Canada has a network of public access compressed natural gas (CNG) refuelling stations. These stations dispense natural gas in compressed form at 3,000 pounds per square inch (psi), the pressure which is allowed within the current Canadian codes and standards. The majority of natural gas refuelling is located at existing retail gasoline that have a separate refuelling island for natural gas. This list of stations is made available by the Canadian Natural Gas Vehicle Alliance.

Government Publication Date: Dec 31, 2012

#### Inventory of Coal Gasification Plants and Coal Tar Sites:

Provincial

COAL

This inventory includes both the "Inventory of Coal Gasification Plant Waste Sites in Ontario-April 1987" and the Inventory of Industrial Sites Producing or Using Coal Tar and Related Tars in Ontario-November 1988) collected by the MOE. It identifies industrial sites that produced and continue to produce or use coal tar and other related tars. Detailed information is available and includes: facility type, size, land use, information on adjoining properties, soil condition, site operators/occupants, site description, potential environmental impacts and historic maps available. This was a one-time inventory.\*

Government Publication Date: Apr 1987 and Nov 1988\*

#### **Compliance and Convictions:**

Provincial

CONV

This database summarizes the fines and convictions handed down by the Ontario courts beginning in 1989. Companies and individuals named here have been found guilty of environmental offenses in Ontario courts of law.

Government Publication Date: Nov 30, 2016

#### **Certificates of Property Use:**

Provincial

CPU

This is a subset taken from Ontario's Environmental Registry (EBR) database. It will include all CPU's on the registry such as (EPA s. 168.6) - Certificate of Property Use.

Government Publication Date: Nov 30, 2016

**Drill Hole Database:** 

Provincial

DRL

The Ontario Drill Hole Database contains information on more than 113,000 percussion, overburden, sonic and diamond drill holes from assessment files on record with the department of Mines and Minerals. Please note that limited data is available for southern Ontario, as it was the last area to be completed. The database was created when surveys submitted to the Ministry were converted in the Assessment File Research Image Database (AFRI) project. However, the degree of accuracy (coordinates) as to the exact location of drill holes is dependent upon the source document submitted to the MNDM. Levels of accuracy used to locate holes are: centering on the mining claim; a sketch of the mining claim; a 1:50,000 map; a detailed company map; or from submitted a "Report of Work".

Government Publication Date: Aug 31, 2015

### Environmental Activity and Sector Registry:

Provincial

EASR

On October 31, 2011, a smarter, faster environmental approvals system came into effect in Ontario. The EASR allows businesses to register certain activities with the ministry, rather than apply for an approval. The registry is available for common systems and processes, to which preset rules of operation can be applied. The EASR is currently available for: heating systems, standby power systems and automotive refinishing. Businesses whose activities aren't subject to the EASR may apply for an ECA (Environmental Compliance Approval), Please see our ECA database.

Government Publication Date: Nov 30, 2016

Environmental Registry:

Provincial

**EBR** 

Order No: 20161213053

The Environmental Registry lists proposals, decisions and exceptions regarding policies, Acts, instruments, or regulations that could significantly affect the environment. Through the Registry, thirteen provincial ministries notify the public of upcoming proposals and invite their comments. For example, if a local business is requesting a permit, license, or certificate of approval to release substances into the air or water; these are notified on the registry. Data includes: Approval for discharge into the natural environment other than water (i.e. Air) - EPA s. 9, Approval for sewage works - OWRA s. 53(1), and EPA s. 27 - Approval for a waste disposal site. For information regarding Permit to Take Water (PTTW), Certificate of Property Use (CPU) and (ORD) Orders please refer to those individual databases.

Government Publication Date: Nov 30, 2016

### **Environmental Compliance Approval:**

Provincial

ECA

On October 31, 2011, a smarter, faster environmental approvals system came into effect in Ontario. In the past, a business had to apply for multiple approvals (known as certificates of approval) for individual processes and pieces of equipment. Today, a business either registers itself, or applies for a single approval, depending on the types of activities it conducts. Businesses whose activities aren't subject to the EASR may apply for an ECA. A single ECA addresses all of a business's emissions, discharges and wastes. Separate approvals for air, noise and waste are no longer required. This database will also include Renewable Energy Approvals. For certificates of approval prior to Nov 1st, 2011, please refer to the CA database. For all Waste Disposal Sites please refer to the WDS database.

Government Publication Date: Nov 30, 2016

#### **Environmental Effects Monitoring:**

Federal

EEM

The Environmental Effects Monitoring program assesses the effects of effluent from industrial or other sources on fish, fish habitat and human usage of fisheries resources. Since 1992, pulp and paper mills have been required to conduct EEM studies under the Pulp and Paper Effluent Regulations. This database provides information on the mill name, geographical location and sub-lethal toxicity data.

Government Publication Date: 1992-2007

ERIS Historical Searches:

Private

EHS

ERIS has compiled a database of all environmental risk reports completed since March 1999. Available fields for this database include: site location, date of report, type of report, and search radius. As per all other databases, the ERIS database can be referenced on both the map and "Statistical Profile" page.

Government Publication Date: 1999-Aug 2016

#### **Environmental Issues Inventory System:**

Federal

EIIS

The Environmental Issues Inventory System was developed through the implementation of the Environmental Issues and Remediation Plan. This plan was established to determine the location and severity of contaminated sites on inhabited First Nation reserves, and where necessary, to remediate those that posed a risk to health and safety; and to prevent future environmental problems. The EIIS provides information on the reserve under investigation, inventory number, name of site, environmental issue, site action (Remediation, Site Assessment), and date investigation completed.

Government Publication Date: 1992-2001\*

### **Emergency Management Historical Event:**

Provincial

**EMHE** 

The Emergency Management Historical Event data class will store the locations of historical occurrences of emergency events. Events captured will include those assigned to the Ministry of Natural Resources by Order-In-Council (OIC) under the Emergency Management and Civil Protection Act as well as events where MNR provided requested emergency response assistance. Many of these events will have involved community evacuations, significant structural loss, and/or involvement of MNR emergency response staff. These events fall into one of ten (10) type categories: Dam Failure; Drought / Low Water; Erosion; Flood; Forest Fire; Soil and Bedrock Instability; Petroleum Resource Center Event, EMO Requested Assistance, Continuity of Operations Event, Other Requested Assistance.

Government Publication Date: May 31, 2014

### List of TSSA Expired Facilities:

Provincial

FXP

This is a list of all expired facilities that fall under the TSSA (TSSA Act & Safety Regulations), including the six regulations that exist under the Fuels Safety Division. It will include facilities such as private fuel outlets, bulk plants, fuel oil tanks, gasoline stations, marinas, propane filling stations, liquid fuel tanks, piping systems, etc. These tanks have been removed and automatically fall under the expired facilities inventory held by TSSA.

Government Publication Date: Oct 31, 2016

**Federal Convictions:** 

Federal

**FCON** 

Environment Canada maintains a database referred to as the "Environmental Registry" that details prosecutions under the Canadian Environmental Protection Act (CEPA) and the Fisheries Act (FA). Information is provided on the company name, location, charge date, offence and penalty.

Government Publication Date: 1988-Jun 2007\*

### Contaminated Sites on Federal Land:

Federal

**FCS** 

The Federal Contaminated Sites Inventory includes information on known federal contaminated sites under the custodianship of departments, agencies and consolidated Crown corporations as well as those that are being or have been investigated to determine whether they have contamination arising from past use that could pose a risk to human health or the environment. The inventory also includes non-federal contaminated sites for which the Government of Canada has accepted some or all financial responsibility. It does not include sites where contamination has been caused by, and which are under the control of, enterprise Crown corporations, private individuals, firms or other levels of government.

Government Publication Date: June 2000-Oct 2015

### Fisheries & Oceans Fuel Tanks:

Federal

FOFT

Order No: 20161213053

Fisheries & Oceans Canada maintains an inventory of aboveground & underground fuel storage tanks located on Fisheries & Oceans property or controlled by DFO. Our inventory provides information on the site name, location, tank owner, tank operator, facility type, storage tank location, tank contents & capacity, and date of tank installation.

Government Publication Date: 1964-Sept 2003

<u>erisinfo.com</u> | Environmental Risk Information Services

Fuel Storage Tank:

Provincial FST

The Technical Standards & Safety Authority (TSSA), under the Technical Standards & Safety Act of 2000 maintains a database of registered private and retail fuel storage tanks in Ontario with fields such as location, tank status, license date, tank type, tank capacity, fuel type, installation year and facility type.

Government Publication Date: Oct 31, 2016

### Fuel Storage Tank - Historic:

Provincial

**FSTH** 

The Fuels Safety Branch of the Ontario Ministry of Consumer and Commercial Relations maintained a database of all registered private fuel storage tanks. Public records of private fuel storage tanks are only available since the registration became effective in September 1989. This information is now collected by the Technical Standards and Safety Authority.

Government Publication Date: Pre-Jan 2010\*

### Ontario Regulation 347 Waste Generators Summary:

Provincial

GEN

Regulation 347 of the Ontario EPA defines a waste generation site as any site, equipment and/or operation involved in the production, collection, handling and/or storage of regulated wastes. A generator of regulated waste is required to register the waste generation site and each waste produced, collected, handled, or stored at the site. This database contains the registration number, company name and address of registered generators including the types of hazardous wastes generated. It includes data on waste generating facilities such as: drycleaners, waste treatment and disposal facilities, machine shops, electric power distribution etc. This information is a summary of all years from 1986 including the most currently available data. Some records may contain, within the company name, the phrase "See & Use..." followed by a series of letters and numbers. This occurs when one company is amalgamated with or taken over by another registered company. The number listed as "See & Use", refers to the new ownership and the other identification number refers to the original ownership. This phrase serves as a link between the 2 companies until operations have been fully transferred.

Government Publication Date: 1986-Sep 2016

#### **Greenhouse Gas Emissions from Large Facilities:**

Federal

Provincial

GHG

HINC

List of greenhouse gas emissions from large facilities made available by Environment Canada. Greenhouse gas emissions in kilotonnes of carbon dioxide equivalents (kt CO2 eq).

Government Publication Date: 2013 - Dec 2014

TSSA Historic Incidents:

This database will cover all incidences recorded by TSSA with their older system, before they moved to their new management system. TSSA's Fuels Safety Program administers the Technical Standards & Safety Act 2000, providing fuel-related safety services associated with the safe transportation, storage, handling and use of fuels such as gasoline, diesel, propane, natural gas and hydrogen. Under this Act, TSSA regulates fuel suppliers, storage facilities, transport trucks, pipelines, contractors and equipment or appliances that use fuels. The TSSA works to protect the public, the environment and property from fuel-related hazards such as spills, fires and explosions. This database will include spills and leaks from pipelines, diesel, fuel oil, gasoline, natural gas, propane and hydrogen recorded by the TSSA.

Government Publication Date: 2006-June 2009\*

### Indian & Northern Affairs Fuel Tanks:

Federal

AFT

The Department of Indian & Northern Affairs Canada (INAC) maintains an inventory of aboveground & underground fuel storage tanks located on both federal and crown land. Our inventory provides information on the reserve name, location, facility type, site/facility name, tank type, material & ID number, tank contents & capacity, and date of tank installation.

Government Publication Date: 1950-Aug 2003\*

TSSA Incidents:

TSSA's Fuels Safety Program administers the Technical Standards & Safety Act 2000, providing fuel-related safety services associated with the safe transportation, storage, handling and use of fuels such as gasoline, diesel, propane, natural gas and hydrogen. Under this Act, TSSA regulates fuel suppliers, storage facilities, transport trucks, pipelines, contractors and equipment or appliances that use fuels. Includes incidents from fuel-related hazards such as spills, fires and explosions. This database will include spills and leaks from diesel, fuel oil, gasoline, natural gas, propane and hydrogen recorded by the TSSA.

Government Publication Date: Oct 31, 2016

### Landfill Inventory Management Ontario:

Provincial

IMO

Order No: 20161213053

The Landfill Inventory Management Ontario (LIMO) database is updated every year, as the ministry compiles new and updated information. The inventory will include small and large landfills. Additionally, each year the ministry will request operators of the larger landfills complete a landfill data collection form that will be used to update LIMO and will include the following information from the previous operating year. This will include additional information such as estimated amount of total waste received, landfill capacity, estimated total remaining landfill capacity, fill rates, engineering designs, reporting and monitoring details, size of location, service area, approved waste types, leachate of site treatment, contaminant attenuation zone and more. The small landfills will include information such as site owner, site location and certificate of approval # and status.

Government Publication Date: Dec 31, 2013

Canadian Mine Locations:

Private MINE

This information is collected from the Canadian & American Mines Handbook. The Mines database is a national database that provides over 290 listings on mines (listed as public companies) dealing primarily with precious metals and hard rocks. Listed are mines that are currently in operation, closed, suspended, or are still being developed (advanced projects). Their locations are provided as geographic coordinates (x, y and/or longitude, latitude). As of 2002, data pertaining to Canadian smelters and refineries has been appended to this database.

Government Publication Date: 1998-2009\*

Mineral Occurrences:

Provincial MNR

In the early 70's, the Ministry of Northern Development and Mines created an inventory of approximately 19,000 mineral occurrences in Ontario, in regard to metallic and industrial minerals, as well as some information on building stones and aggregate deposits. Please note that the "Horizontal Positional Accuracy" is approximately +/- 200 m. Many reference elements for each record were derived from field sketches using pace or chain/tape measurements against claim posts or topographic features in the area. The primary limiting factor for the level of positional accuracy is the scale of the source material. The testing of horizontal accuracy of the source materials was accomplished by comparing the plan metric (X and Y) coordinates of that point with the coordinates of the same point as defined from a source of higher accuracy.

Government Publication Date: 1846-Feb 2016

### National Analysis of Trends in Emergencies System (NATES):

Federal NATE

In 1974 Environment Canada established the National Analysis of Trends in Emergencies System (NATES) database, for the voluntary reporting of significant spill incidents. The data was to be used to assist in directing the work of the emergencies program. NATES ran from 1974 to 1994. Extensive information is available within this database including company names, place where the spill occurred, date of spill, cause, reason and source of spill, damage incurred, and amount, concentration, and volume of materials released.

Government Publication Date: 1974-1994\*

Non-Compliance Reports:

Provincial NCPL

The Ministry of the Environment provides information about non-compliant discharges of contaminants to air and water that exceed legal allowable limits, from regulated industrial and municipal facilities. A reported non-compliance failure may be in regard to a Control Order, Certificate of Approval, Sectoral Regulation or specific regulation/act.

Government Publication Date: Dec 31, 2014

### National Defense & Canadian Forces Fuel Tanks:

Federal

NDFT

The Department of National Defense and the Canadian Forces maintains an inventory of all aboveground & underground fuel storage tanks located on DND lands. Our inventory provides information on the base name, location, tank type & capacity, tank contents, tank class, date of tank installation, date tank last used, and status of tank as of May 2001. This database will no longer be updated due to the new National Security protocols which have prohibited any release of this database.

Government Publication Date: Up to May 2001\*

### National Defense & Canadian Forces Spills:

Federal

NDSP

The Department of National Defense and the Canadian Forces maintains an inventory of spills to land and water. All spill sites have been classified under the "Transportation of Dangerous Goods Act - 1992". Our inventory provides information on the facility name, location, spill ID #, spill date, type of spill, as well as the quantity of substance spilled & recovered.

Government Publication Date: Mar 1999-Aug 2010

### National Defence & Canadian Forces Waste Disposal Sites:

Federal

NDWD

The Department of National Defence and the Canadian Forces maintains an inventory of waste disposal sites located on DND lands. Where available, our inventory provides information on the base name, location, type of waste received, area of site, depth of site, year site opened/closed and status.

Government Publication Date: 2001-Apr 2007\*

### National Energy Board Wells:

Federal

NEBW

Order No: 20161213053

The NEBW database contains information on onshore & offshore oil and gas wells that are outside provincial jurisdiction(s) and are thereby regulated by the National Energy Board. Data is provided regarding the operator, well name, well ID No./UWI, status, classification, well depth, spud and release date.

Government Publication Date: 1920-Feb 2003\*

#### National Environmental Emergencies System (NEES):

In 2000, the Emergencies program implemented NEES, a reporting system for spills of hazardous substances. For the most part, this system only captured data from the Atlantic Provinces, some from Quebec and Ontario and a portion from British Columbia. Data for Alberta, Saskatchewan, Manitoba and the Territories was not captured. However, NEES is also a repository for previous Environment Canada spill datasets. NEES is composed of the historic datasets ' or Trends ' which dates from approximately 1974 to present. NEES Trends is a compilation of historic databases, which were merged and includes data from NATES (National Analysis of Trends in Emergencies System), ARTS (Atlantic Regional Trends System), and NEES. In 2001, the Emergencies Program determined that variations in reporting regimes and requirements between federal and provincial agencies made national spill reporting and trend analysis difficult to achieve. As a consequence, the department has focused efforts on capturing data on spills of substances which fall under its legislative authority only (CEPA and FA). As such, the NEES database will be decommissioned in December

Government Publication Date: 1974-2003\*

National PCB Inventory: Federal NPCB

Environment Canada's National PCB inventory includes information on in-use PCB containing equipment in Canada including federal, provincial and private facilities. Federal out-of-service PCB containing equipment and PCB waste owned by the federal government or by federally regulated industries such as airlines, railway companies, broadcasting companies, telephone and telecommunications companies, pipeline companies, etc. are also listed. Although it is not Environment Canada's mandate to collect data on non-federal PCB waste, the National PCB inventory includes some information on provincial and private PCB waste and storage sites. Some addresses provided may be Head Office addresses and are not necessarily the location of where the waste is being used or stored.

Government Publication Date: 1988-2008\*

### National Pollutant Release Inventory:

Federal NPRI

Federal

Environment Canada has defined the National Pollutant Release Inventory ("NPRI") as a federal government initiative designed to collect comprehensive national data regarding releases to air, water, or land, and waste transfers for recycling for more than 300 listed substances.

Government Publication Date: Dec 31, 2014

Oil and Gas Wells:

Private OGW

The Nickle's Energy Group (publisher of the Daily Oil Bulletin) collects information on drilling activity including operator and well statistics. The well information database includes name, location, class, status and depth. The main Nickle's database is updated on a daily basis, however, this database is updated on a monthly basis. More information is available at www.nickles.com.

Government Publication Date: 1988-Jun 2016

Ontario Oil and Gas Wells:

Provincial OOGW

In 1998, the MNR handed over to the Ontario Oil, Gas and Salt Resources Corporation, the responsibility of maintaining a database of oil and gas wells drilled in Ontario. The OGSR Library has over 20,000+ wells in their database. Information available for all wells in the ERIS database include well owner/operator, location, permit issue date, and well cap date, license No., status, depth and the primary target (rock unit) of the well being drilled. All geology/stratigraphy table information, plus all water table information is also provide for each well record.

Government Publication Date: Oct 31, 2016

### Inventory of PCB Storage Sites:

Provincial

OPCB

The Ontario Ministry of Environment, Waste Management Branch, maintains an inventory of PCB storage sites within the province. Ontario Regulation 11/82 (Waste Management - PCB) and Regulation 347 (Generator Waste Management) under the Ontario EPA requires the registration of inactive PCB storage equipment and/or disposal sites of PCB waste with the Ontario Ministry of Environment. This database contains information on: 1) waste quantities; 2) major and minor sites storing liquid or solid waste; and 3) a waste storage inventory.

Government Publication Date: 1987-Oct 2004; 2012-Dec 2013

Orders:

Provincial ORD

This is a subset taken from Ontario's Environmental Registry (EBR) database. It will include all Orders on the registry such as (EPA s. 17) - Order for remedial work, (EPA s. 18) - Order for preventative measures, (EPA s. 43) - Order for removal of waste and restoration of site, (EPA s. 44) - Order for conformity with Act for waste disposal sites, (EPA s. 136) - Order for performance of environmental measures.

Government Publication Date: Nov 30, 2016

<u>Canadian Pulp and Paper:</u> Private PAP

This information is part of the Pulp and Paper Canada Directory. The Directory provides a comprehensive listing of the locations of pulp and paper mills and the products that they produce.

Government Publication Date: 1999, 2002, 2004, 2005, 2009

### Parks Canada Fuel Storage Tanks:

Federal

PCFT

Order No: 20161213053

Canadian Heritage maintains an inventory of known fuel storage tanks operated by Parks Canada, in both National Parks and at National Historic Sites. The database details information on site name, location, tank install/removal date, capacity, fuel type, facility type, tank design and owner/operator.

Government Publication Date: 1920-Jan 2005'

Pesticide Register: Provincial PES

The Ontario Ministry of the Environment and Climate Change maintains a database of licensed operators and vendors of registered pesticides.

Government Publication Date: Oct 31, 2016

TSSA Pipeline Incidents: Provincial PINC

TSSA's Fuels Safety Program administers the Technical Standards & Safety Act 2000, providing fuel-related safety services associated with the safe transportation, storage, handling and use of fuels such as gasoline, diesel, propane, natural gas and hydrogen. Under this Act, TSSA regulates fuel suppliers, storage facilities, transport trucks, pipelines, contractors and equipment or appliances that use fuels. This database will include spills, strike and leaks from recorded by the TSSA.

Government Publication Date: Oct 31, 2016

#### Private and Retail Fuel Storage Tanks:

Provincial

PRT

The Fuels Safety Branch of the Ontario Ministry of Consumer and Commercial Relations maintained a database of all registered private fuel storage tanks and licensed retail fuel outlets. This database includes an inventory of locations that have gasoline, oil, waste oil, natural gas and/or propane storage tanks on their property. The MCCR no longer collects this information. This information is now collected by the Technical Standards and Safety Authority (TSSA).

Government Publication Date: 1989-1996\*

Permit to Take Water:

Provincial PTTW

This is a subset taken from Ontario's Environmental Registry (EBR) database. It will include all PTTW's on the registry such as OWRA s. 34 - Permit to take water.

Government Publication Date: Nov 30, 2016

#### Ontario Regulation 347 Waste Receivers Summary:

Provincial

REC

Part V of the Ontario Environmental Protection Act ("EPA") regulates the disposal of regulated waste through an operating waste management system or a waste disposal site operated or used pursuant to the terms and conditions of a Certificate of Approval or a Provisional Certificate of Approval. Regulation 347 of the Ontario EPA defines a waste receiving site as any site or facility to which waste is transferred by a waste carrier. A receiver of regulated waste is required to register the waste receiving facility. This database represents registered receivers of regulated wastes, identified by registration number, company name and address, and includes receivers of waste such as: landfills, incinerators, transfer stations, PCB storage sites, sludge farms and water pollution control plants. This information is a summary of all years from 1986 including the most currently available data.

Government Publication Date: 1986-2013

Record of Site Condition:

Provincial RSC

The Record of Site Condition (RSC) is part of the Ministry of the Environment's Brownfields Environmental Site Registry. Protection from environmental cleanup orders for property owners is contingent upon documentation known as a record of site condition (RSC) being filed in the Environmental Site Registry. In order to file an RSC, the property must have been properly assessed and shown to meet the soil, sediment and groundwater standards appropriate for the use (such as residential) proposed to take place on the property. The Record of Site Condition Regulation (O. Reg. 153/04) details requirements related to site assessment and clean up.

RSCs filed after July 1, 2011 will also be included as part of the new (O.Reg. 511/09).

Government Publication Date: Oct 31, 2016

Retail Fuel Storage Tanks:

Private RST

This database includes an inventory of retail fuel outlet locations (including marinas) that have on their property gasoline, oil, waste oil, natural gas and / or propane storage tanks.

Government Publication Date: Oct 31, 2016

### Scott's Manufacturing Directory:

Private

SCT

Order No: 20161213053

Scott's Directories is a data bank containing information on over 200,000 manufacturers across Canada. Even though Scott's listings are voluntary, it is the most comprehensive database of Canadian manufacturers available. Information concerning a company's address, plant size, and main products are included in this database.

Government Publication Date: 1992-Mar 2011\*

Ontario Spills:

Provincial SPL

This database identifies information such as location (approximate), type and quantity of contaminant, date of spill, environmental impact, cause, nature of impact, etc. Information from 1988-2002 was part of the ORIS (Occurrence Reporting Information System). The SAC (Spills Action Centre) handles all spills reported in Ontario. Regulations for spills in Ontario are part of the MOE's Environmental Protection Act, Part X.

Government Publication Date: 1988-Jan 2016

### Wastewater Discharger Registration Database:

Provincial SRDS for Abatement (MISA) division of the

Information under this heading is combination of the following 2 programs. The Municipal/Industrial Strategy for Abatement (MISA) division of the Ontario Ministry of Environment maintained a database of all direct dischargers of toxic pollutants within nine sectors including: Electric Power Generation; Mining; Petroleum Refining; Organic Chemicals; Inorganic Chemicals; Pulp & Paper; Metal Casting; Iron & Steel; and Quarries. All sampling information is now collected and stored within the Sample Result Data Store (SRDS).

Government Publication Date: 1990-2014

Anderson's Storage Tanks:

The information provided in this database was collected by examining various historical documents, which identified the location of former storage tanks, containing substances such as fuel, water, gas, oil, and other various types of miscellaneous products. Information is available in regard to business operating at tank site, tank location, permit year, permit & installation type, no. of tanks installed & configuration and tank capacity. Data contained within this database pertains only to the city of Toronto and is not warranted to be complete, exhaustive or authoritative. The information was collected for research purposes only.

Government Publication Date: 1915-1953\*

### Transport Canada Fuel Storage Tanks:

Federal TCFT

**TANK** 

List of fuel storage tanks currently or previously owned or operated by Transport Canada. This inventory also includes tanks on The Pickering Lands, which refers to 7,530 hectares (18,600 acres) of land in Pickering, Markham, and Uxbridge owned by the Government of Canada since 1972; properties on this land has been leased by the government since 1975, and falls under the Site Management Policy of Transport Canada, but is administered by Public Works and Government Services Canada. This inventory provides information on the site name, location, tank age, capacity and fuel type.

Government Publication Date: Jan 31, 2015

### TSSA Variances for Abandonment of Underground Storage Tanks:

Provincial

The TSSA, under the Liquid Fuels Handling Code and the Fuel Oil Code, all underground storage tanks must be removed within two years of disuse. If removal of a tank is not feasible, you may apply to seek a variance from this code requirement. This is a list of all variances granted for abandoned tanks.

Government Publication Date: Oct 31, 2016

### Waste Disposal Sites - MOE CA Inventory:

Provincial WDS

The Ontario Ministry of Environment, Waste Management Branch, maintains an inventory of known open (active or inactive) and closed disposal sites in the Province of Ontario. Active sites maintain a Certificate of Approval, are approved to receive and are receiving waste. Inactive sites maintain Certificate(s) of Approval but are not receiving waste. Closed sites are not receiving waste. The data contained within this database was compiled from the MOE's Certificate of Approval database. Locations of these sites may be cross-referenced to the Anderson database described under ERIS's Private Source Database section, by the CA number. All new Environmental Compliance Approvals handed out after Oct 31, 2011 for Waste Disposal Sites will still be found in this database.

Government Publication Date: Nov 30, 2016

### Waste Disposal Sites - MOE 1991 Historical Approval Inventory:

Provincial

WDSH

In June 1991, the Ontario Ministry of Environment, Waste Management Branch, published the "June 1991 Waste Disposal Site Inventory", of all known active and closed waste disposal sites as of October 30st, 1990. For each "active" site as of October 31st 1990, information is provided on site location, site/CA number, waste type, site status and site classification. For each "closed" site as of October 31st 1990, information is provided on site location, site/CA number, closure date and site classification. Locations of these sites may be cross-referenced to the Anderson database described under ERIS's Private Source Database section, by the CA number.

Government Publication Date: Up to Oct 1990\*

## Water Well Information System:

Provincial

**WWIS** 

Order No: 20161213053

This database describes locations and characteristics of water wells found within Ontario in accordance with Regulation 903. It includes such information as coordinates, construction date, well depth, primary and secondary use, pump rate, static water level, well status, etc. Also included are detailed stratigraphy information, approximate depth to bedrock and the approximate depth to the water table.

Government Publication Date: Jun 30, 2016

# **Definitions**

<u>Database Descriptions:</u> This section provides a detailed explanation for each database including: source, information available, time coverage, and acronyms used. They are listed in alphabetic order.

<u>Detail Report</u>: This is the section of the report which provides the most detail for each individual record. Records are summarized by location, starting with the project property followed by records in closest proximity.

<u>Distance:</u> The distance value is the distance between plotted points, not necessarily the distance between the sites' boundaries. All values are an approximation.

Direction: The direction value is the compass direction of the site in respect to the project property and/or center point of the report.

<u>Elevation:</u> The elevation value is taken from the location at which the records for the site address have been plotted. All values are an approximation. Source: Google Elevation API.

**Executive Summary:** This portion of the report is divided into 3 sections:

'Report Summary'- Displays a chart indicating how many records fall on the project property and, within the report search radii.

'Site Report Summary'-Project Property'- This section lists all the records which fall on the project property. For more details, see the 'Detail Report' section.

'Site Report Summary-Surrounding Properties'- This section summarizes all records on adjacent properties, listing them in order of proximity from the project property. For more details, see the 'Detail Report' section.

<u>Map Key:</u> The map key number is assigned according to closest proximity from the project property. Map Key numbers always start at #1. The project property will always have a map key of '1' if records are available. If there is a number in brackets beside the main number, this will indicate the number of records on that specific property. If there is no number in brackets, there is only one record for that property.

The symbol and colour used indicates 'elevation': the red inverted triangle will dictate 'ERIS Sites with Lower Elevation', the yellow triangle will dictate 'ERIS Sites with Higher Elevation' and the orange square will dictate 'ERIS Sites with Same Elevation.'

<u>Unplottables:</u> These are records that could not be mapped due to various reasons, including limited geographic information. These records may or may not be in your study area, and are included as reference.

Order No: 20161213053