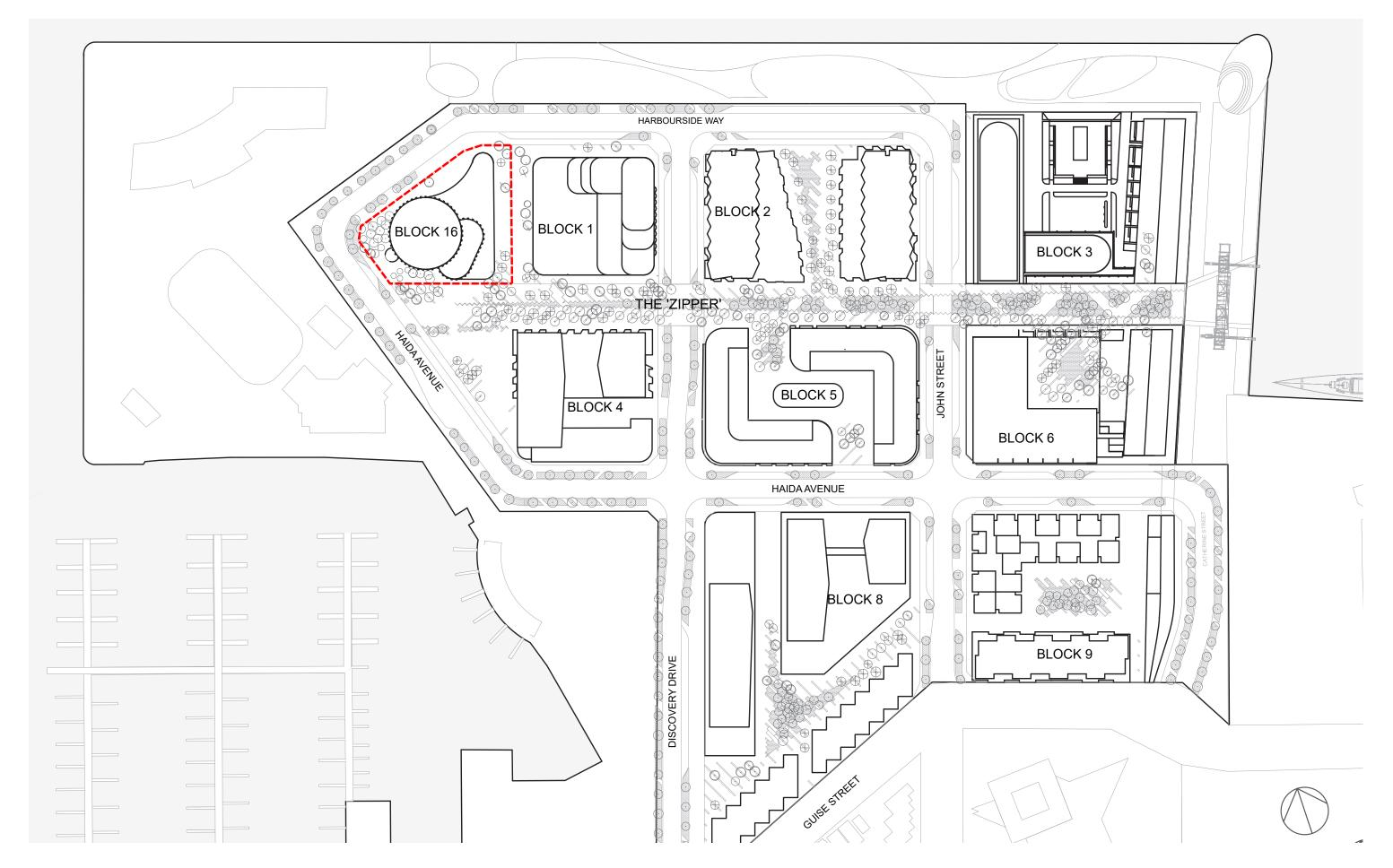
# PIER 8 BLOCK 16 OPA/ZBA ARCHITECTURAL REPORT

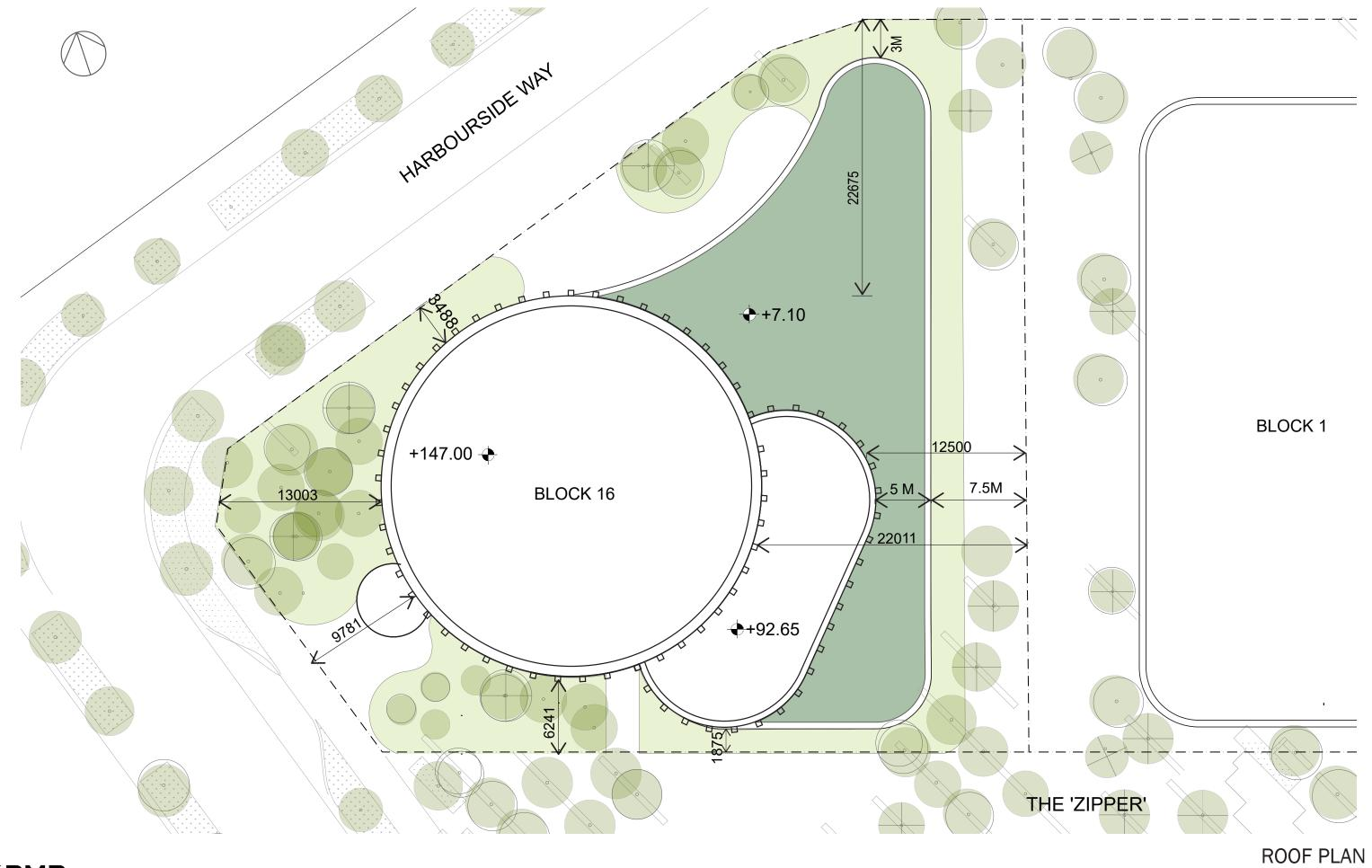
2021.10.27


### Content

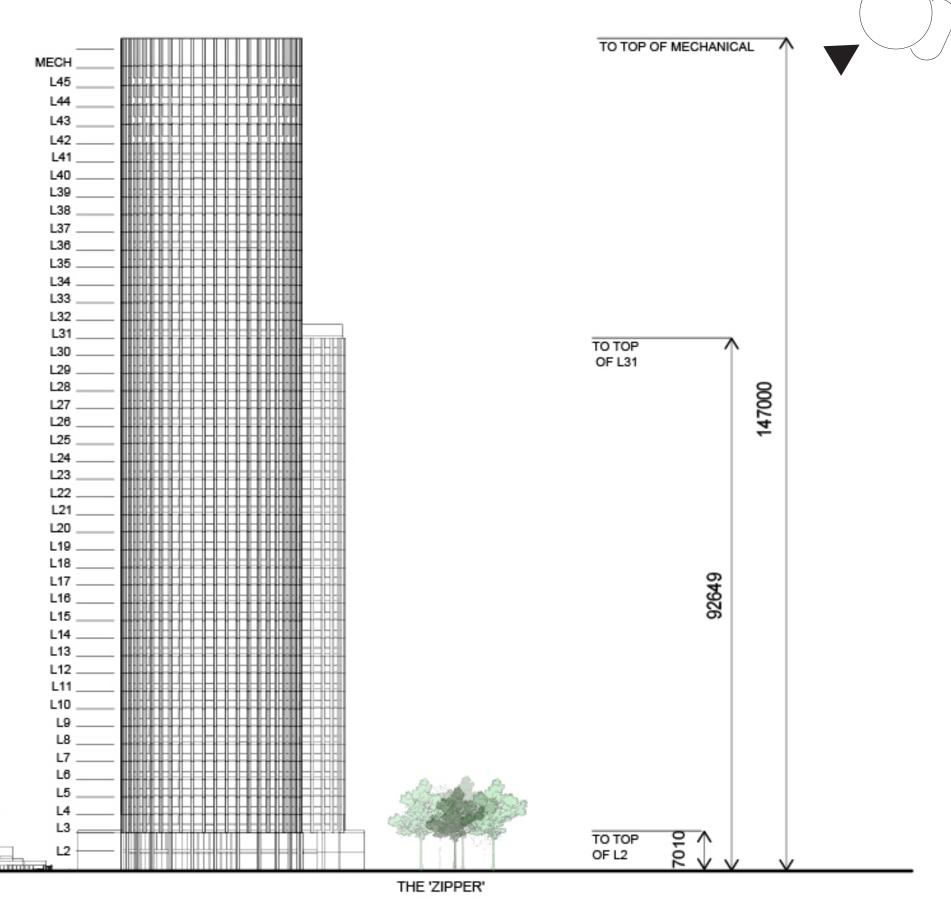
- 1. ARCHITECTURAL DRAWINGS
  - 2. PERSPECTIVE VIEWS
    - 2. SHADOW STUDY

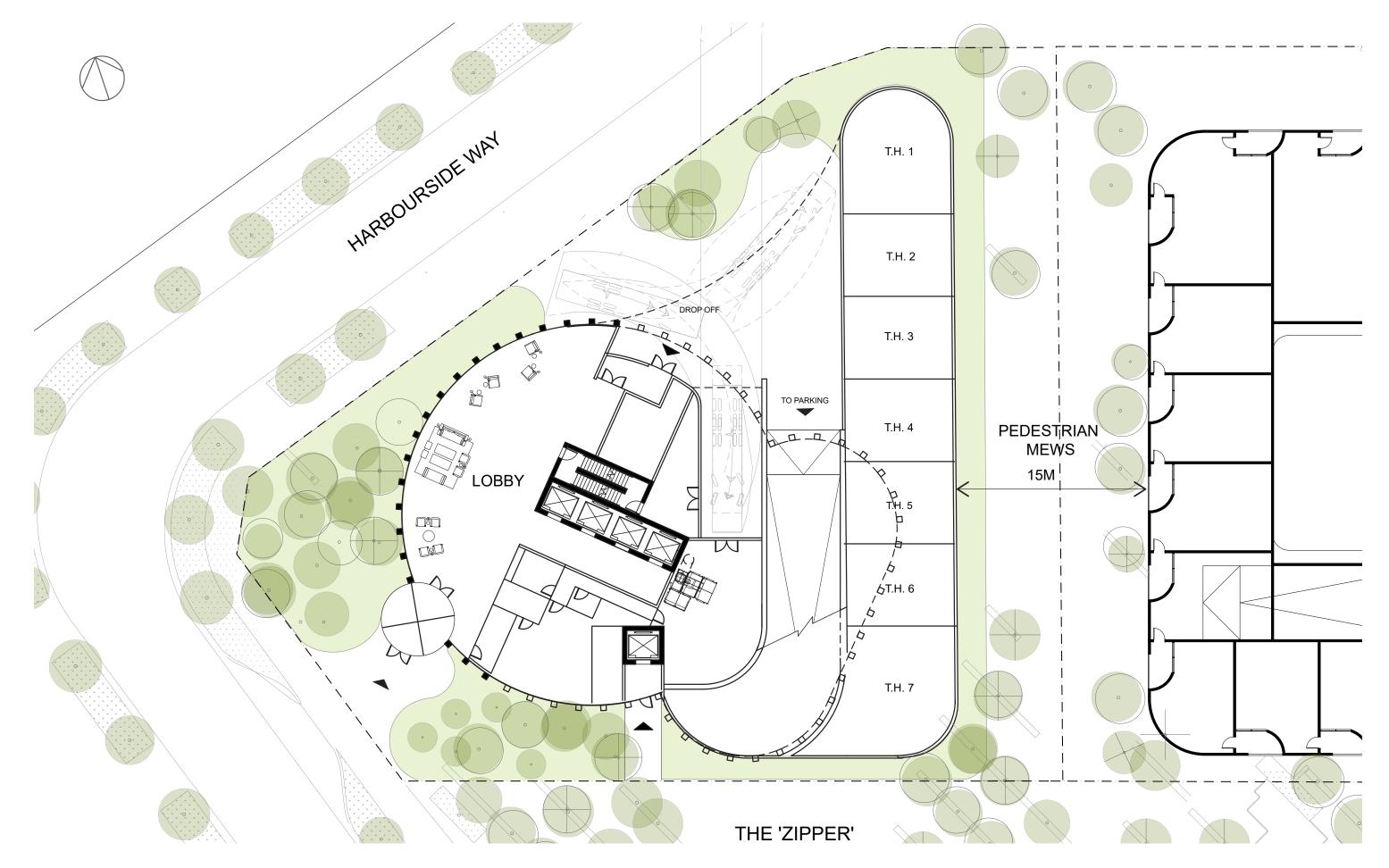
## 1. ARCHITECTURAL DRAWINGS



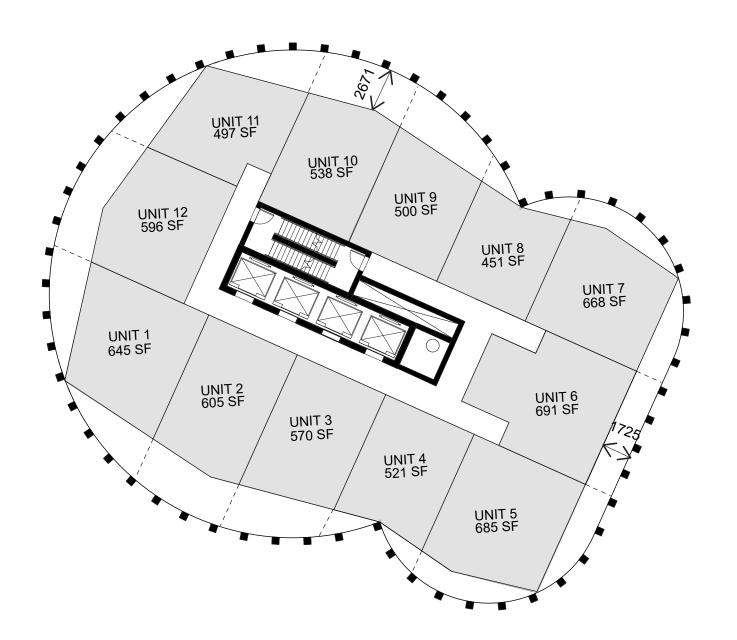




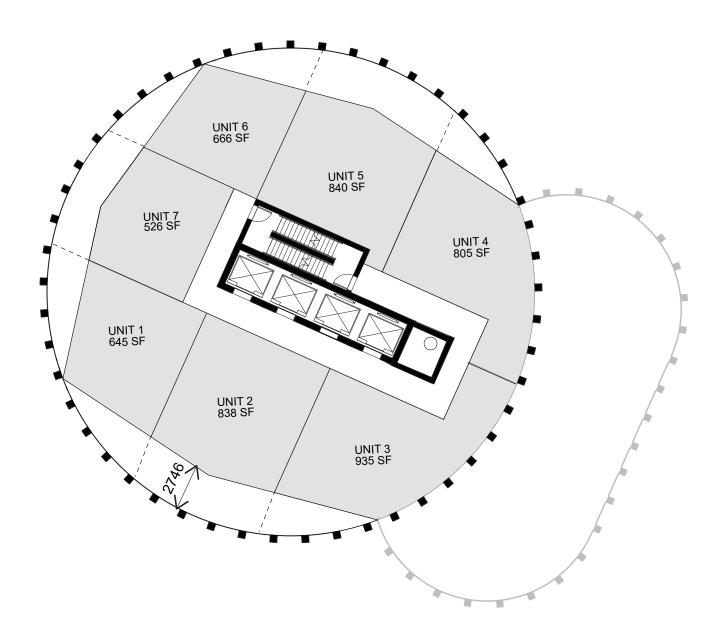




L3-L30 FLOORPLATE SIZE 802 SQM



L31-L45
FLOORPLATE SIZE
618 SQM




#### PERSPECTIVE VIEWS

- 1. JAMES STREET NORTH AND GUISE STREET (LOOKING NORTH)
- 2. JAMES STREET NORTH AND BURLINGTON ST (LOOKING NORTH)
  - 3. JAMES STREET NORTH NEAR LIUNA STATION
  - 4. VIEW TO THE SITE FROM THE MCQUESTEN BRIDGE
    - 5. VIEW TO THE SITE FROM SKYWAY BRIDGE
    - 6. SAM LAWRENCE PARK (LOOKING NORTHWEST)




1. JAMES STREET NORTH AND GUISE STREET (LOOKING NORTH)
PIER 8 OCTOBER 27, 2021







3. JAMES STREET NORTH NEAR LIUNA STATION
PIER 8 OCTOBER 27, 2021

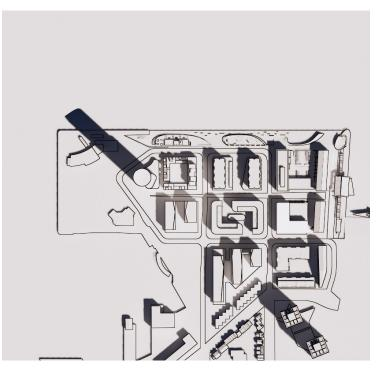


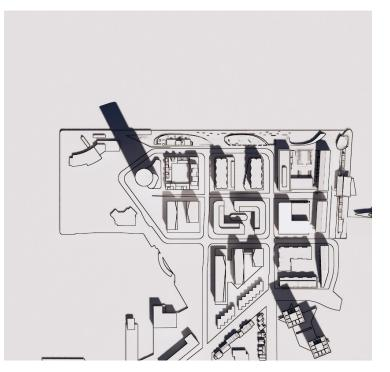


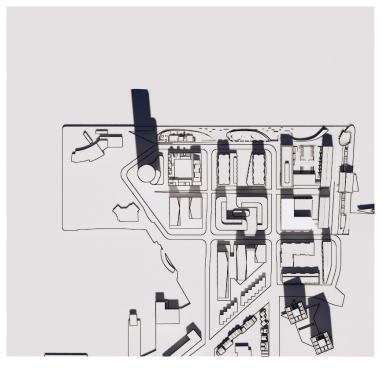


### SHADOW STUDY

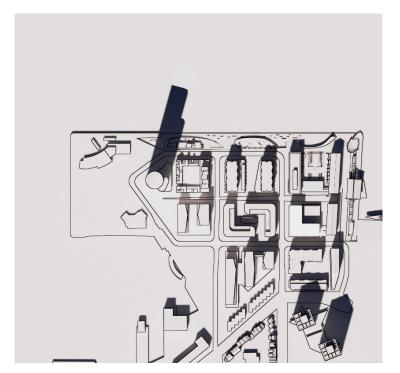


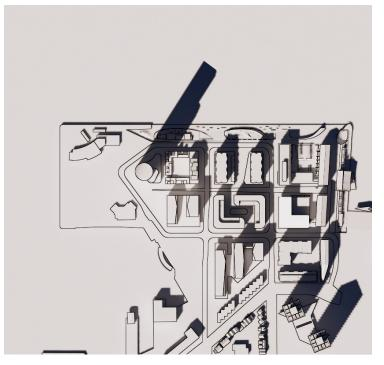


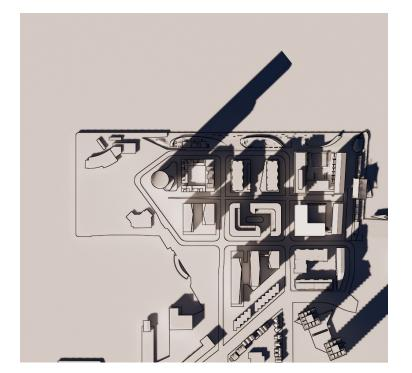




10:00 AM 11:00 AM 12:00 PM 1:00 PM







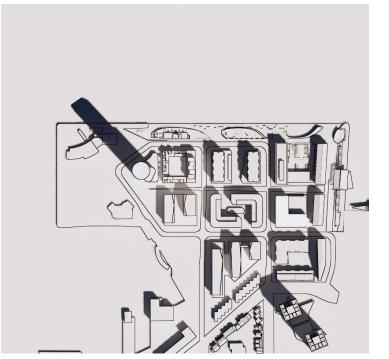
2:00 PM 3:00 PM 4:00 PM

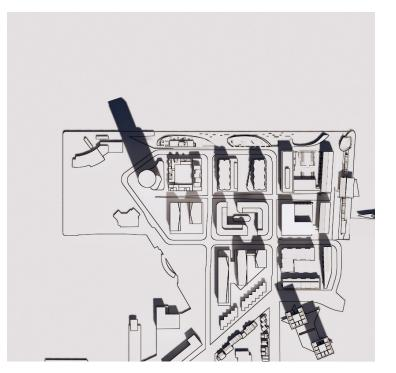
SHADOW STUDY

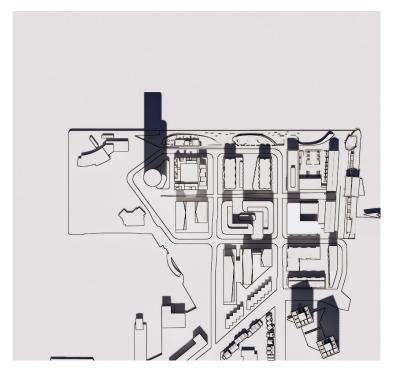
MARCH 21ST

PIER 8 OCTOBER 27, 2021







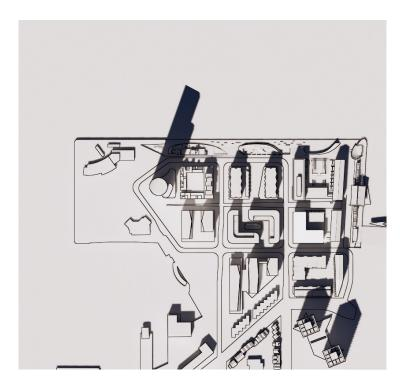


10:00 AM

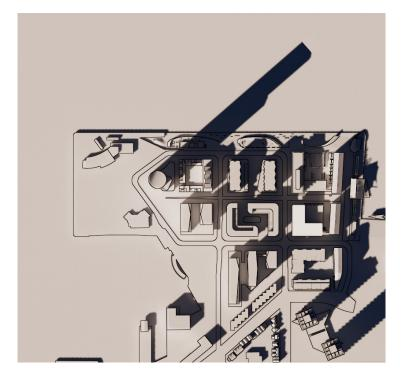
11:00 AM

12:00 PM

1:00 PM





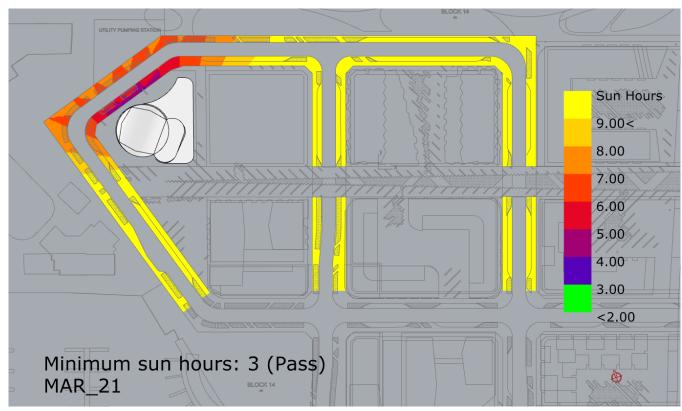


2:00 PM

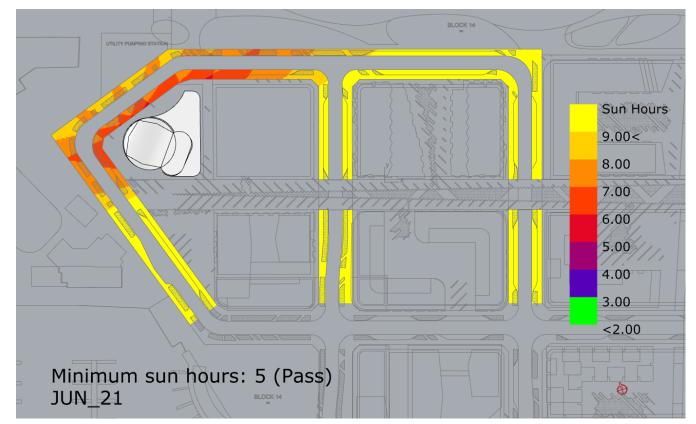
3:00 PM

4:00 PM

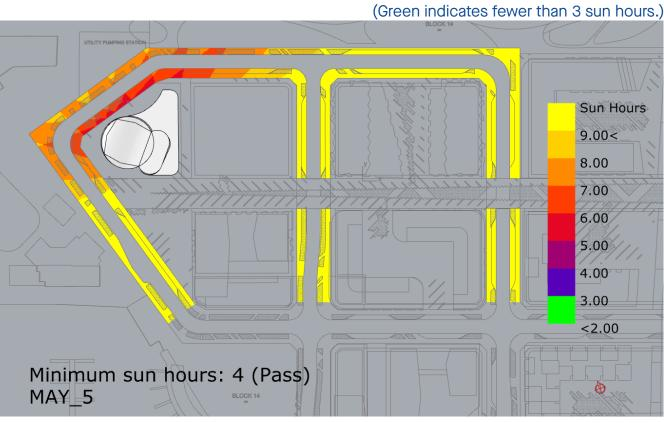
SHADOW STUDY
SEPTEMBER 21ST
PIER 8 OCTOBER 27, 2021



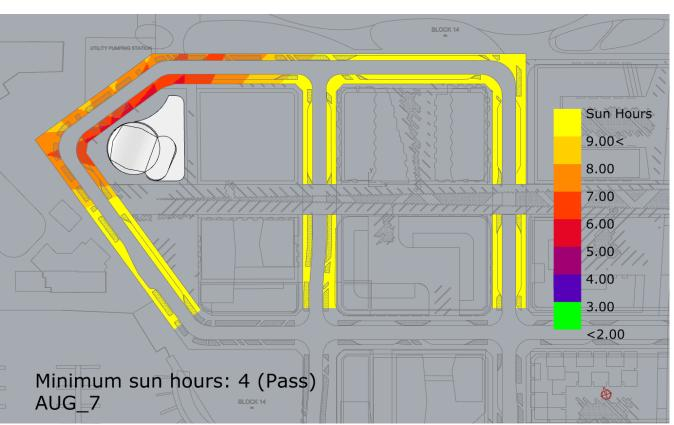
MARCH 21, 9 AM TO 6 PM



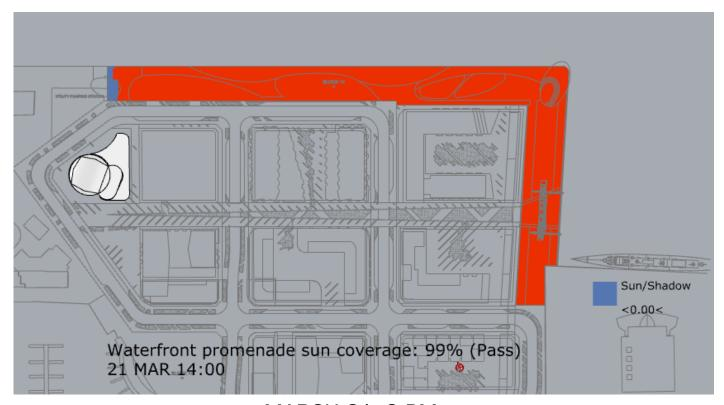
JUNE 21, 9 AM TO 6 PM



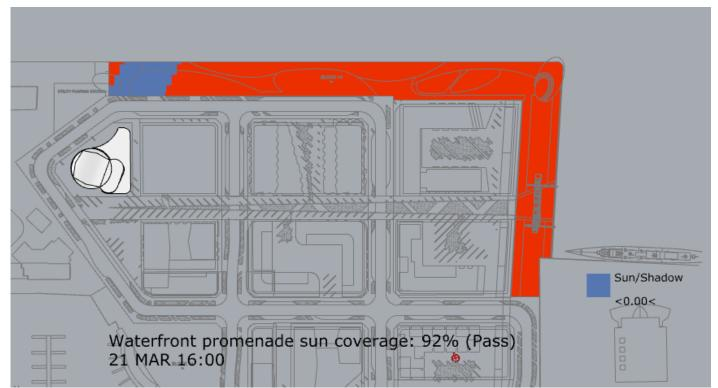
MAY 5, 9 AM TO 6 PM



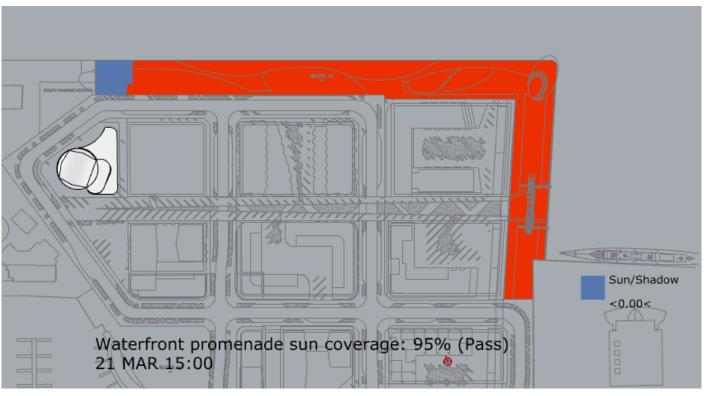
AUGUST 21, 9 AM TO 6 PM



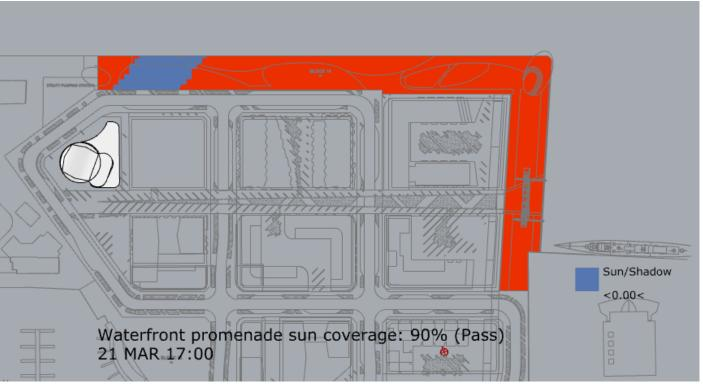
MARCH 21, 2 PM



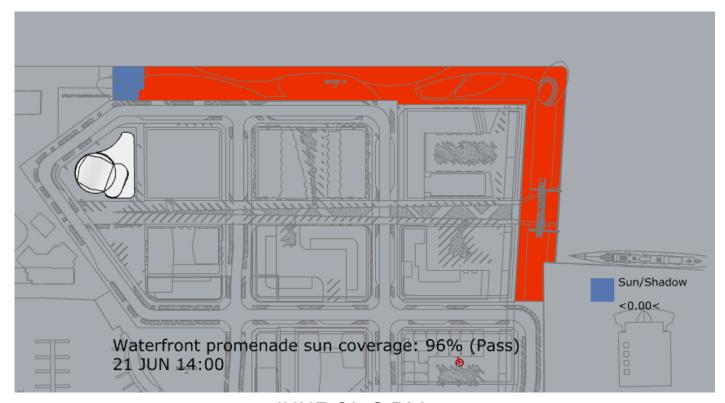
MARCH 21, 4 PM



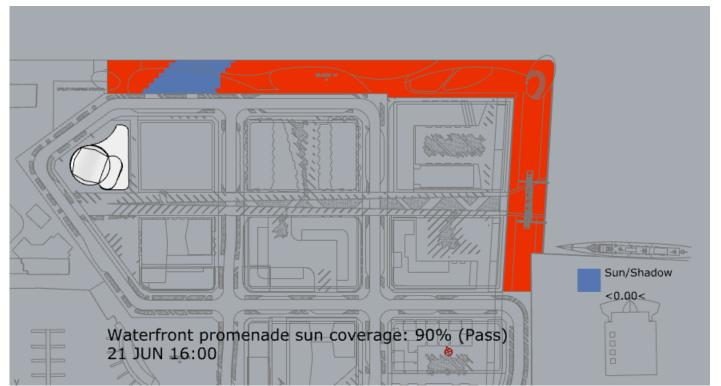
MARCH 21, 3 PM



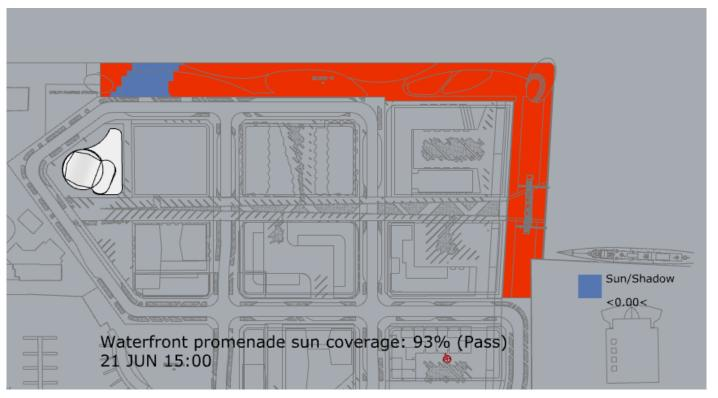
MARCH 21, 5 PM



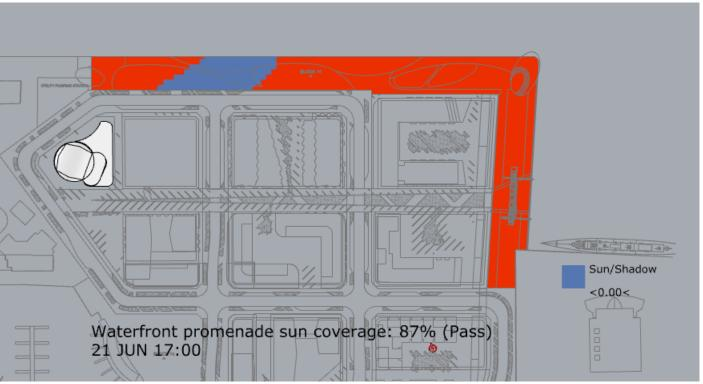
JUNE 21, 2 PM



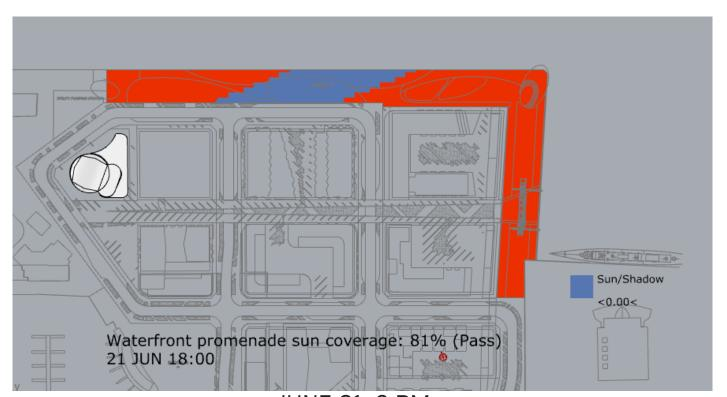
JUNE 21, 4 PM

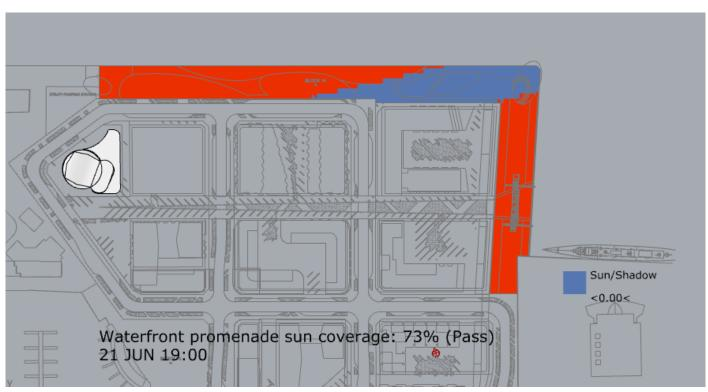


JUNE 21, 3 PM



JUNE 21, 5 PM





JUNE 21, 6 PM

JUNE 21, 7 PM