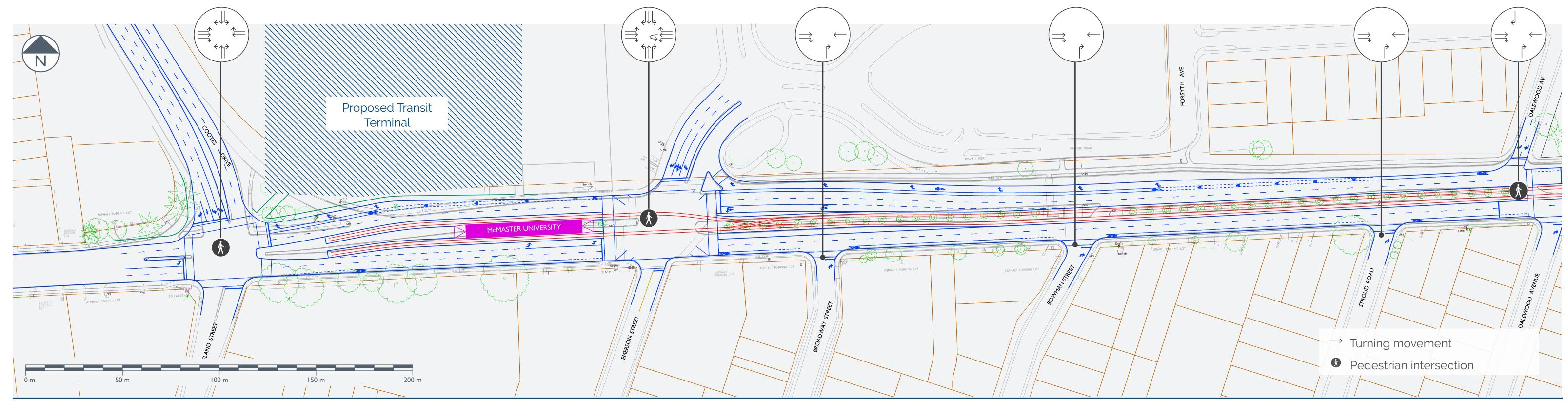
## McMaster University: Option 1 (Centre LRT Stop Platform)



↑ Existing conditions



<sup>↑</sup> Proposed Layout with LRT



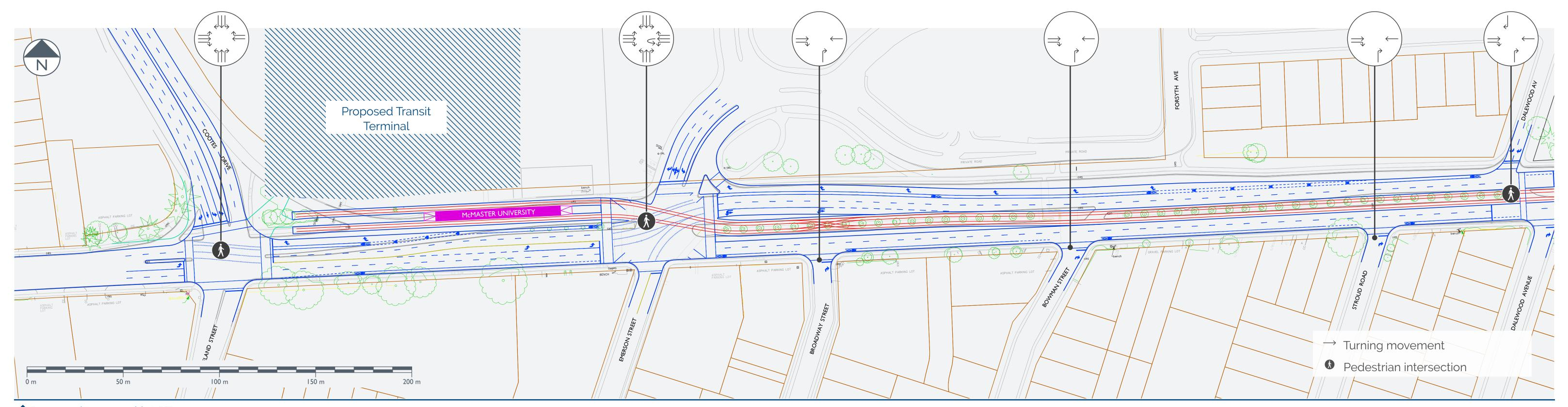




#### McMaster University: Option 2 (North Side LRT Stop Platform)



↑ Existing conditions



<sup>↑</sup> Proposed Layout with LRT







#### Main Street West (Gary Avenue to Paisley Avenue)

Alignment Drawing #B-02



↑ Existing conditions








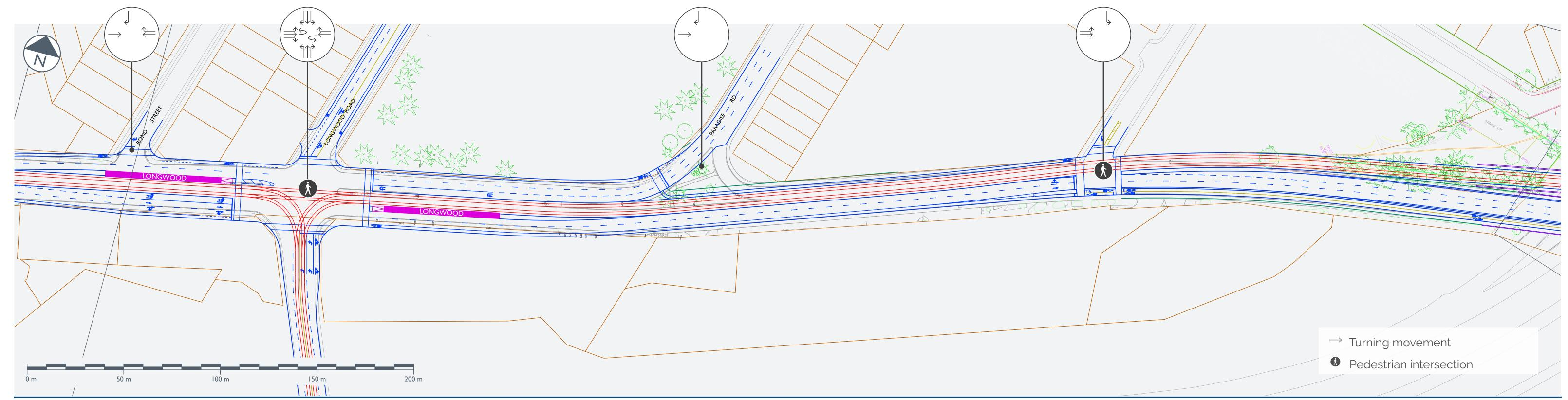


## Paradise Road: Option 1 (Longwood U-Turn)

Alignment Drawing #B-03



↑ Existing conditions








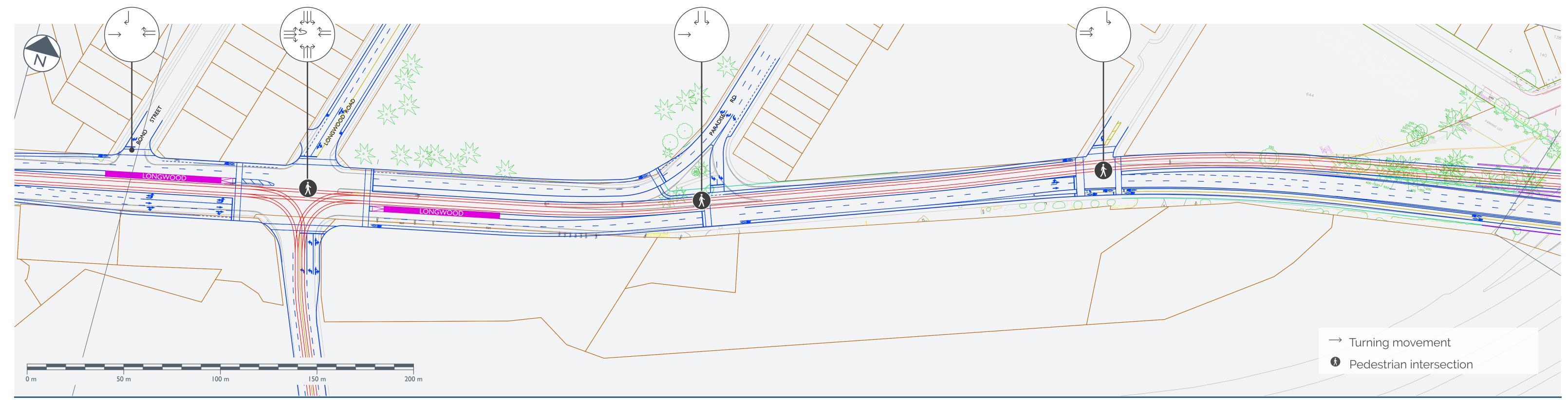


## Paradise Road: Option 2 (Left Turn)

Alignment Drawing #B-03B



↑ Existing conditions









# 403 LRT Bridge





↑ Existing conditions





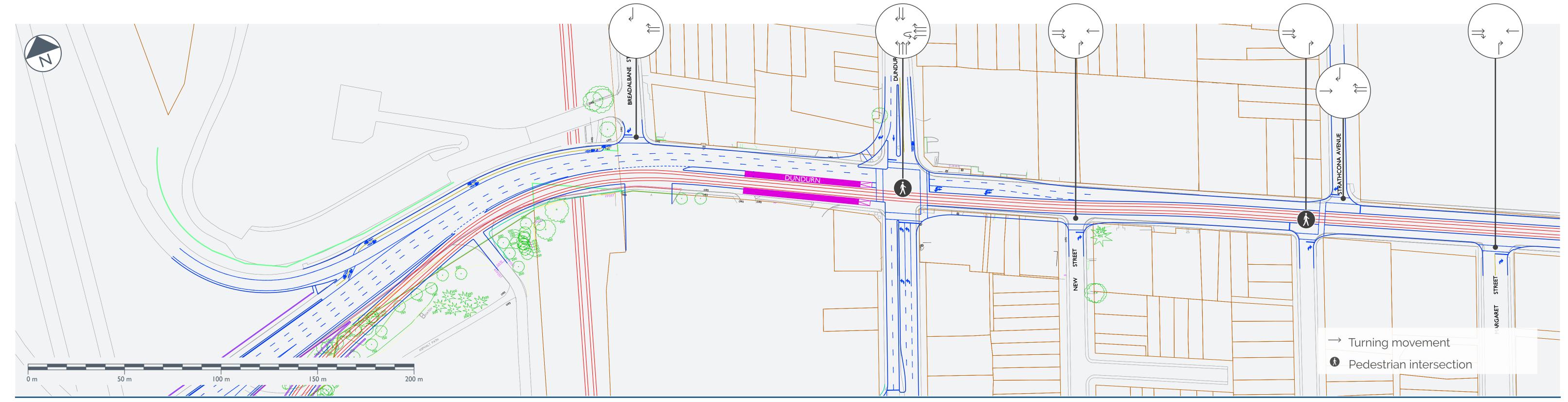




## King Street West (403 LRT Bridge to Margaret Street)



↑ Existing conditions




<sup>↑</sup> Proposed Layout with LRT



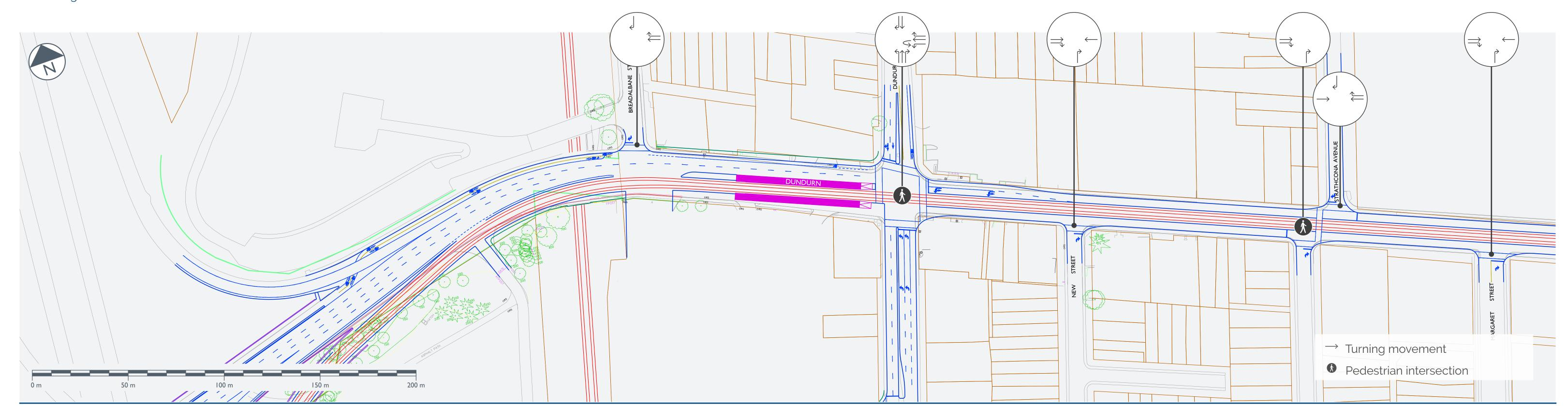




## King Street West (403 LRT Bridge to Margaret Street)



↑ Existing conditions



<sup>↑</sup> Proposed Layout with LRT







#### King Street West (Locke Street North to Caroline Street)

Alignment Drawing #B-05





<sup>↑</sup> Proposed Layout with LRT





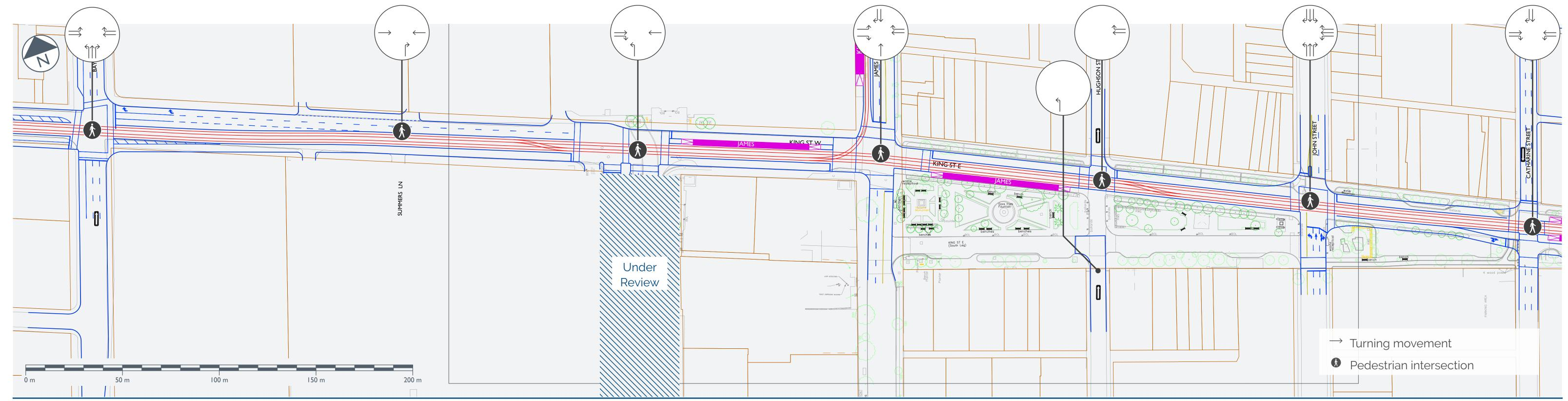


# King Street West / East (Bay Street to Catharine Street)

Alignment Drawing #B-06



↑ Existing conditions







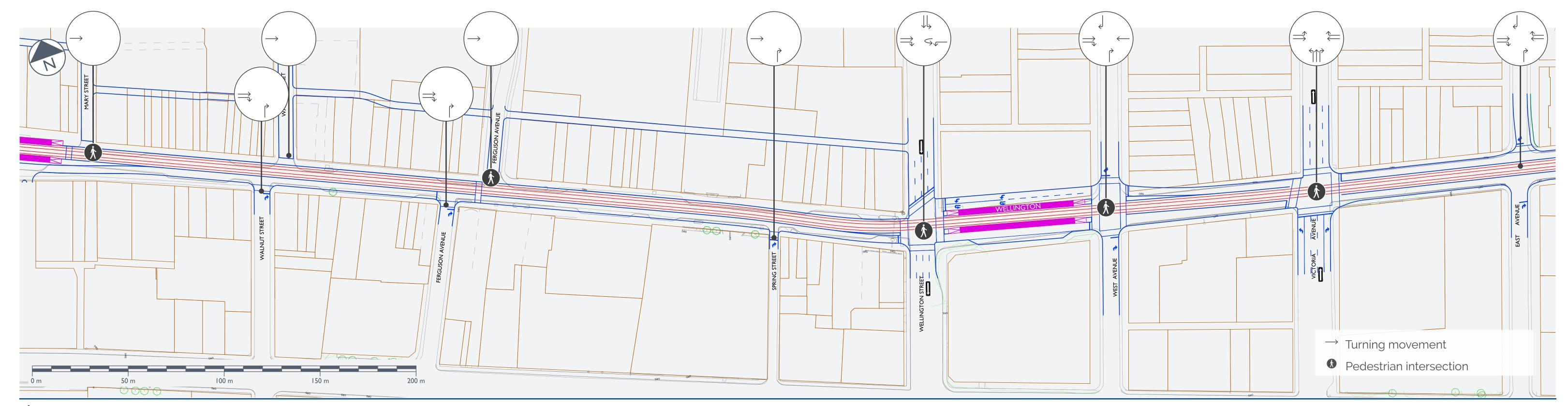


## King Street East (Mary Street to East Avenue)

Alignment Drawing #B-07



↑ Existing conditions






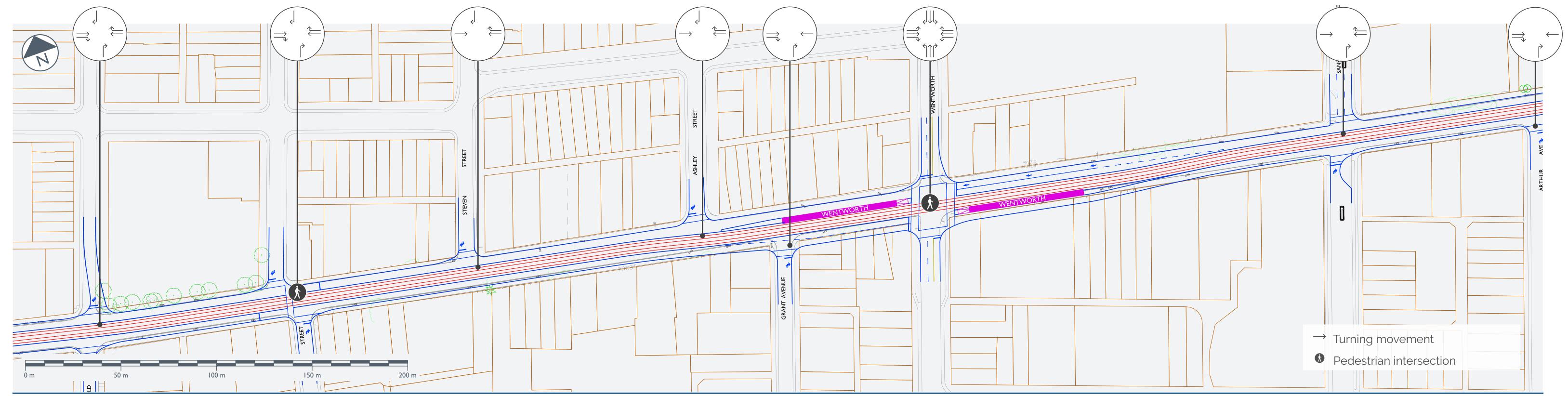




#### King Street East (Emerald Street to Arthur Avenue)

Alignment Drawing #B-08





<sup>↑</sup> Proposed Layout with LRT



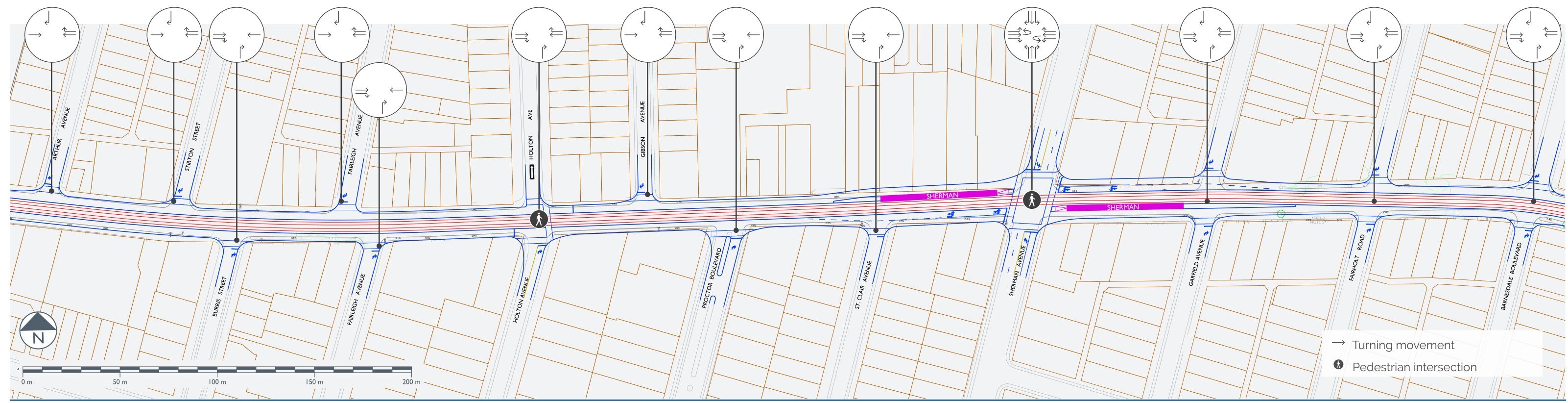




#### King Street East (Arthur Avenue to Barnesdale Avenue)



↑ Existing conditions



<sup>↑</sup> Proposed Layout with LRT





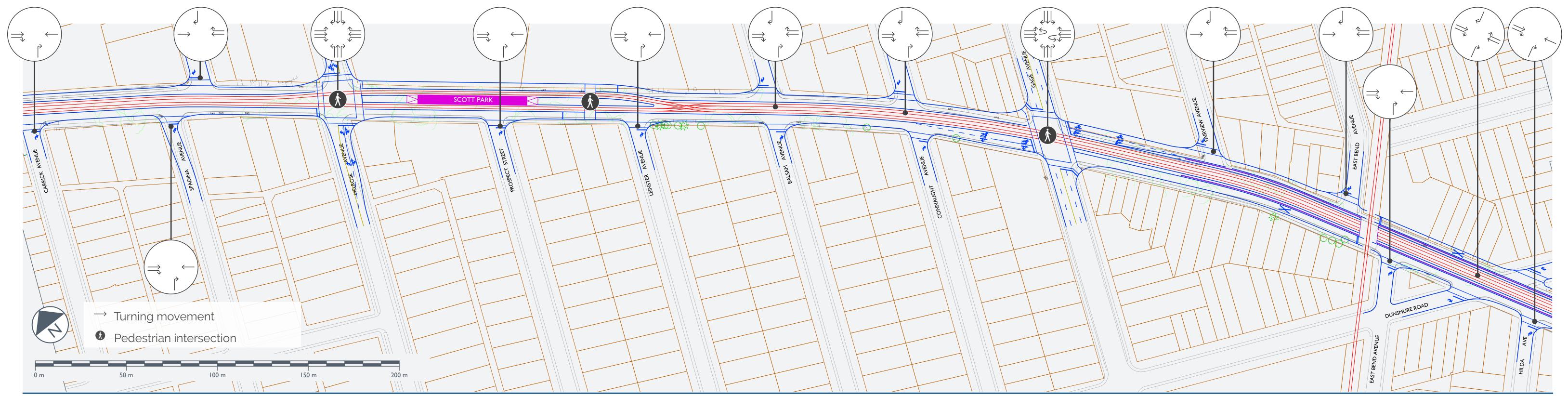


#### King Street East (Carrick Avenue to Hilda Avenue)

Alignment Drawing #B-10



↑ Existing conditions






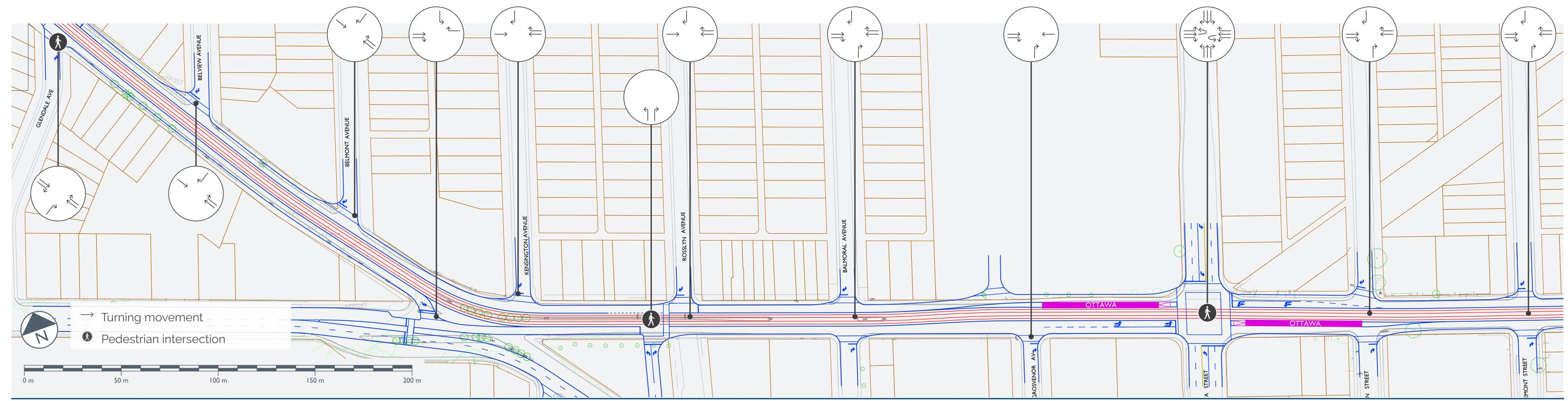




#### King Street East / Main Street East (Glendale Avenue to Edgemont Street)



↑ Existing conditions



<sup>↑</sup> Proposed Layout with LRT



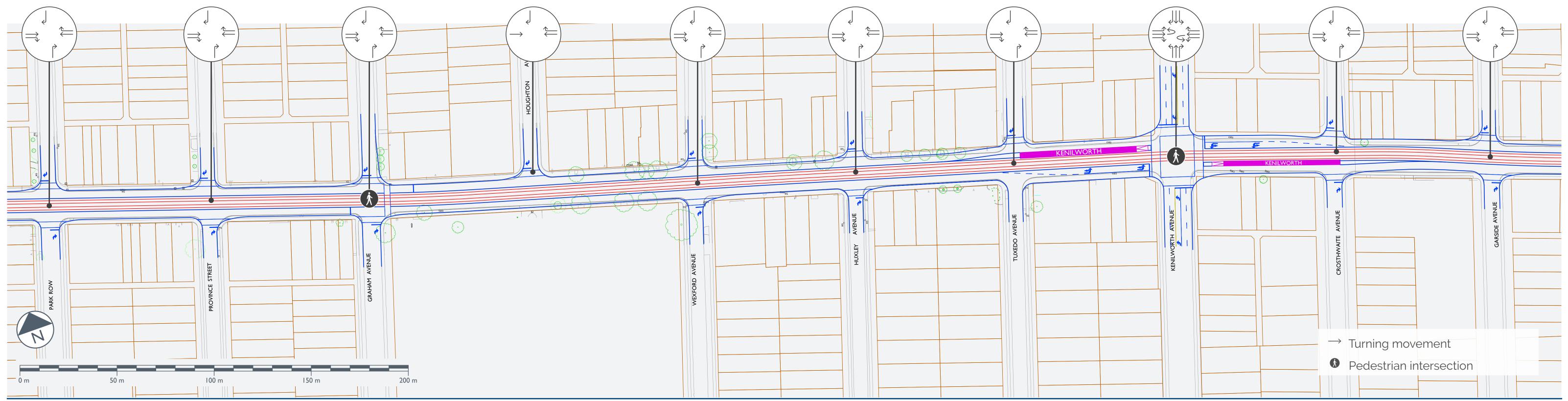




#### Main Street East (Park Row to Garside Avenue)

Alignment Drawing #B-12





<sup>↑</sup> Proposed Layout with LRT




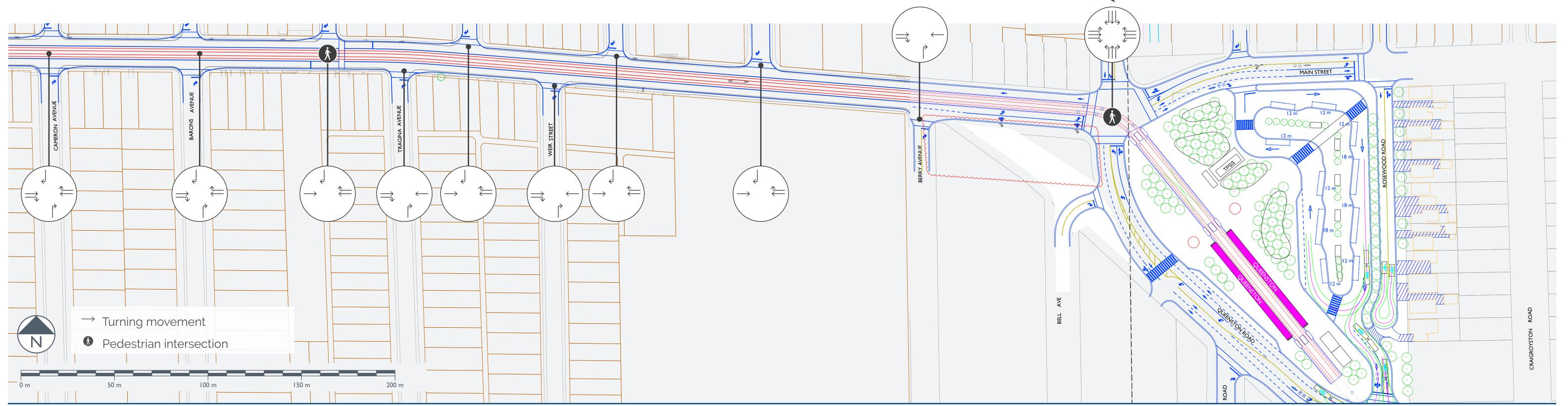




#### Main Street East (Cameron Avenue to Queenston Terminal)

Alignment Drawing #B-13





<sup>↑</sup> Proposed Layout with LRT



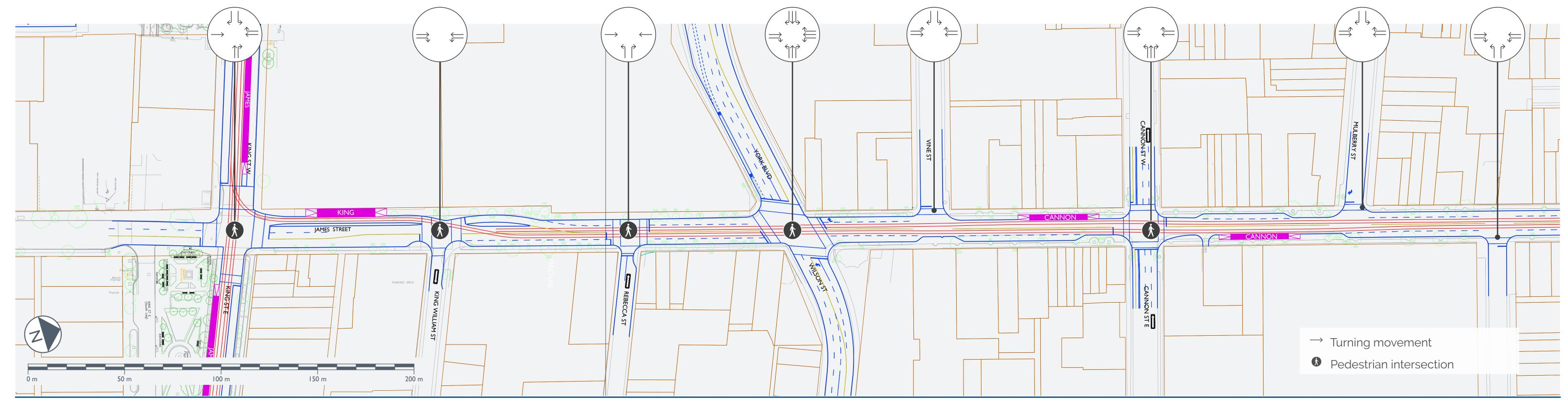




#### James Street North (King Street to Robert Street)



↑ Existing conditions



<sup>↑</sup> Proposed Layout with LRT

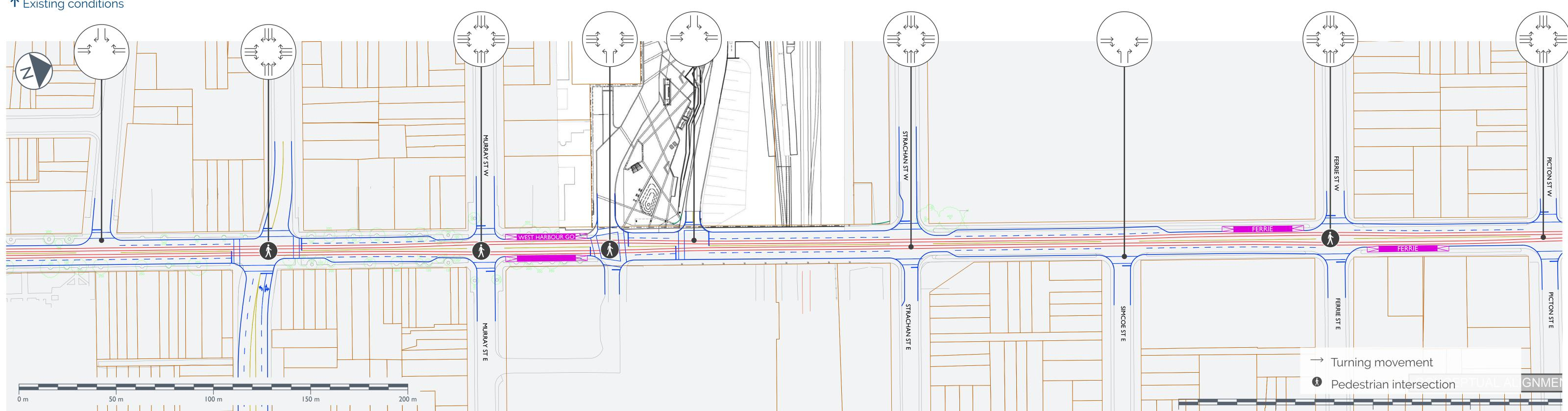






#### James Street North (Colbourne Street to Picton Street)





<sup>↑</sup> Proposed Layout with LRT



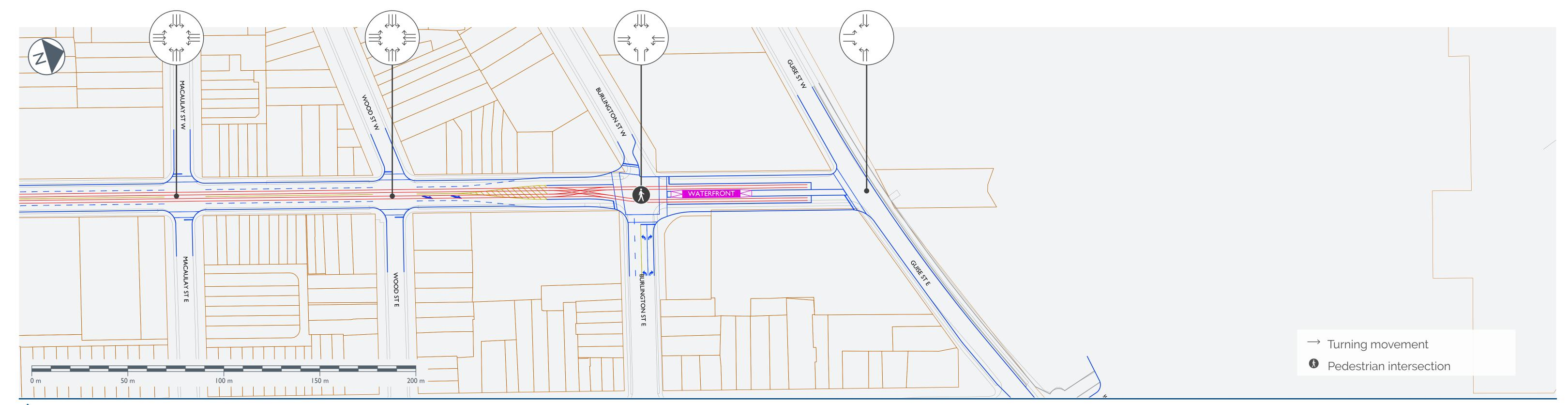




#### James Street North (Macaulay Street to Guise Street)



↑ Existing conditions



<sup>↑</sup> Proposed Layout with LRT





