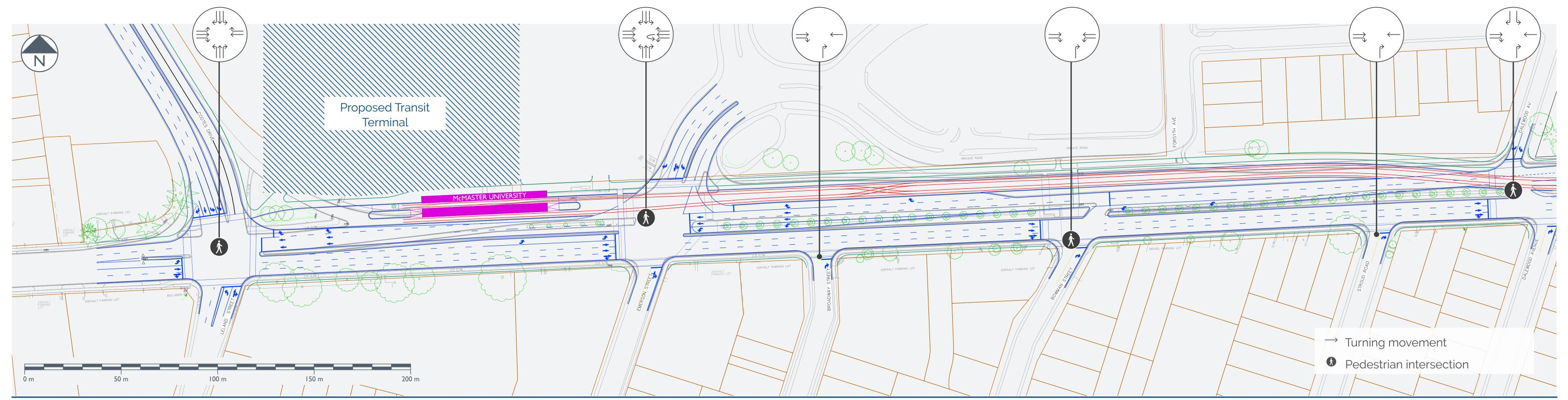
# McMaster University

Alignment Drawing #B-01A



↑ Existing conditions







# Main Street West (Gary Avenue to Paisley Avenue)



↑ Existing conditions




<sup>↑</sup> Proposed Layout with LRT



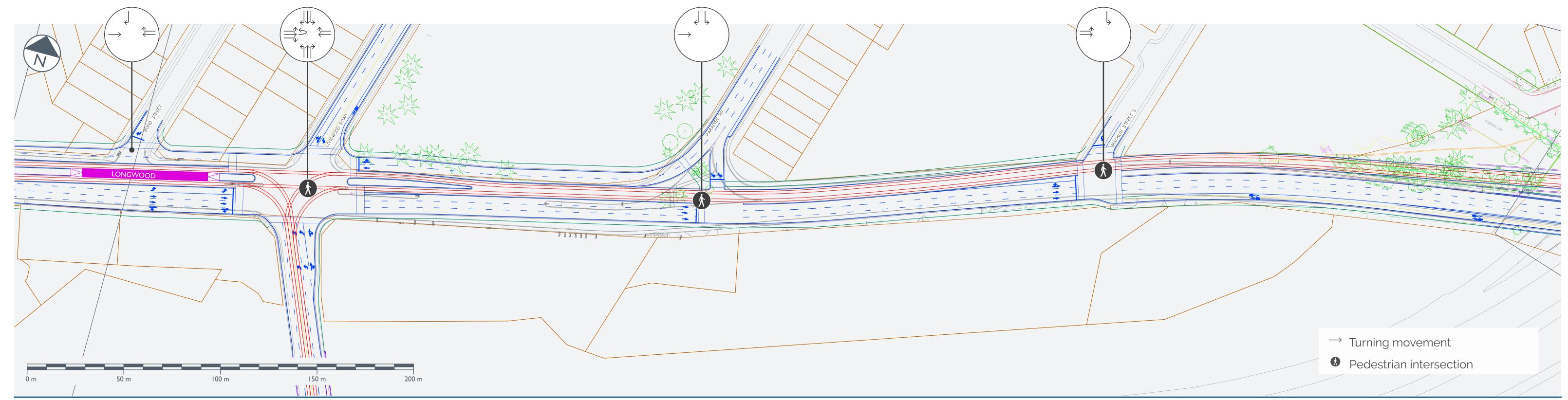


### Paradise Road (Left Turn)

Alignment Drawing #B-03B



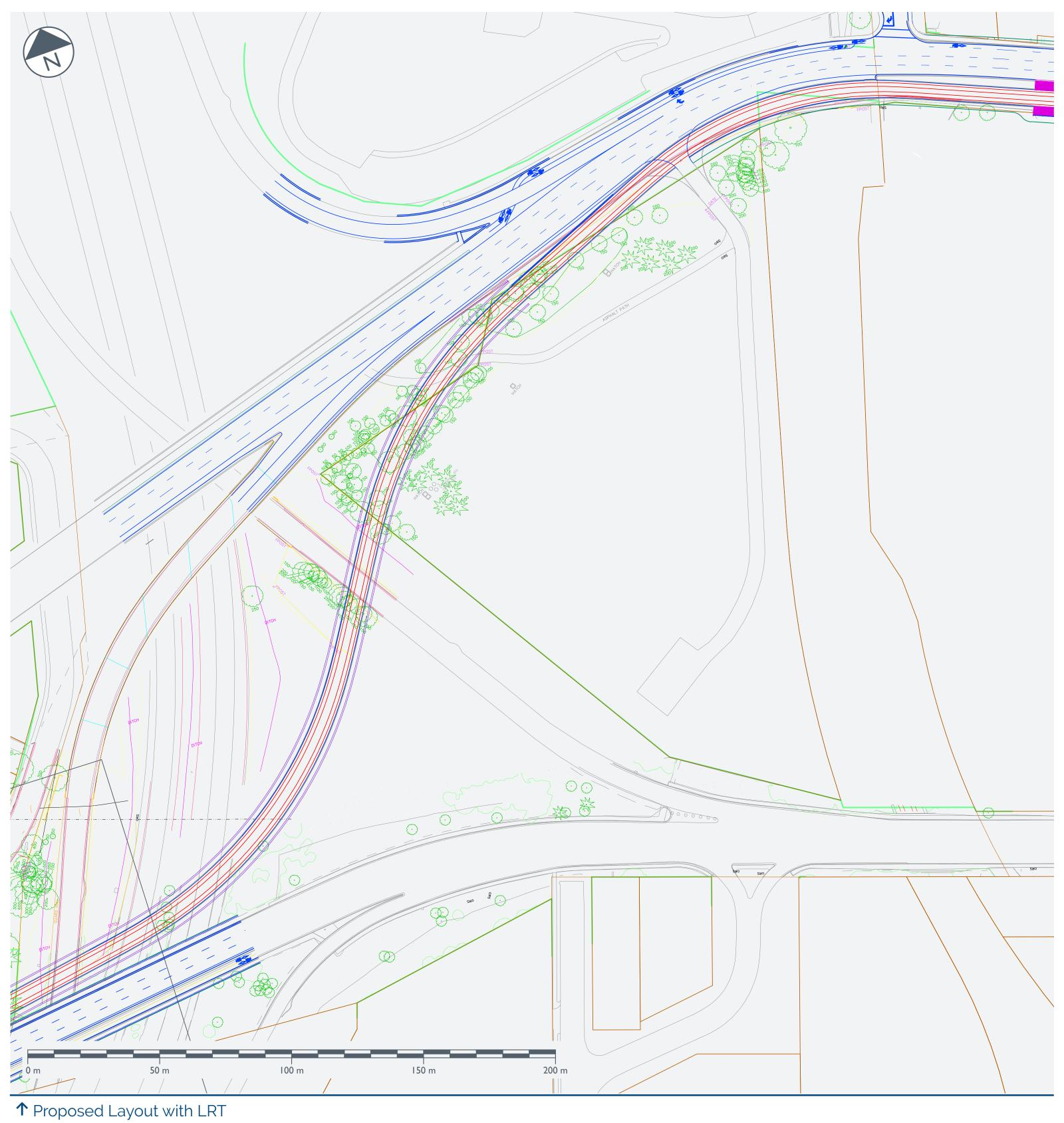
↑ Existing conditions







# 403 LRT Bridge



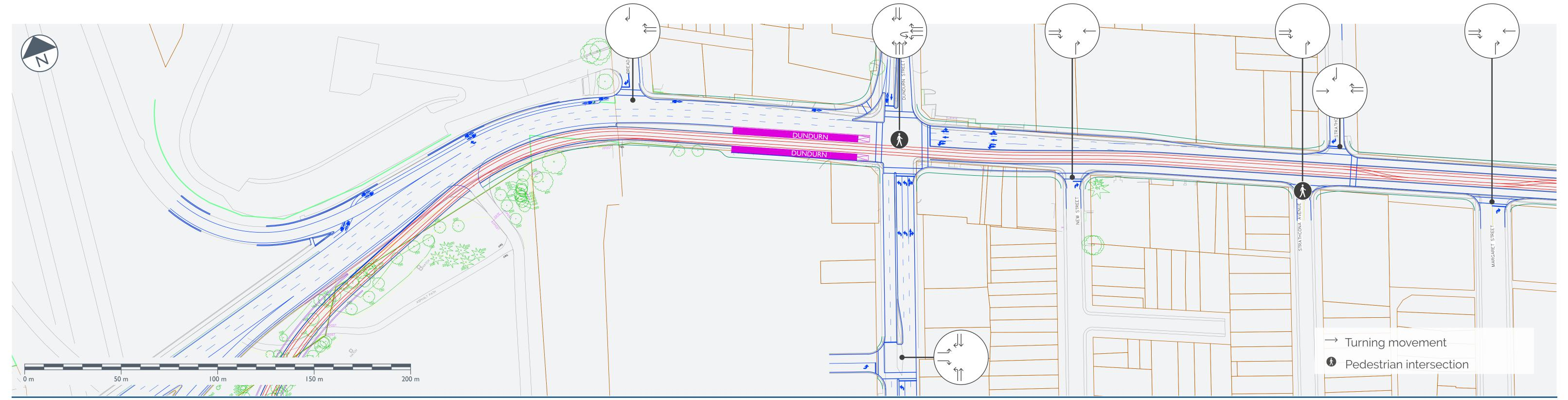




# King Street West (403 LRT Bridge to Margaret Street)



↑ Existing conditions



<sup>↑</sup> Proposed Layout with LRT



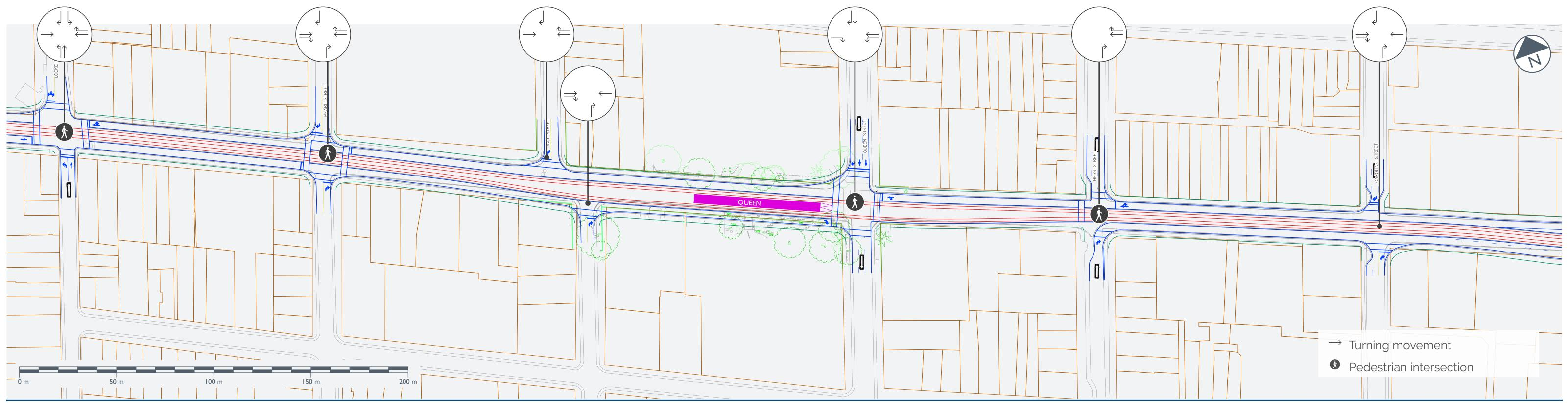


### King Street West (Locke Street North to Caroline Street)

Alignment Drawing #B-05



↑ Existing conditions



<sup>↑</sup> Proposed Layout with LRT



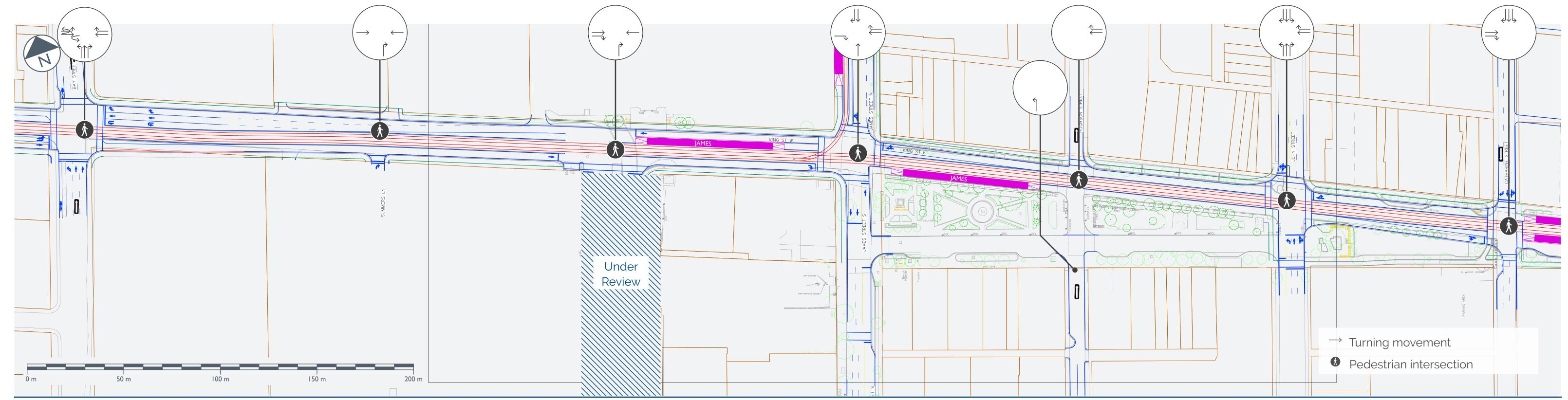


# King Street West / East (Bay Street to Catharine Street)

Alignment Drawing #B-06



↑ Existing conditions



<sup>↑</sup> Proposed Layout with LRT



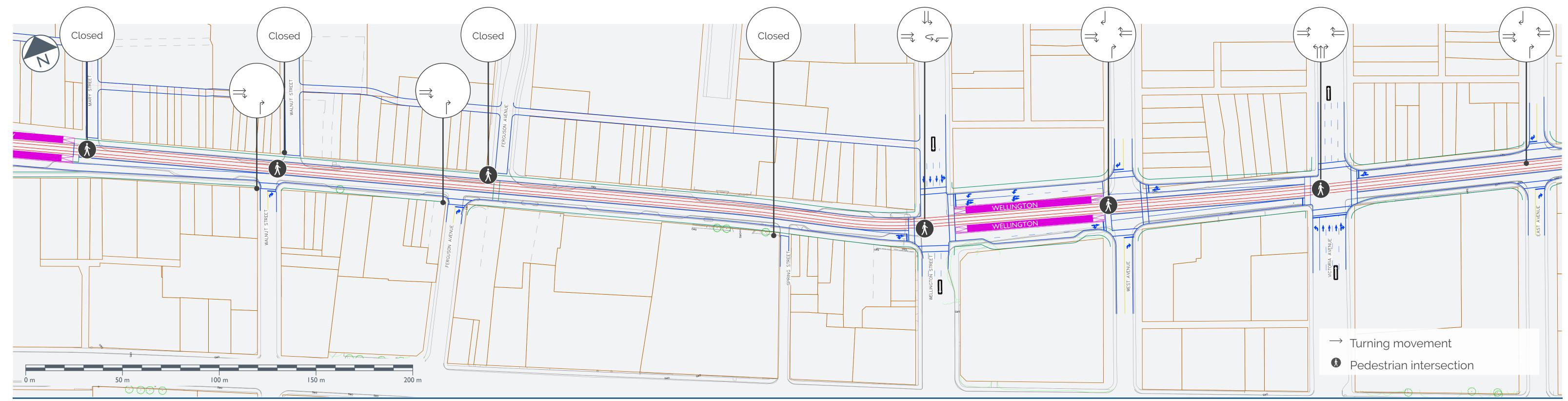


# King Street East (Mary Street to East Avenue)

Alignment Drawing #B-07



↑ Existing conditions






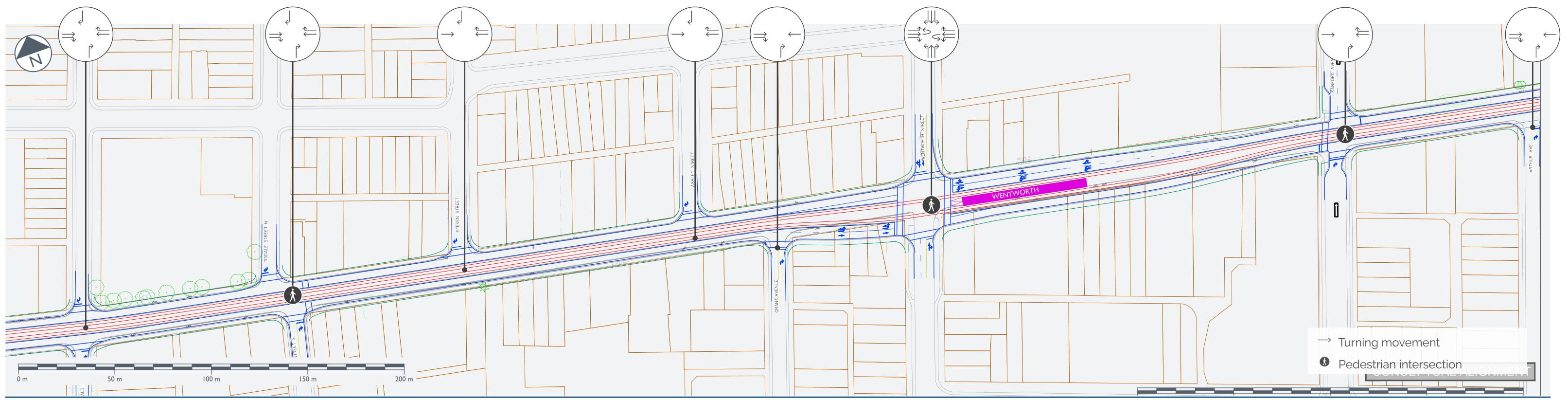


### King Street East (Emerald Street to Arthur Avenue)

Alignment Drawing #B-08



↑ Existing conditions







### King Street East (Arthur Avenue to Barnesdale Avenue)



↑ Existing conditions



<sup>↑</sup> Proposed Layout with LRT





# King Street East (Carrick Avenue to Hilda Avenue)

Alignment Drawing #B-10




↑ Existing conditions



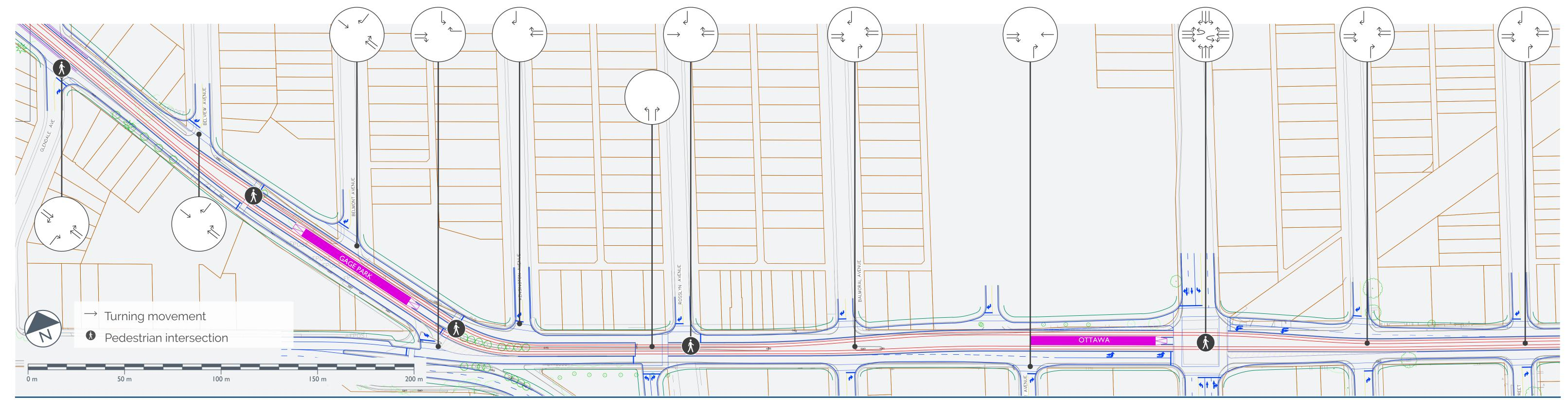




#### King Street East / Main Street East (Glendale Avenue to Edgemont Street)



↑ Existing conditions



<sup>↑</sup> Proposed Layout with LRT





#### Main Street East (Park Row to Garside Avenue)



↑ Existing conditions




<sup>↑</sup> Proposed Layout with LRT

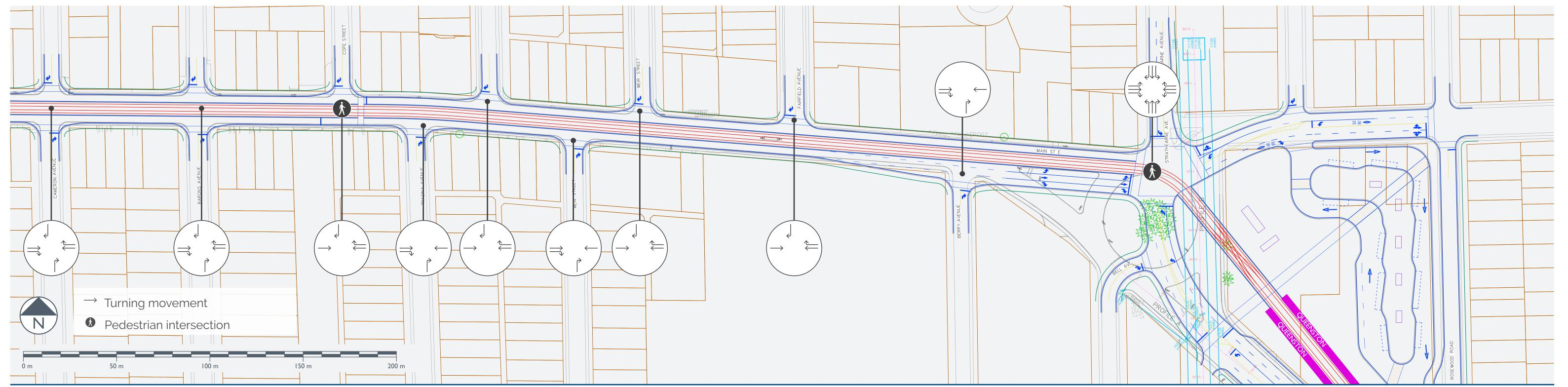




#### Main Street East (Cameron Avenue to Queenston Terminal)



↑ Existing conditions

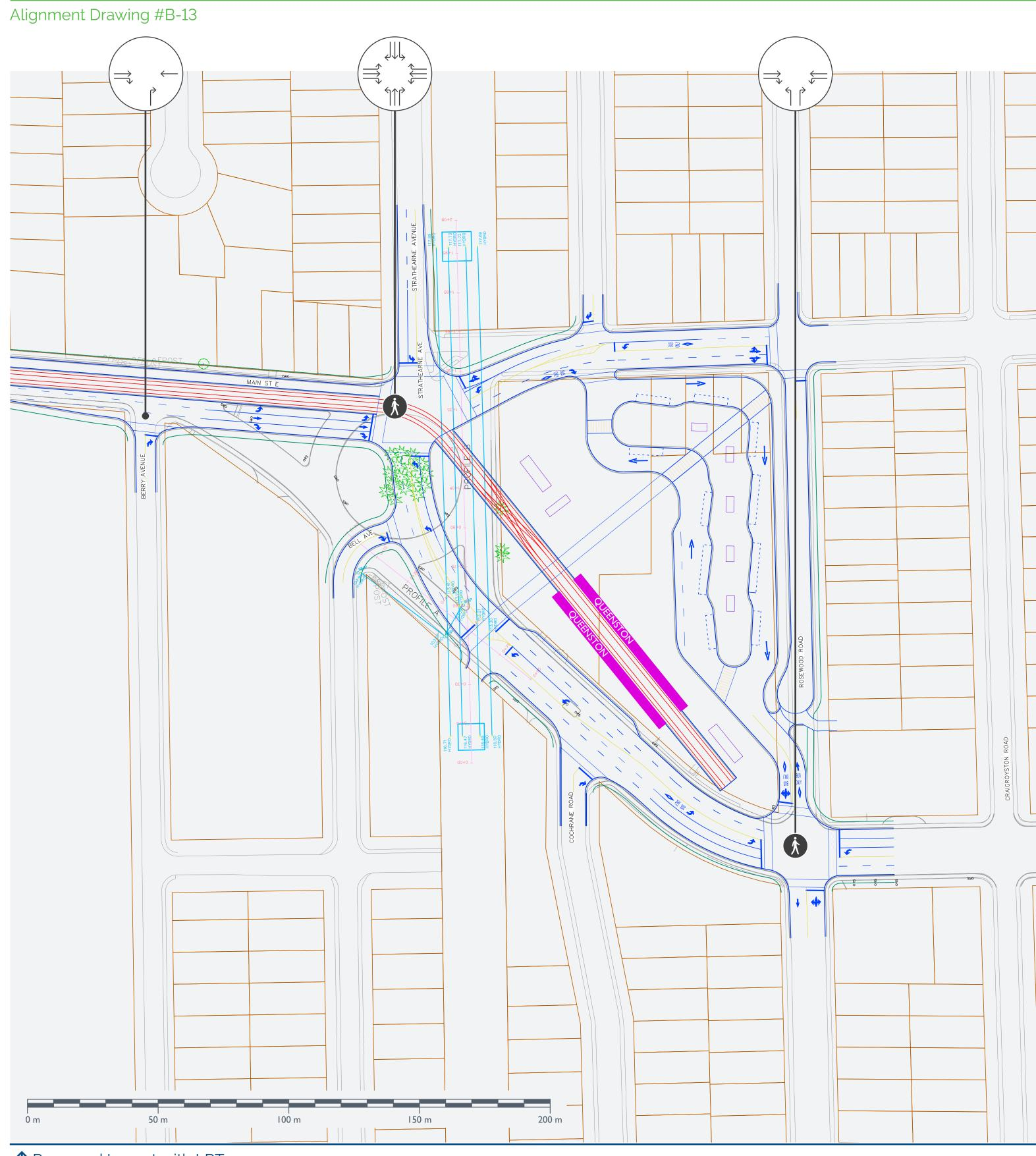


<sup>↑</sup> Proposed Layout with LRT






#### **Queenston Terminal**







↑ Existing conditions

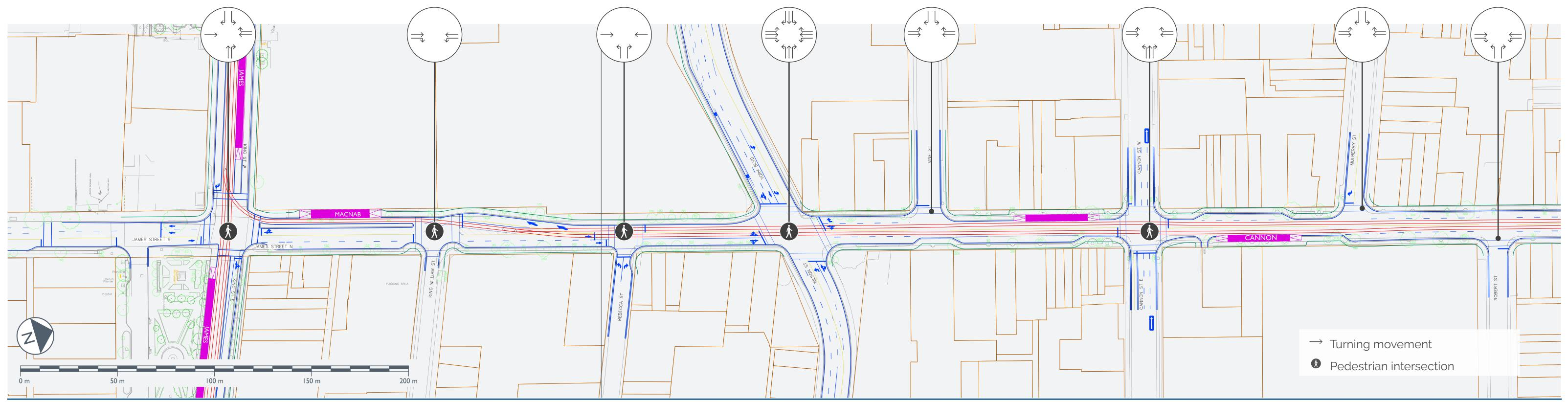




### James Street North (King Street to Robert Street)



↑ Existing conditions



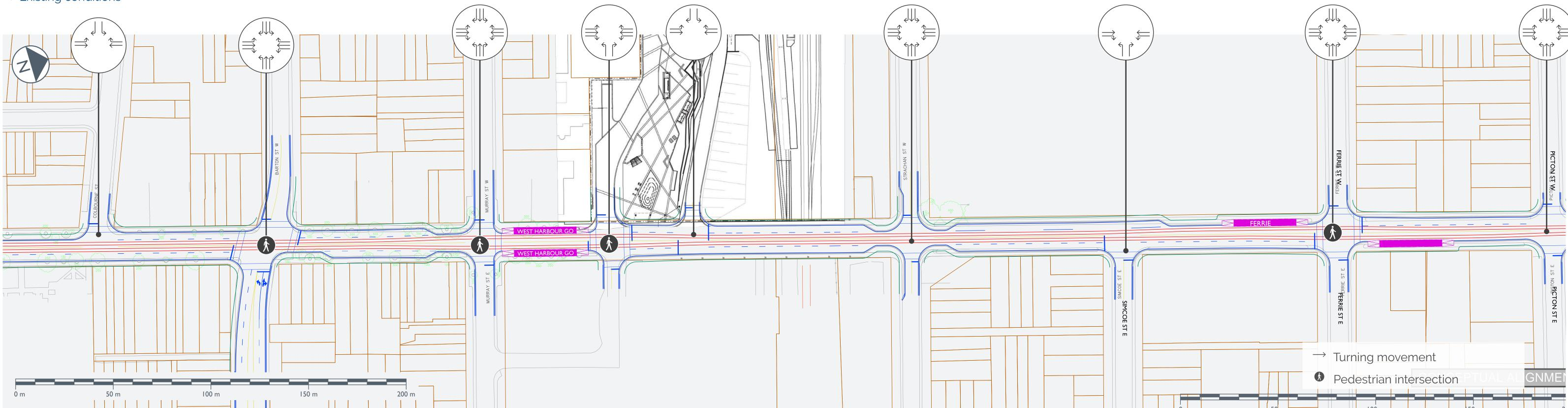
<sup>↑</sup> Proposed Layout with LRT





#### James Street North (Colbourne Street to Picton Street)





<sup>↑</sup> Proposed Layout with LRT

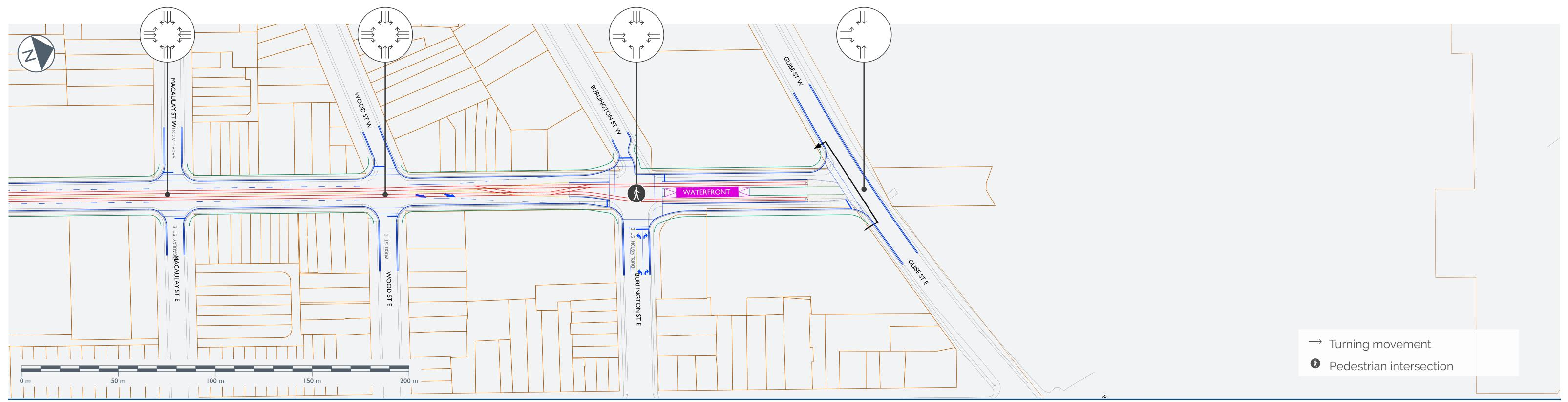




### James Street North (Macaulay Street to Guise Street)



↑ Existing conditions



<sup>↑</sup> Proposed Layout with LRT



