PIER 8

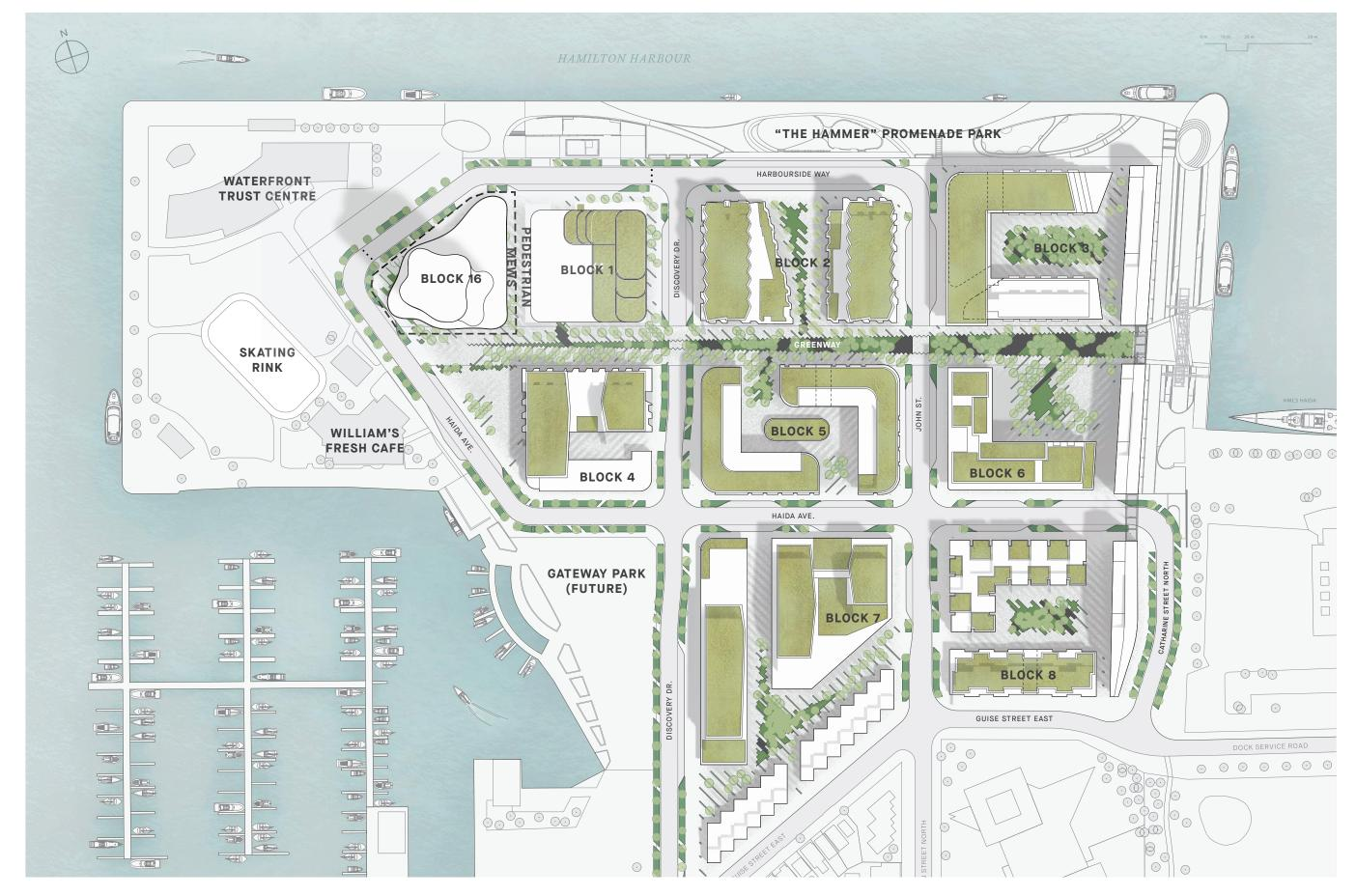
BLOCK 16 OPA/ZBA UPDATE

ARCHITECTURAL REPORT

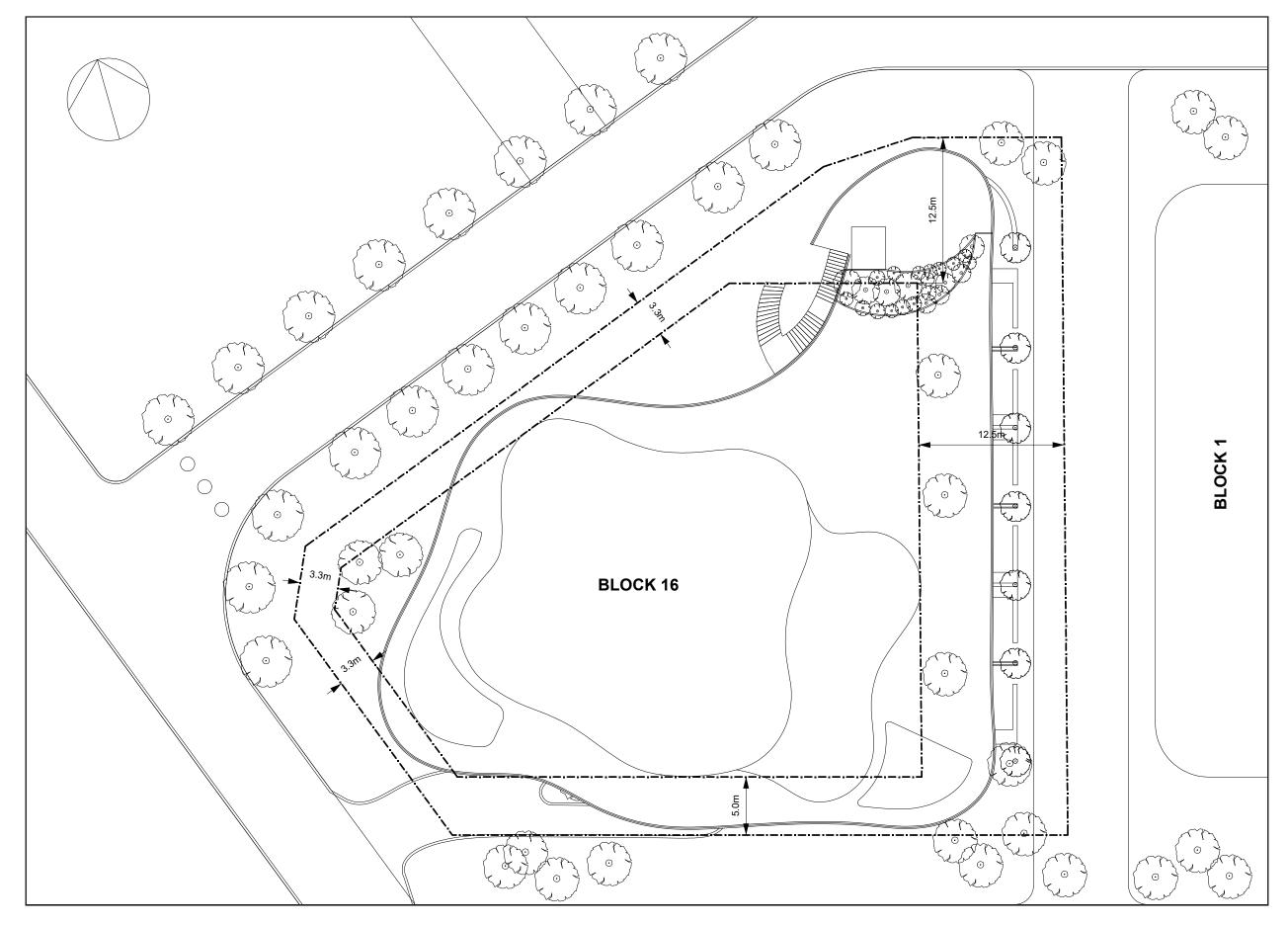
CONTENTS

- 1. ARCHITECTURAL DRAWINGS
 - 2. PERSPECTIVE VIEWS
 - 3. SHADOW STUDIES

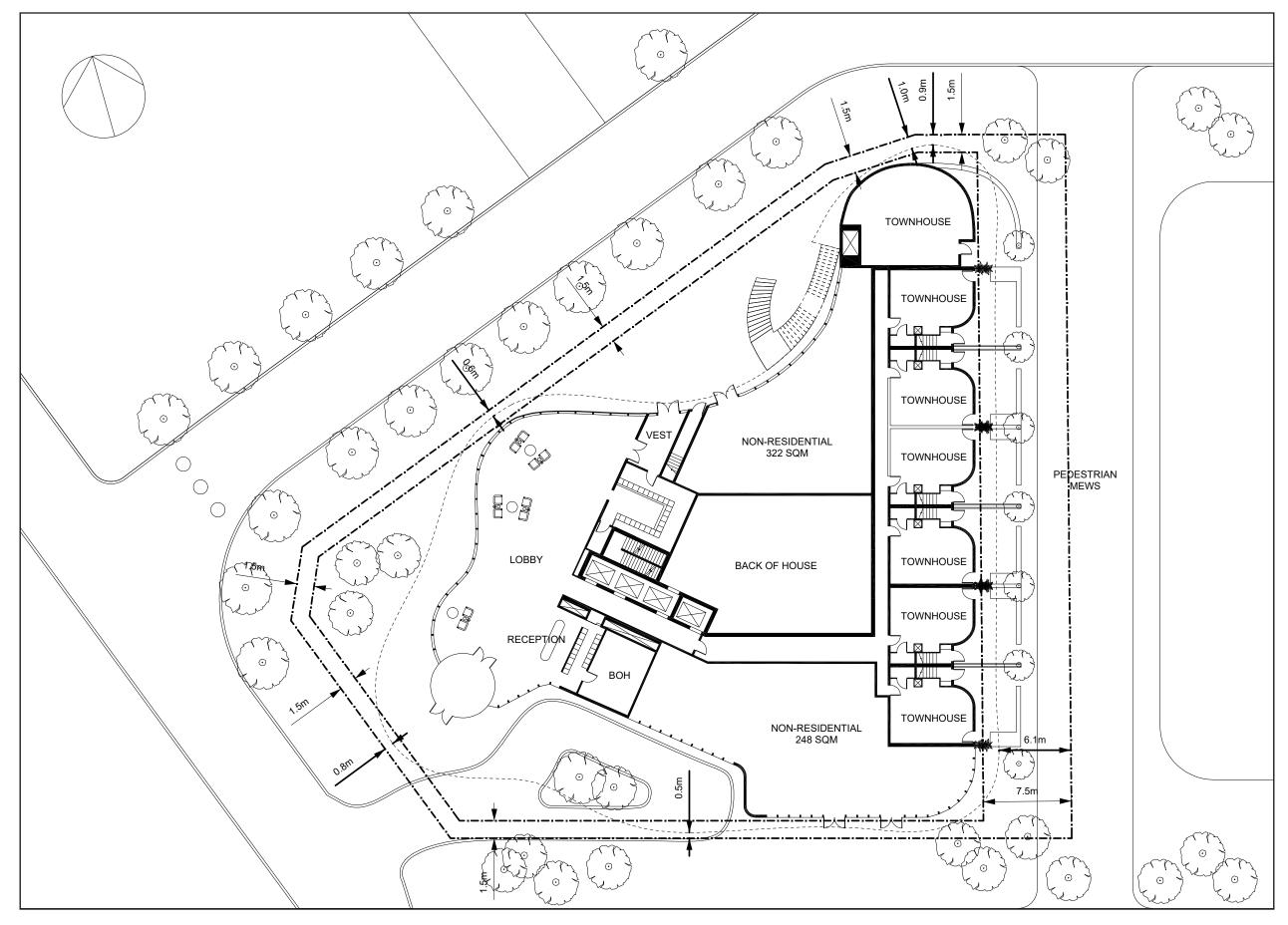
1. ARCHITECTURAL DRAWINGS



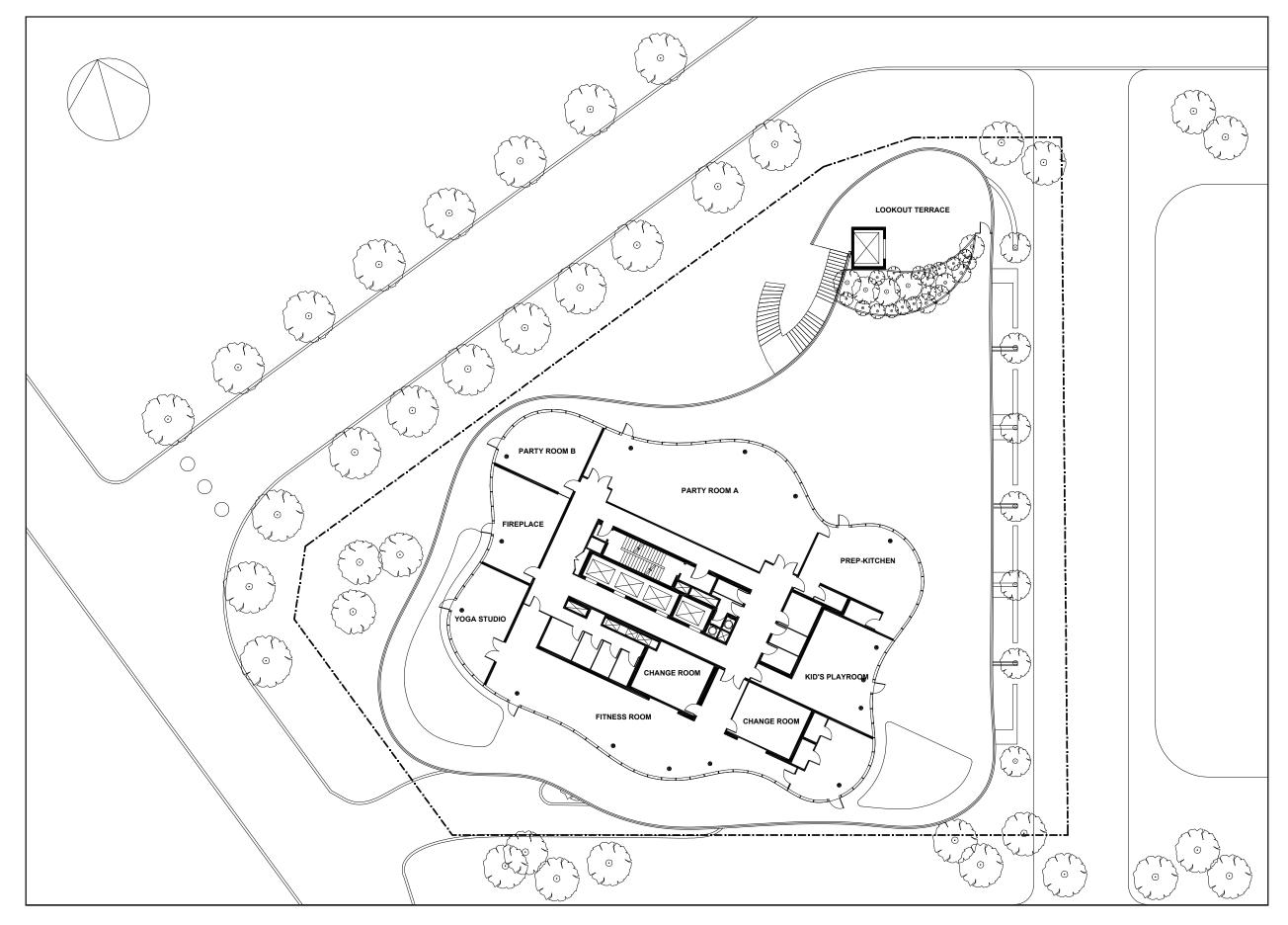
PIER 8 - SITE PLAN




BLOCK 16 - ROOF PLAN



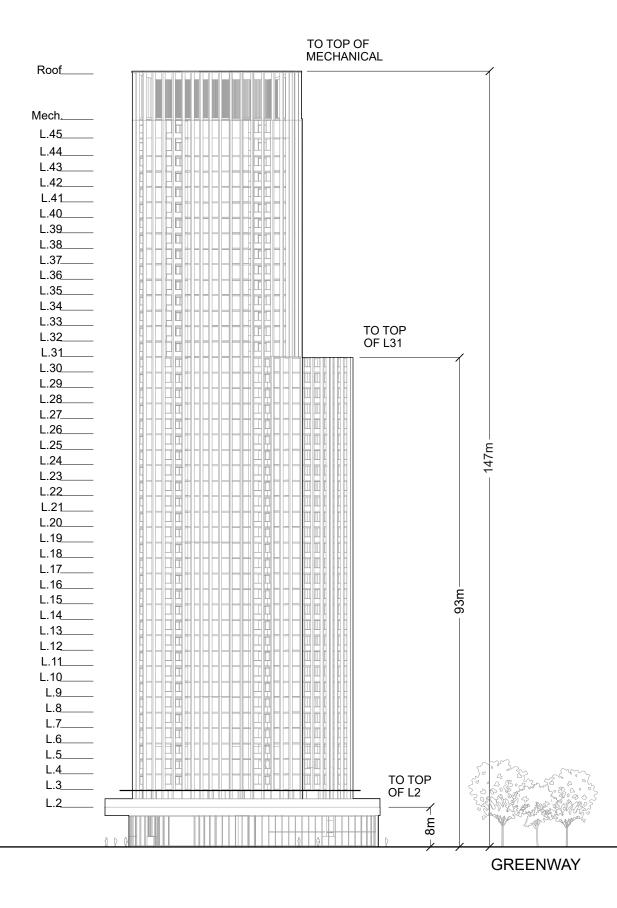
BLOCK 16 - GROUND FLOOR



BLOCK 16 - PODIUM FLOOR



GREENWAY



2. PERSPECTIVE VIEWS



1. JAMES STREET NORTH AND GUISE STREET (LOOKING NORTH)




2. JAMES STREET NORTH AND BURLINGTON STREET (LOOKING NORTH)



3. JAMES STREET NORTH NEAR LIUNA STATION




4. VIEW TO THE SITE FROM THE MCQUESTEN BRIDGE




5. VIEW FROM SKYWAY BRIDGE

PIER 8 SEPTEMBER 26, 2023



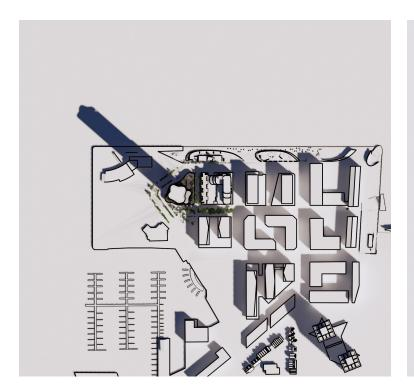
6. VIEW FROM SAM LAWRENCE PARK (LOOKING NORTHWEST)



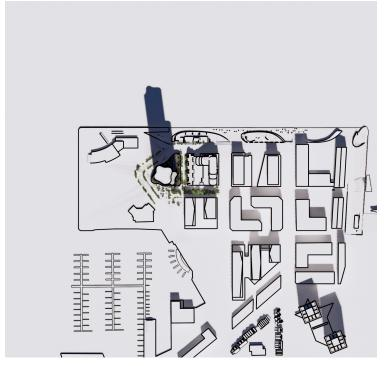


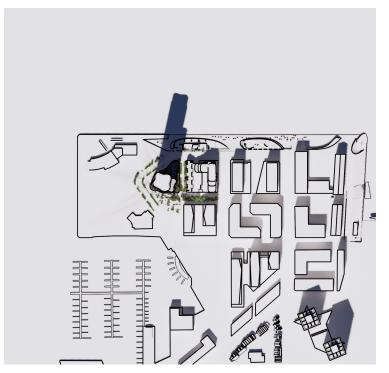
8. VIEW FROM JAMES STREET AND KING STREET (LOOKING NORTH)

3. SHADOW STUDIES







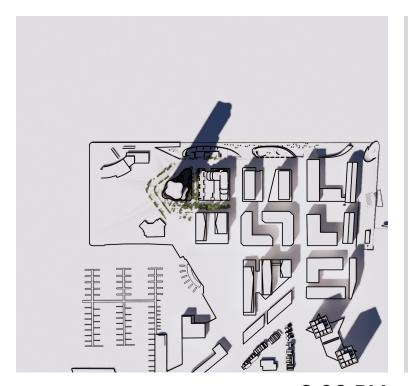


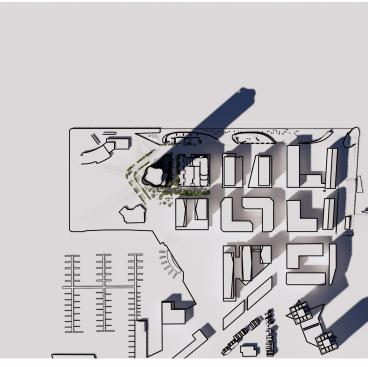
1:00 PM

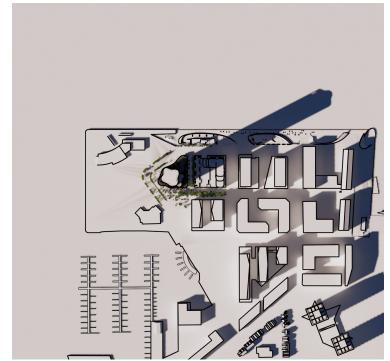
10:00 AM

11:00 AM

12:00 PM





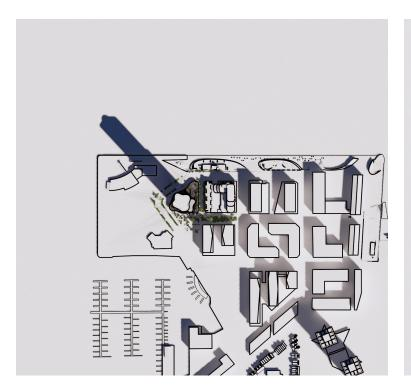


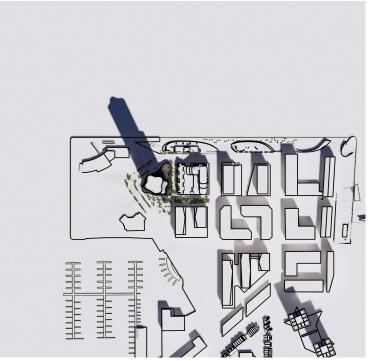
2:00 PM

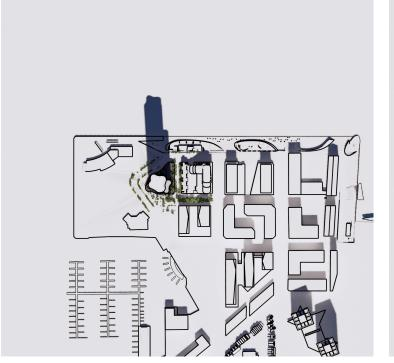
3:00 PM

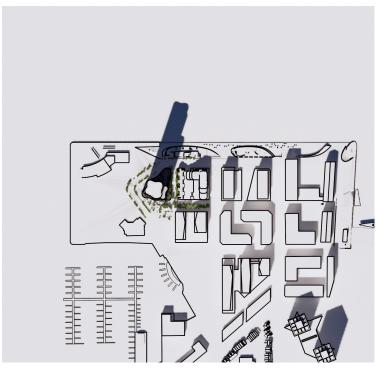
4:00 PM

SHADOW STUDY - MARCH 21ST







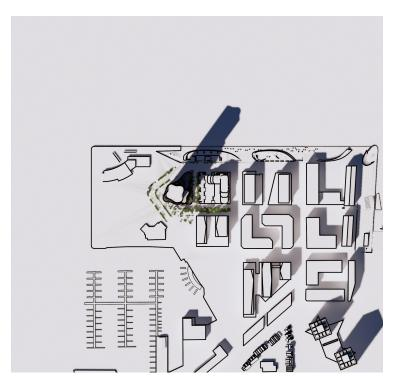


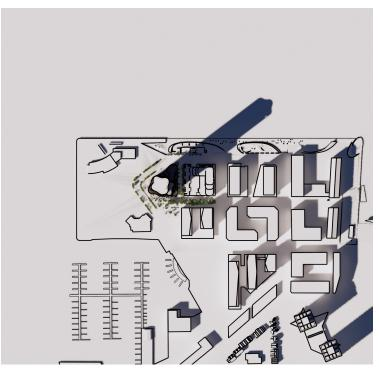
1:00 PM

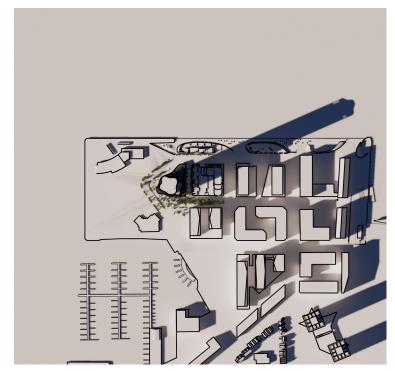
10:00 AM

11:00 AM

12:00 PM







2:00 PM

3:00 PM

4:00 PM

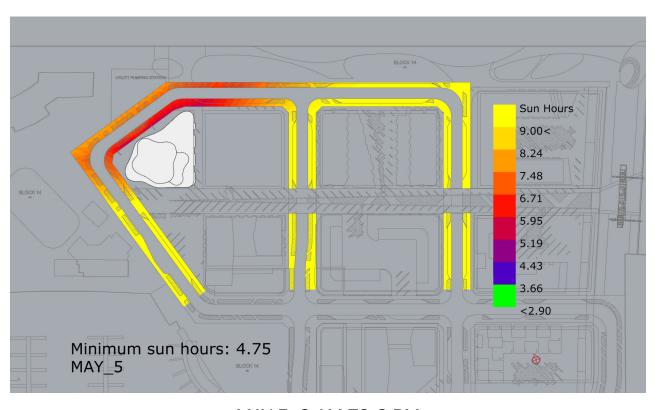
* Green indicates fewer than 3 sun hours



MARCH 21, 9 AM TO 6 PM



JUNE 21, 9 AM TO 6 PM



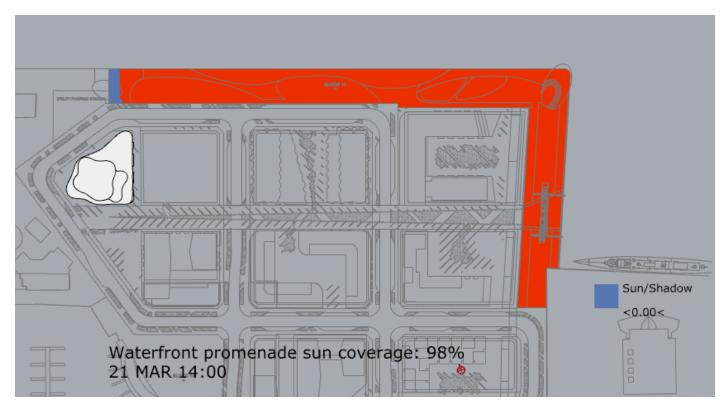
MAY 5, 9 AM TO 6 PM



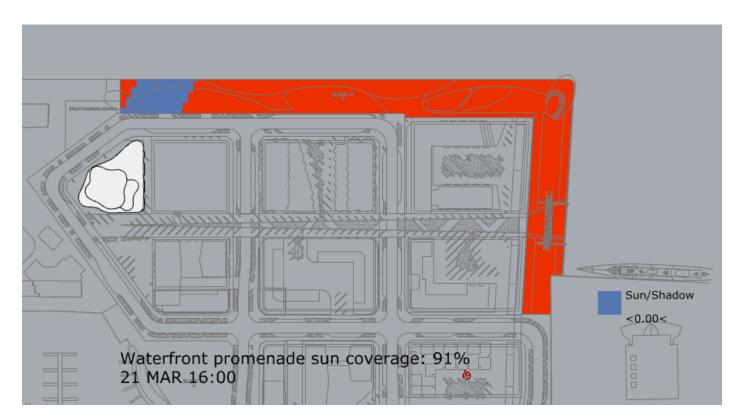
AUGUST 7, 9 AM TO 6 PM

SUN COVERAGE ON SIDEWALKS

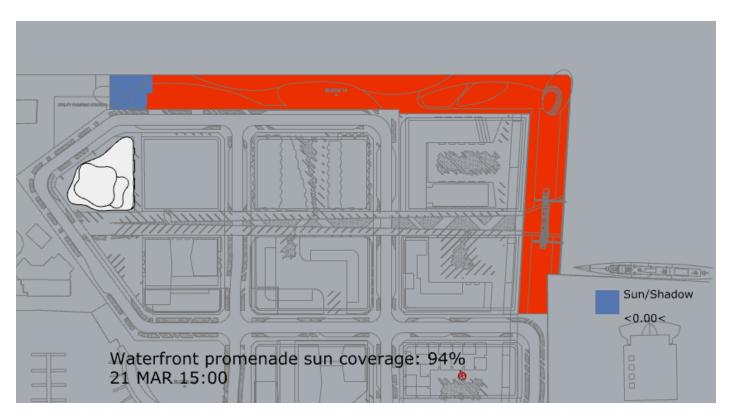
PIER 8 SEPTEMBER 26, 2023



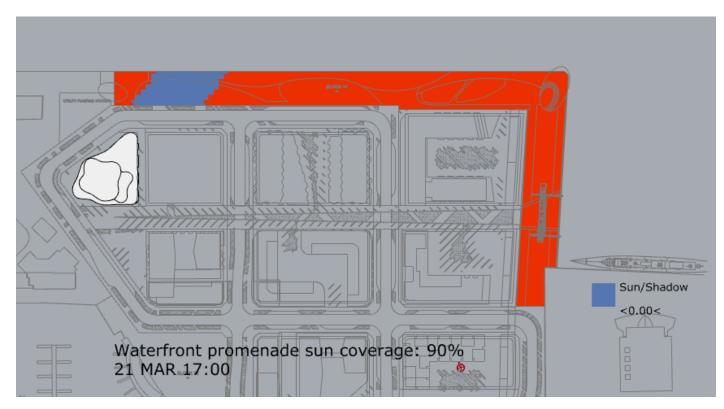
MARCH 21, 2 PM



MARCH 21, 4 PM

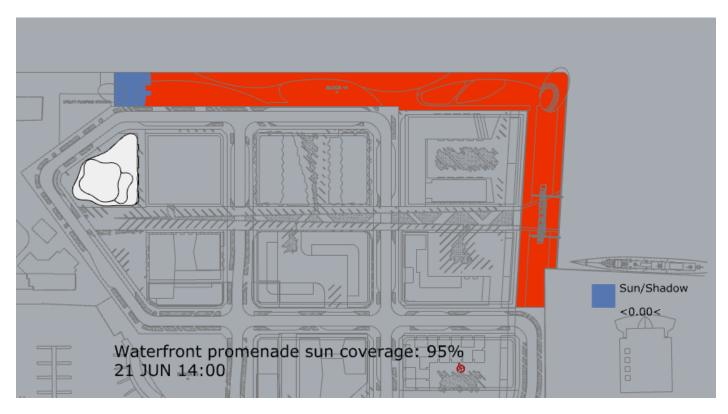


MARCH 21, 3 PM

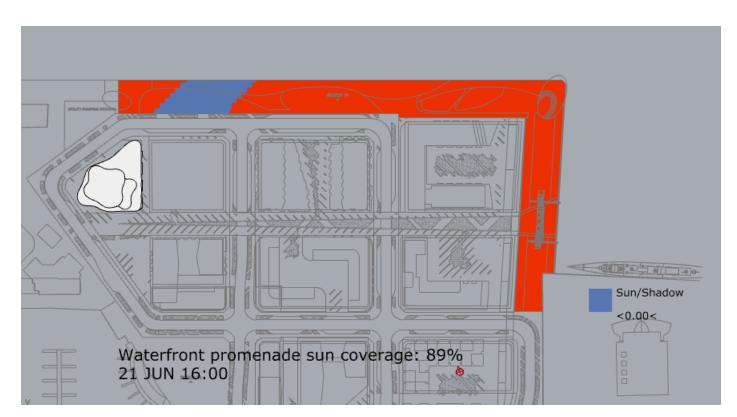


MARCH 21, 5 PM

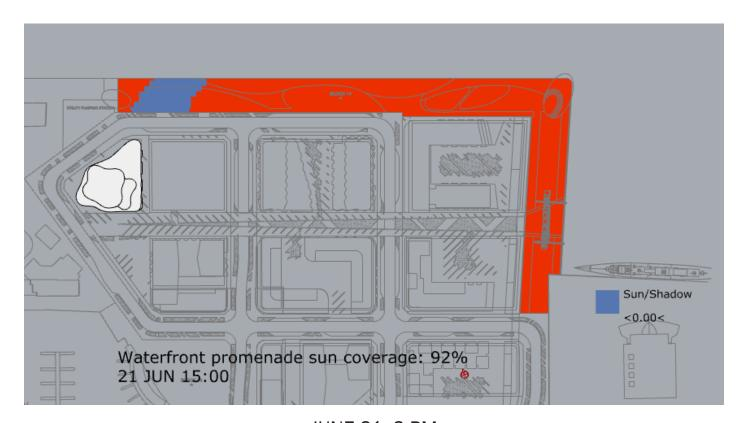
SUN COVERAGE ON WATERFRONT PROMENADE - MARCH



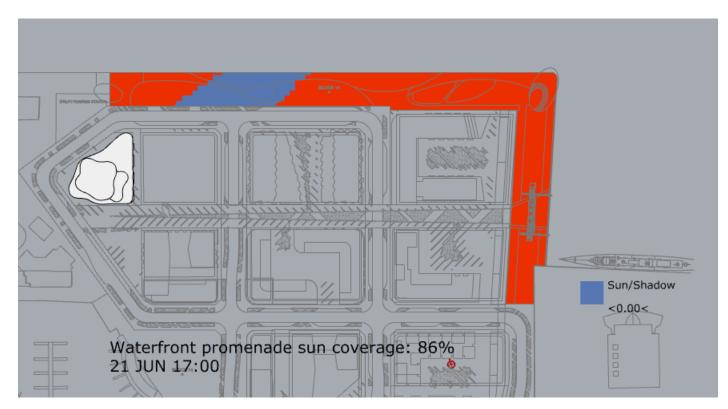
JUNE 21, 2 PM



JUNE 21, 4 PM

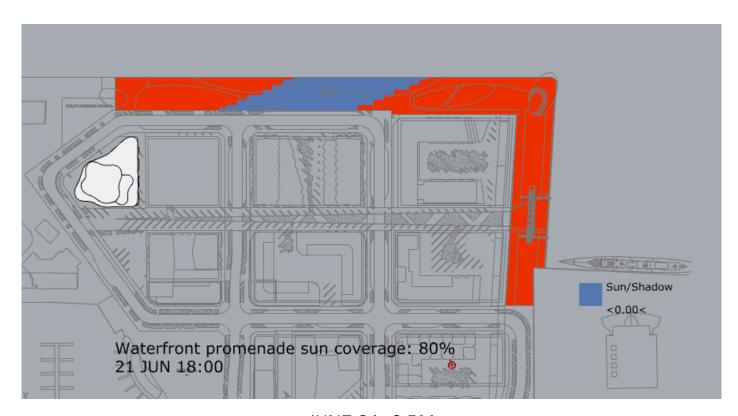


JUNE 21, 3 PM

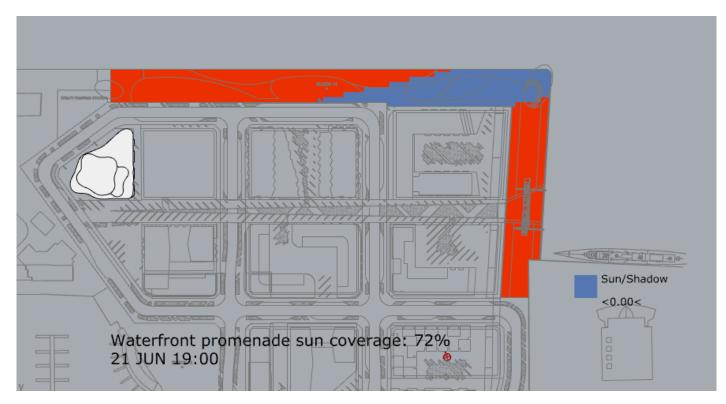


JUNE 21, 5 PM

SUN COVERAGE ON WATERFRONT PROMENADE - JUNE







JUNE 21, 7 PM