








INFORMAL TEACHING AREA LANDSCAPE UPGRADES OVERALL LAYOUT



- PROPOSED INFORMAL TEACHING AREA
- PROPOSED 2.50m WIDE ASPHALT WALKWAY







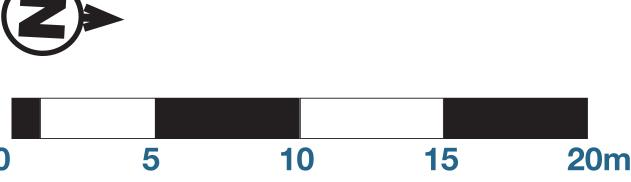




INFORMAL TEACHING AREA LANDSCAPE UPGRADES CONCEPT OPTION #1



- 1 PROPOSED CONCRETE PAVING
- PROPOSED STABILIZED
 GRANULAR SURFACE /
 OPTIONAL: WOOD FIBRE
- 3 PROPOSED TWO-TIER ROCKERY SEATING INTEGRATED INTO TURF BERM
- 4 PROPOSED SINGLE-TIER ROCKERY SEATING
- **5** PROPOSED 2.50M WIDE ASPHALT WALKWAY
- 6 PROPOSED TREE PLANTING
- 7 PROPOSED LIGHT STANDARD










INFORMAL TEACHING AREA LANDSCAPE UPGRADES CONCEPT OPTION #2



- 1 PROPOSED CONCRETE PAVING
- PROPOSED STABILIZED
 GRANULAR SURFACE
 OPTIONAL: WOOD FIBRE
- ③ PROPOSED TWO-TIER ROCKERY SEATING INTEGRATED INTO TURF BERM
- 4 PROPOSED SINGLE-TIER ROCKERY SEATING
- ⑤ PROPOSED SINGLE ROCK
 / EMBEDDED LOG SEATS
- 6 PROPOSED 2.50M WIDE ASPHALT WALKWAY
- 7 PROPOSED TREE PLANTING
- PROPOSED LIGHT STANDARD





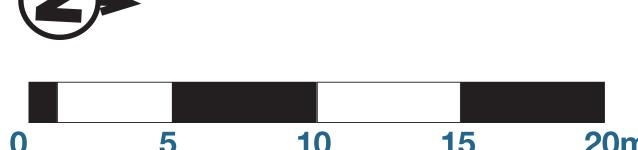




INFORMAL TEACHING AREA LANDSCAPE UPGRADES CONCEPT OPTION #3



- 1 PROPOSED CONCRETE PAVING
- PROPOSED STABILIZED
 GRANULAR SURFACE
 OPTIONAL: WOOD FIBRE
- ③ PROPOSED TWO-TIER ROCKERY SEATING INTEGRATED INTO TURF BERM
- 4 PROPOSED HORIZONTAL LOG SEATING
- ⑤ PROPOSED SINGLE ROCK
 / EMBEDDED LOG SEATS
- 6 PROPOSED SINGLE TIER ROCKERY SEATING
- 7 PROPOSED 2.5M WIDE ASPHALT WALKWAY
- 8 PROPOSED TREE PLANTING
- PROPOSED LIGHT STANDARD









INFORMAL TEACHING AREA LANDSCAPE UPGRADES PRECEDENT IMAGERY



LOG STUMP SEATING LAYOUT 1



TIERED ARMOUR STONE LAYOUT 2



HORIZONTAL LOG SEATING LAYOUT 2



HORIZONTAL LOG SEATING LAYOUT 1



LOG STUMP SEATING LAYOUT 2



MILLED LOG BENCH



TIERED ARMOUR STONE LAYOUT 1



TIERED ARMOUR STONE LAYOUT 2



CURVED LUMBER BENCH








WEST TRAIL SEGMENT CONCEPT



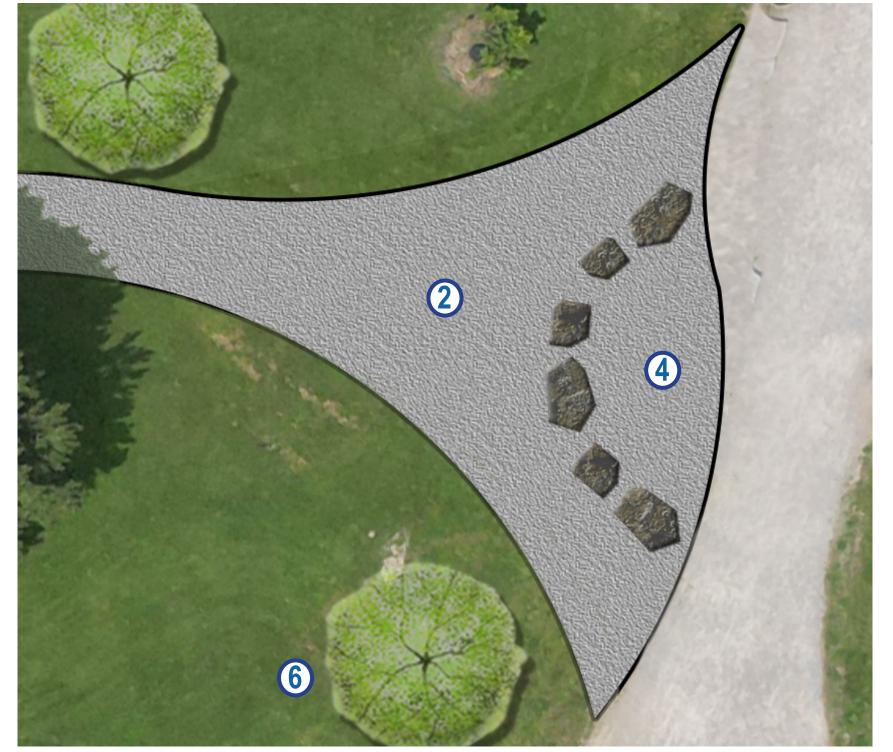
LAYOUT PLAN











NORTH TRAIL CONNECTION

PROPOSED UPGRADES

- PROPOSED CONCRETE **APRONS**
- PROPOSED STABILIZED **GRANULAR TRAIL SURFACE - OPTIONAL ASPHALT PAVING ALONG SLOPES**
- PROPOSED BENCH **SEATING**
- **EXISTING / PROPOSED ROCKERY RE-ALIGNED**
- **FUTURE TREE PLANTING**

A SOUTH CORNER SEATING NODE

ALEXANDER BUDREVICS





WASHROOM BUILDING LANDSCAPE UPGRADES CONCEPT



- 1 PROPOSED AODA
 COMPLIANT RAMP AND
 STAIR ACCESS
- PROPOSED CONCRETE PLAZA
- ③ PROPOSED LOW MAINTENANCE ACCENT PLANTING
- 4 PROPOSED SECONDARY TRAIL ACCESS
- 5 PROPOSED STREET ACCESS
- 6 PROPOSED SEATING
- 7 PROPOSED LIGHT STANDARD
- PROPOSED TREE PLANTING

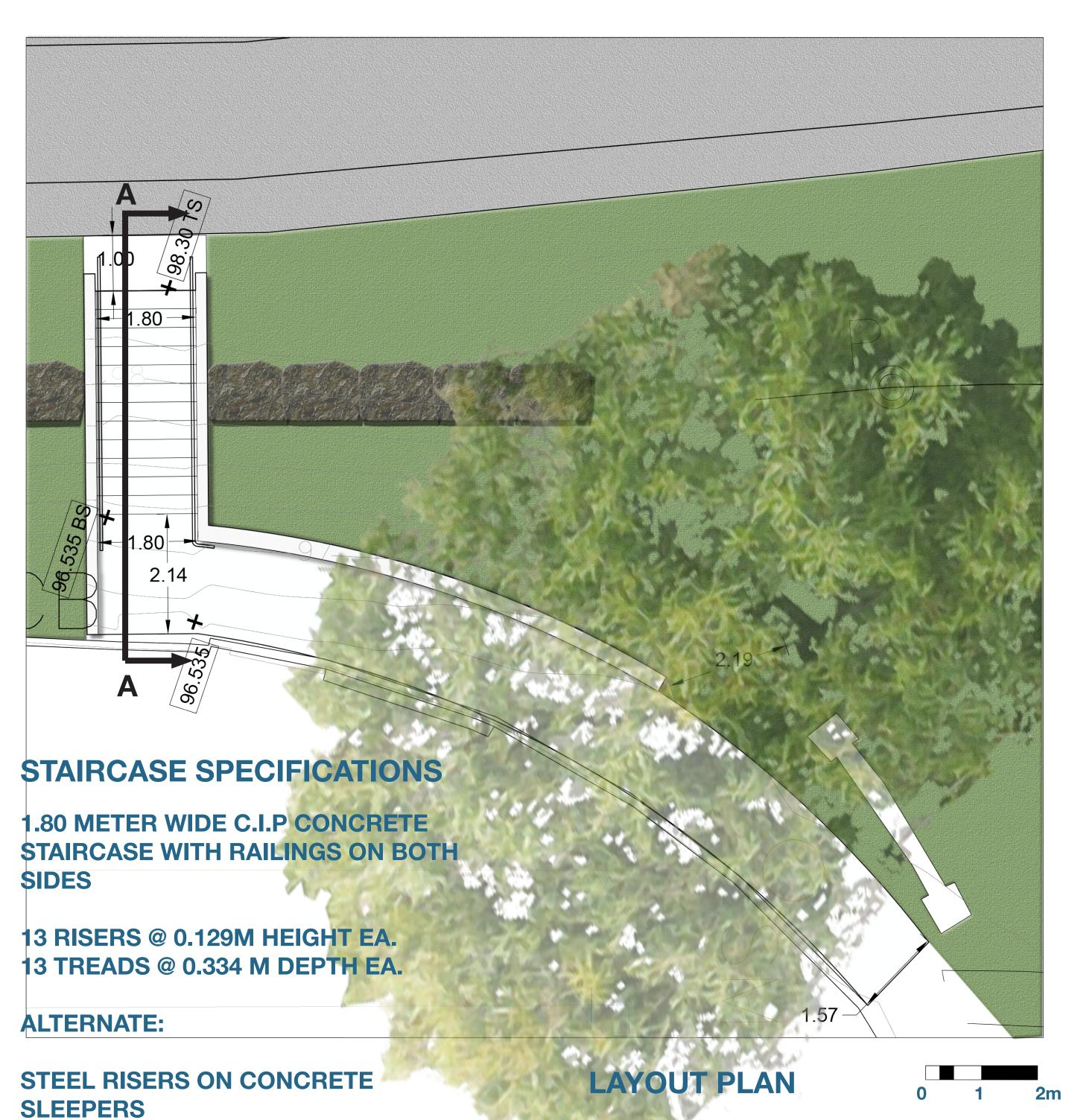


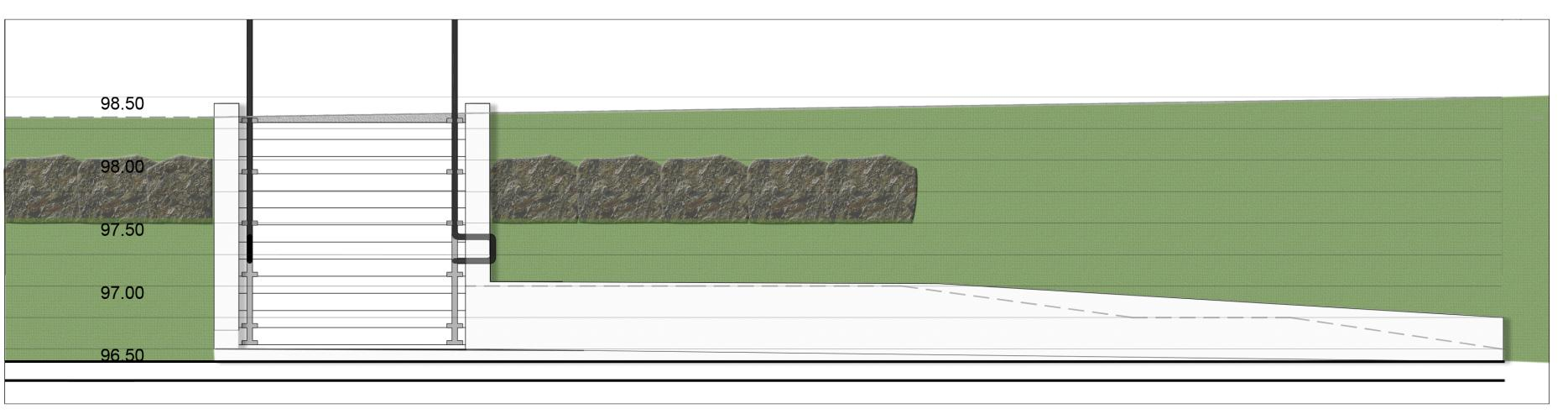
CHURCHILL PARK PHASE 3 NORTH STAIRCASE DRAFT CONCEPT











ELEVATION

